PUBLIC NOTICE

9 May 2022

United States Army Corps of Engineers New Orleans District Regulatory Division (RGE) 7400 Leake Avenue New Orleans, Louisiana 70118 Permit Application Number: MVN-2021-00270-2-EG Project Manager: Angelle Greer (504) 862-2279 angelle.v.greer@usace.army.mil

Interested parties are hereby notified that a permit application has been received by the New Orleans District of the U.S. Army Corps of Engineers pursuant to: [X] Section 10 of the Rivers and Harbors Act of March 3, 1899 (30 Stat. 1151; 33 USC 403); and/or [X] Section 404 of the Clean Water Act (86 Stat. 816; 33 USC 1344).

GEOTECHNICAL EXPLORATION ACTIVITIES IN ST. BERNARD PARISH

NAME OF APPLICANT: Board of Commissioners of the Port of New Orleans, c/o Evans-Graves Engineers, Inc., Attention: Lee Walker, 909 Poydras Street, Suite 3050, New Orleans, Louisiana 70112, or walker@evans-graves.com.

LOCATION OF WORK: At approximately Latitude: 29.885908, Longitude: -89.897235, on the Mississippi River, left-descending bank, 83 miles AHP, on East St. Bernard Highway and East Judge Perez Drive, in Violet, Louisiana, in St. Bernard Parish, as shown on the enclosed drawings. Hydrologic Unit Code: 08090203 (Lower Mississippi- Eastern Louisiana Coastal)

<u>CHARACTER OF WORK</u>: Clear for access and spoil/vegetation stockpile areas for geotechnical field exploration activities to include a total of twenty-seven (27) soil borings, sixty (60) Cone Penetration Tests (CPTs), and approximately twelve-thousand (12,000) linear feet of Electrical Resistivity Testing (ERT). The applicant proposes to compensate for unavoidable project-related impacts to approximately 10.44-acres of jurisdictional wetlands through the purchase of wetland credits from a Corps' approved mitigation bank within the appropriate watershed.

The comment period for the Department of the Army Permit will close <u>30 days</u> from the date of this public notice. Written comments, including suggestions for modifications or objections to the proposed work, stating reasons thereof, are being solicited from anyone having interest in this permit and must be mailed so as to be received before or by the last day of the comment period. Letters concerning the Corps of Engineers permit application must reference the applicant's name and the

Permit Application Number, and be mailed to the Corps of Engineers at the address above, <u>ATTENTION: REGULATORY DIVISION (RGE, Angelle Greer)</u>, or may be preferably emailed to angelle.v.greer@usace.army.mil.

Corps of Engineers Permit Criteria

The decision whether to issue a Section 10/404 permit will be based on an evaluation of the probable impacts, including cumulative impacts of the proposed activity on the public interest. That decision will reflect the national concern for both protection and utilization of important resources. The benefit which reasonably may be expected to accrue from the proposal must be balanced against its reasonably foreseeable detriments. All factors which may be relevant to the proposal will be considered including the cumulative effects thereof; among those are conservation, economics, aesthetics, general environmental concerns, wetlands, historic properties, fish and wildlife values, flood hazards, floodplain values, land use, navigation, shoreline erosion and accretion, recreation, water supply and conservation, water quality, energy needs, safety, food and fiber production, mineral needs, considerations of property ownership and, in general, the needs and welfare of the people.

This request will also be reviewed pursuant to Section 408 and USACE Engineering Circular (EC) 1165-2-220, which provides policy and procedural guidance for processing requests to alter USACE civil works projects. The decision whether to grant permission for the requested alteration will be based on several factors. The benefits that reasonably may be expected to accrue from the proposal will be balanced against its reasonably foreseeable detriments. Review of the requests for modification will be reviewed by a USACE technical review team considering the following factors:

 Potential to Impair the Usefulness of the Project. Proposed alterations will be reviewed to determine whether the alteration would limit the ability of the USACE project to function as authorized, or would compromise or change any authorized project conditions, purposes or outputs. If USACE determines that the usefulness of the authorized project would be impaired, the request will be denied.

2) Potential to be Injurious to the Public Interest. Proposed alterations will be reviewed to determine the probable impacts, including cumulative impacts, on the public interest. Factors that may be relevant to the public interest depend upon the type of USACE project being altered and may include, but are not limited to, such things as conservation, economic development, historic properties, cultural resources, environmental impacts, water supply, water quality, flood hazards, floodplains, residual risk, induced damages, navigation, shore erosion or accretion, and recreation. This evaluation will consider information received from the interested parties, including tribes, agencies, and the public. The decision whether to approve an alteration will be determined by the consideration of whether benefits are commensurate with risks. If the potential detriments are found to outweigh the potential benefits, then it may be determined that the proposed alteration is injurious to the public interest.

The U.S. Army Corps of Engineers is soliciting comments from the public, federal, state, and local agencies and officials, Indian Tribes, and other interested parties in order to consider and evaluate the impacts of this proposed activity. Any comments received will be considered by the U.S. Army Corps of Engineers to determine whether to make, modify, condition, or deny a permit for this proposal. To make this decision, comments are used to assess impacts on endangered species, historic properties, water quality, general environmental effects, and other public interest factors listed above. Comments are used in the preparation of an Environmental Assessment and/or an Environmental Impact Statement pursuant to the National Environmental Policy Act. Comments are also used to determine the need for a public hearing and to determine the overall public interest of the proposed activity. Further, all factors that may be relevant to the proposal will be considered, including the potential cumulative effects associated with the proposed project. The Section 408 review will consider the potential impact to the public interest. Policy and legal compliance will also be considered.

Two historic properties listed on the National Register of Historic Places, the Dr. Louis A. Ducros House and the Sebastopol Plantation House, were identified within two miles of the proposed project area. The possibility exists that the proposed work may damage or destroy presently unknown archeological, scientific, prehistorical, historical sites, or data. Issuance of this public notice solicits input from the State Archeologist and State Historic Preservation Officer regarding potential impacts to cultural resources.

The New Orleans District has determined that the project footprint is located in an area that may be known to be utilized by the West Indian Manatee, the Pallid Sturgeon, and the Eastern Black Rail. It has been determined that the activity may affect the Eastern Black Rail, and is not likely to adversely affect the West Indian Manatee or the Pallid Sturgeon based on the Information & Planning Consultation for Endangered Species in Louisiana (IPaC), dated January 27, 2020 between the U.S. Army Corps of Engineers, New Orleans and U.S. Fish and Wildlife Service, Ecological Services Office. Standard Manatee Conditions for In-Water Activities will be added to the permit, if authorized.

Our initial finding is that the proposed work is Not Likely to Adversely Affect any species listed as endangered by the U.S. Departments of Commerce, nor affect any habitat designated as critical to the survival and recovery of such species.

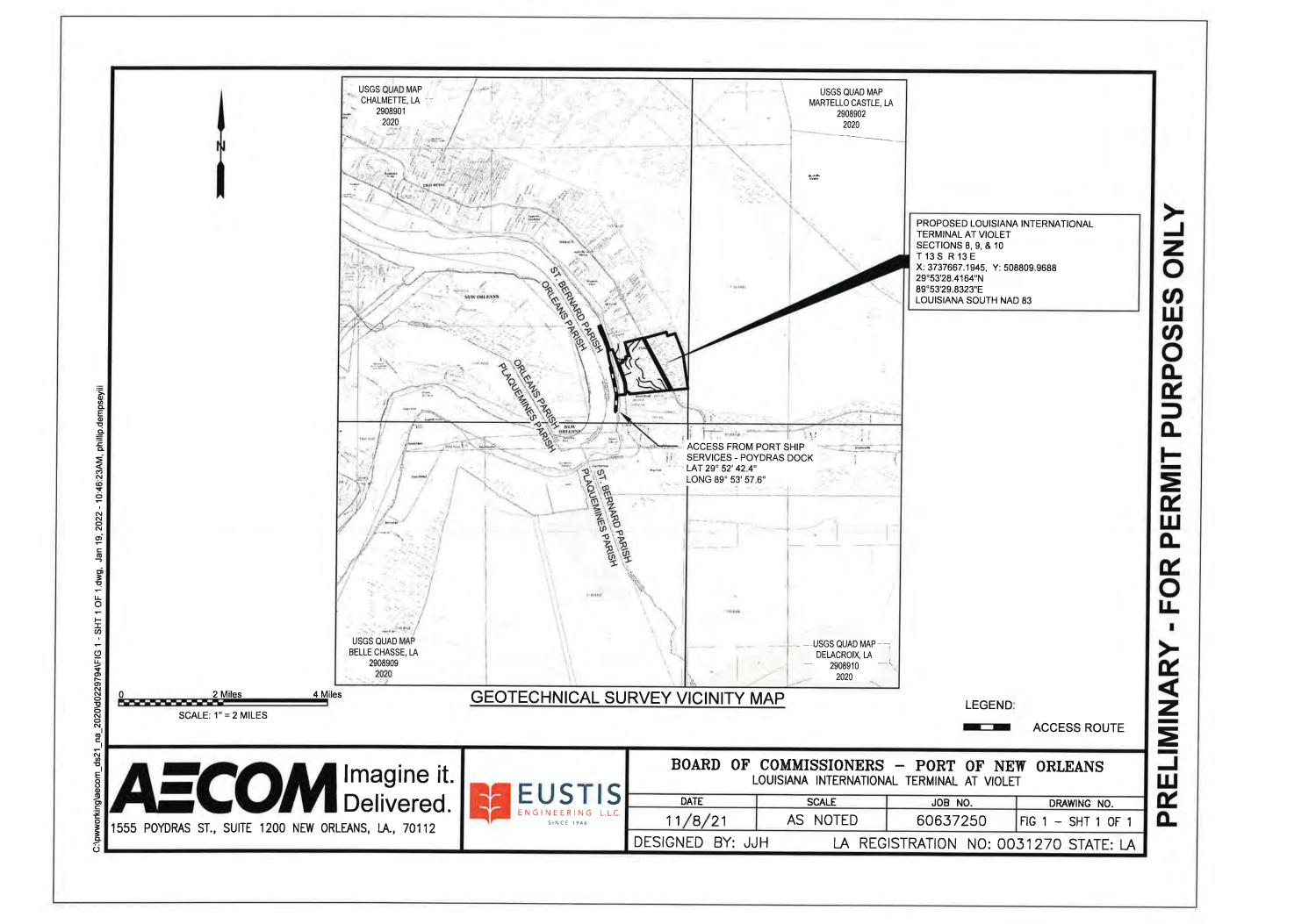
This notice initiates the Essential Fish Habitat (EFH) consultation requirements of the Magnuson-Stevens Fishery Conservation and Management Act. The applicant's proposal is not expected to result in the destruction or alteration of EFH utilized by various life stages of red drum and penaeid shrimp. Our initial determination is that the proposed action would have no adverse impact on EFH or federally managed fisheries in the Gulf of Mexico. Our final determination relative to project impacts and the need for mitigation measures is subject to review by and coordination with the National Marine Fisheries Service. If the proposed work involves deposits of dredged or fill material into navigable waters, the evaluation of the probable impacts will include the application of guidelines established by the Administrator of the Environmental Protection Agency. Also, a certification that the proposed activity will not violate applicable water quality standards will be required from the Department of Environmental Quality, Water Quality Certifications, before a permit is issued.

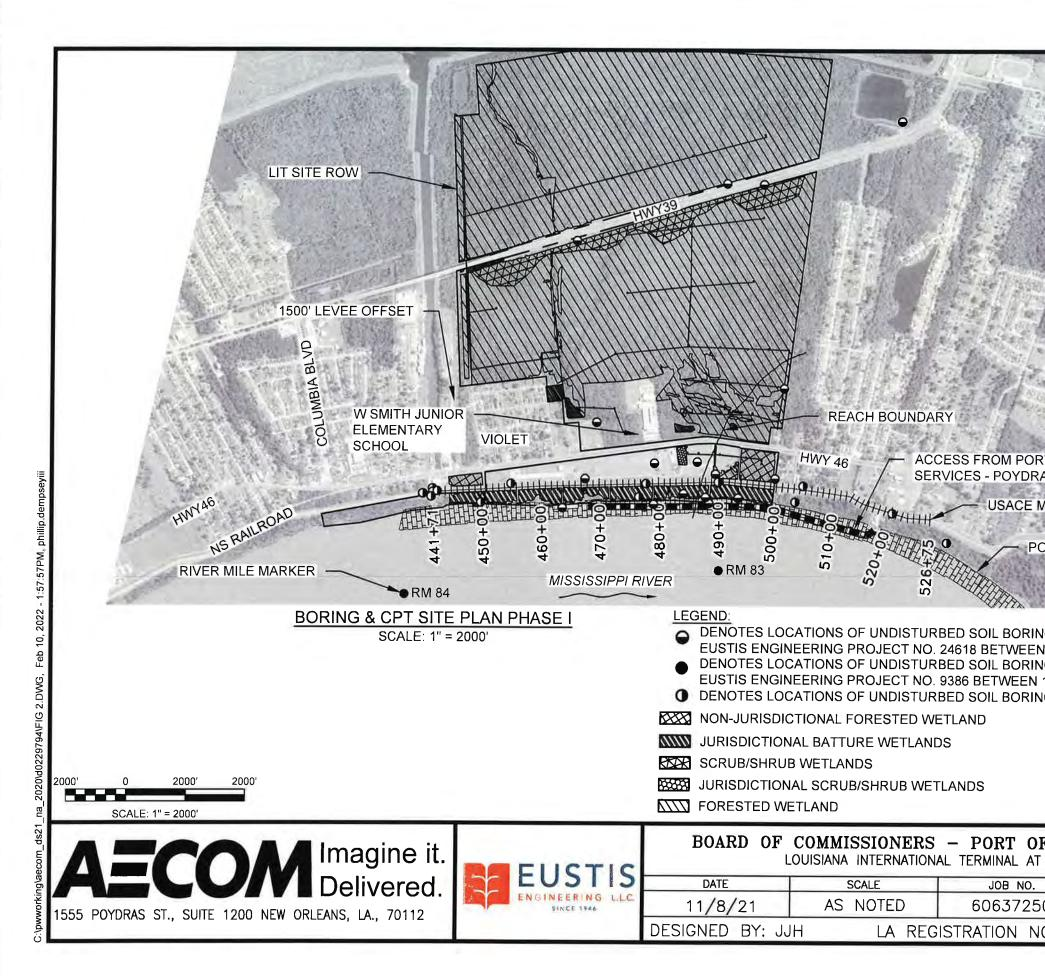
Any person may request, in writing, within the comment period specified in this notice, that a public hearing be held to consider this application. Requests for public hearings shall state, with particularity, the reasons for holding a public hearing.

The applicant has certified that the proposed activity described in the application complies with and will be conducted in a manner that is consistent with the Louisiana Coastal Resources Program. The Department of the Army permit will not be issued unless the applicant received approval or a waiver of the Coastal Use Permit by the Department of Natural Resources.

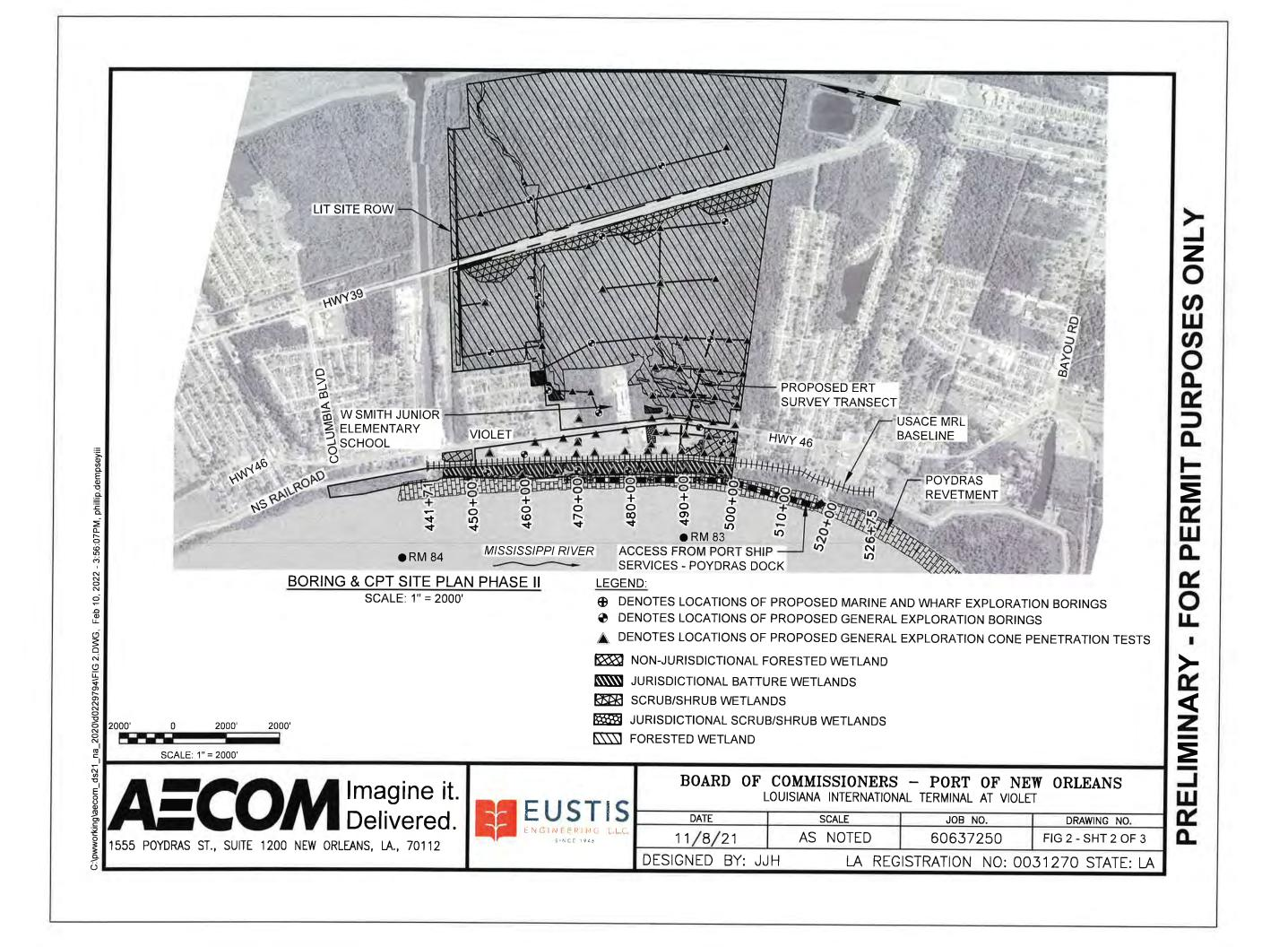
You are requested to communicate the information contained in this notice to any other parties whom you deem likely to have interest in the matter.

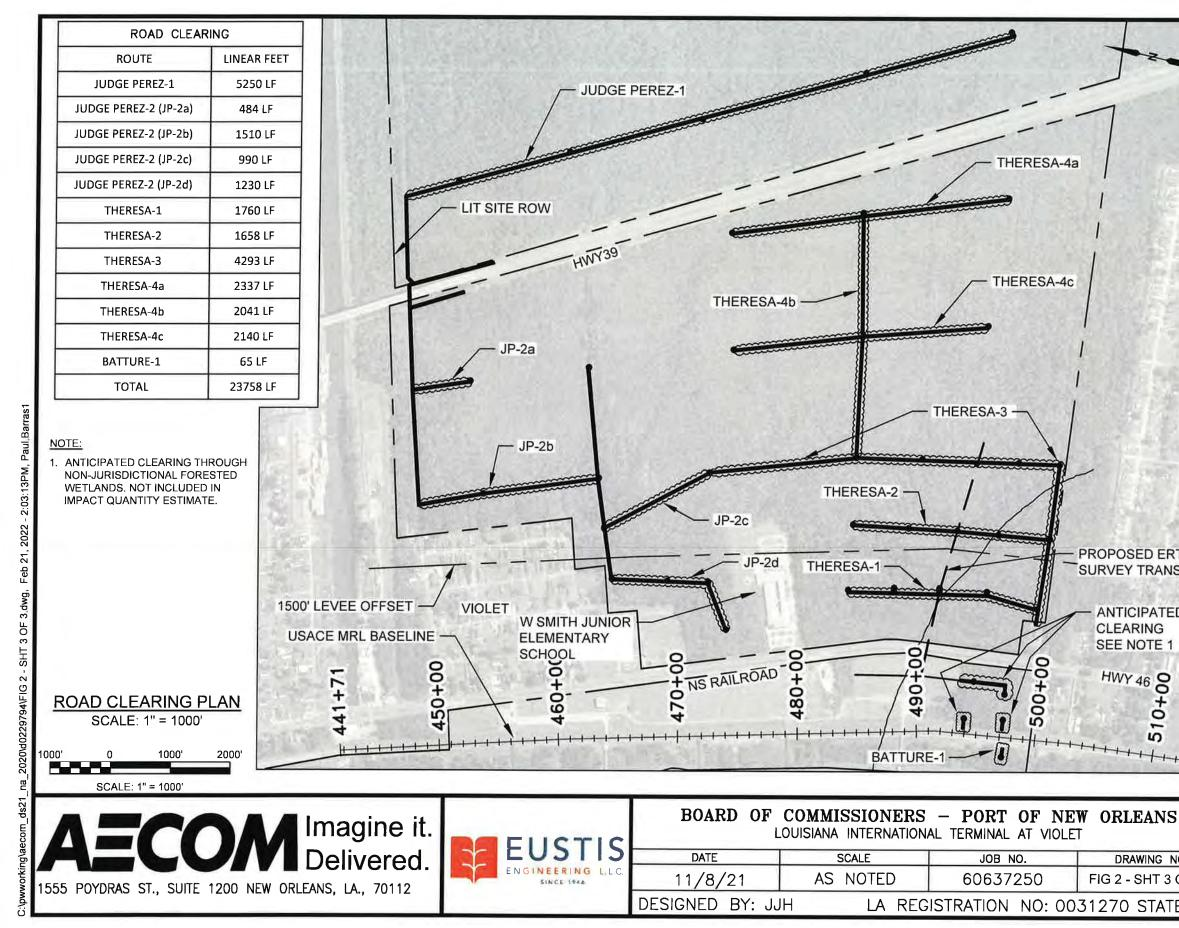
Michael V. Farabee Chief, Eastern Evaluation Branch





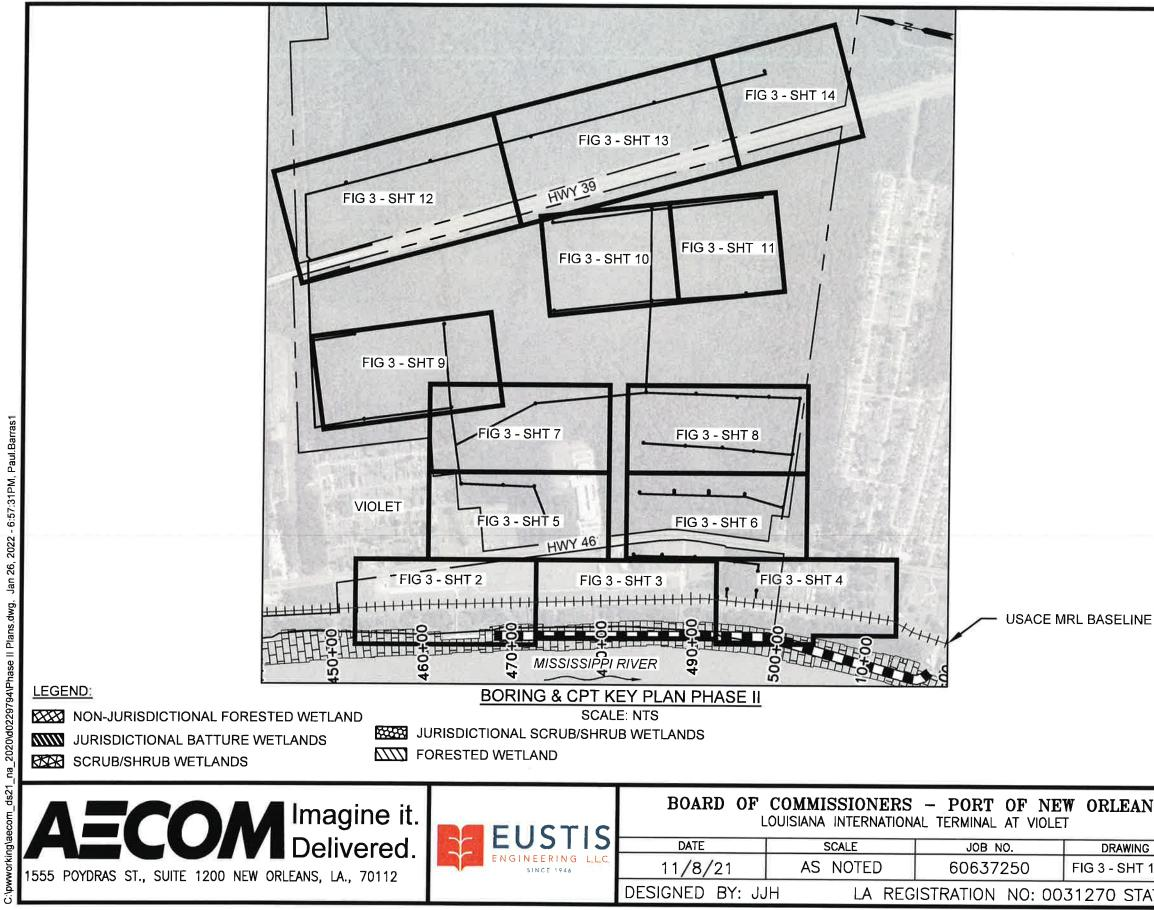
ORT SHIP ORT SHIP ORAS DOCK MRL BASELINE POYDRAS REVETMENT DOYDRAS REVETMENT DOYDRAS REVETMENT DINGS DRILLED UNDER EN 12 AND 29 JULY 2021 RINGS DRILLED UNDER N17 AND 25 MARCH 1986 RINGS DRILLED BY USACE	
OF NEW ORLEANS	
D. DRAWING NO. 250 FIG 2 - SHT 1 OF 3	
NO: 0031270 STATE: LA	






THERESA-4a THERESA-4c PROPOSED ERT SURVEY TRANSECT ANTICIPATED CLEARING SEE NOTE 1 0 C HWY 46 8 500+(5 -5 DRAWING NO. FIG 2 - SHT 3 OF 3 LA REGISTRATION NO: 0031270 STATE: LA

\succ ONL PURPOSES PERMIT OR L . RY ELIMINA R 0




O F NE ' At viole	W ORLEANS
).	DRAWING NO.
50	FIG 3 - SHT 1 OF 14
NO: 0031270 STATE: LA	

PURPOSES ONLY PERMIT FOR PRELIMINARY

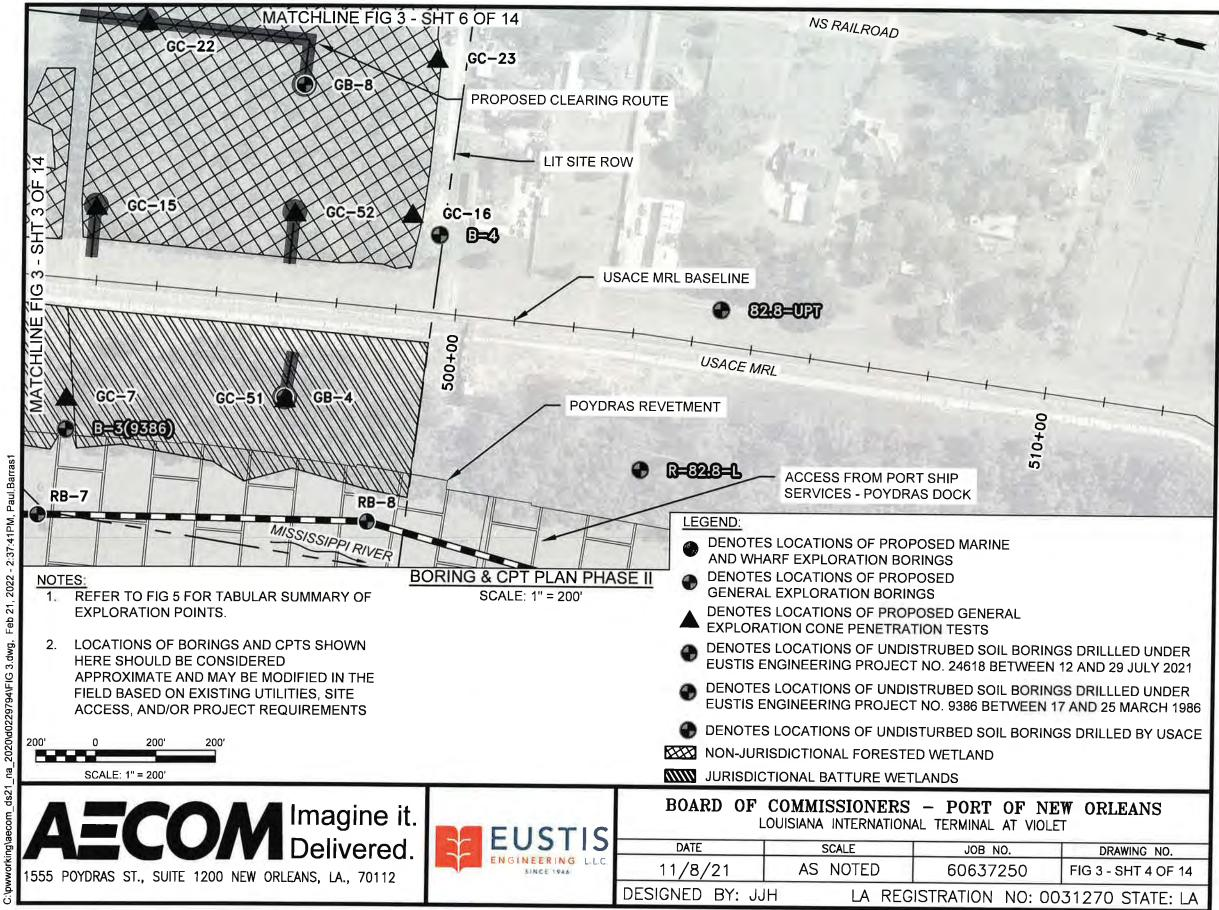


OF NEW ORLEANS T VIOLET	
	DRAWING NO.
50	FIG 3 - SHT 2 OF 14
00:00	31270 STATE: LA

ONL S Ш S O URP 0 PERMIT R 0 L . PRELIMINARY

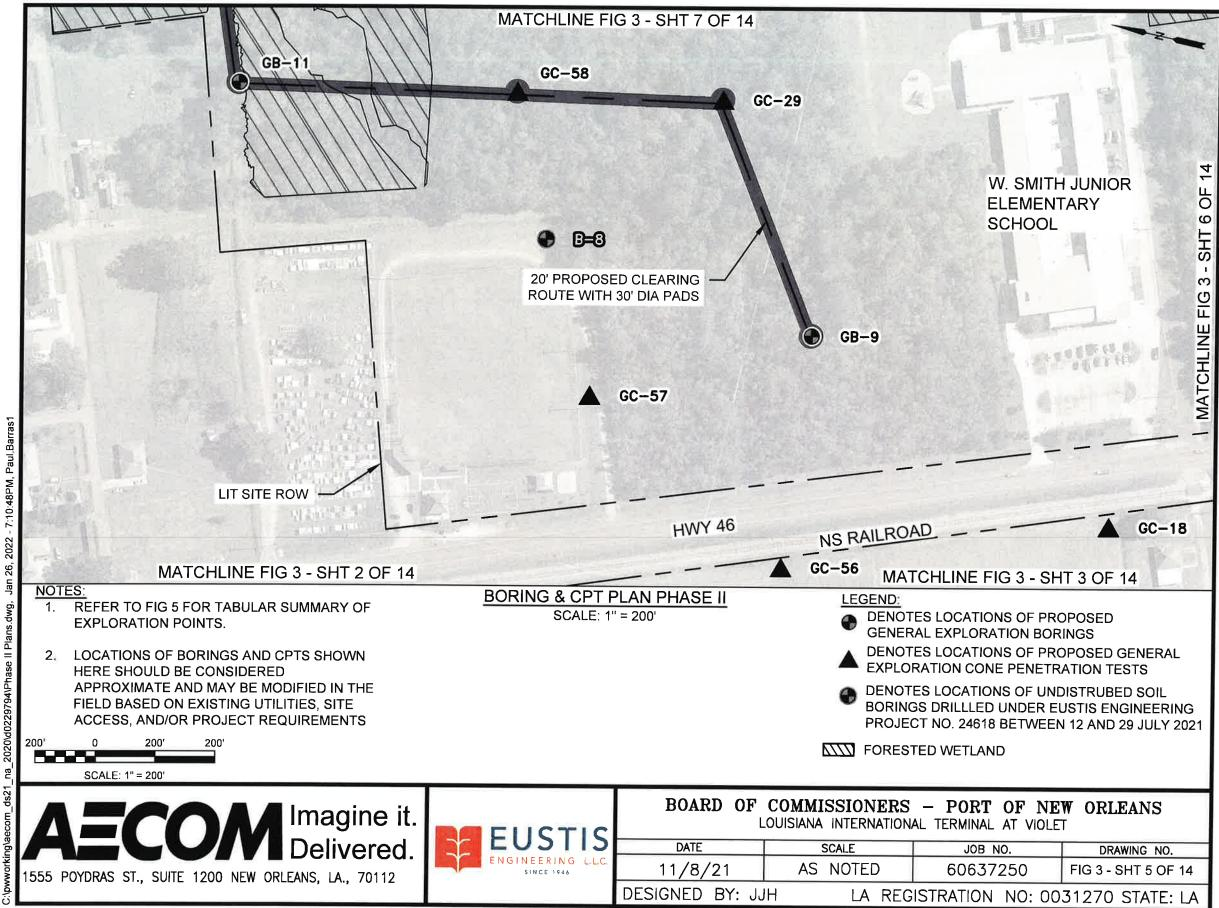


ONL S ш S 0 URP 0 ERMIT 0 R 0 LL . ELIMINARY 2 0




F NEW ORLEANS T VIOLET	
	DRAWING NO.
50	FIG 3 - SHT 4 OF 14
10: 00	31270 STATE: LA

ONLY S ш S URPO 0 PERMIT R FO . RY PRELIMINA



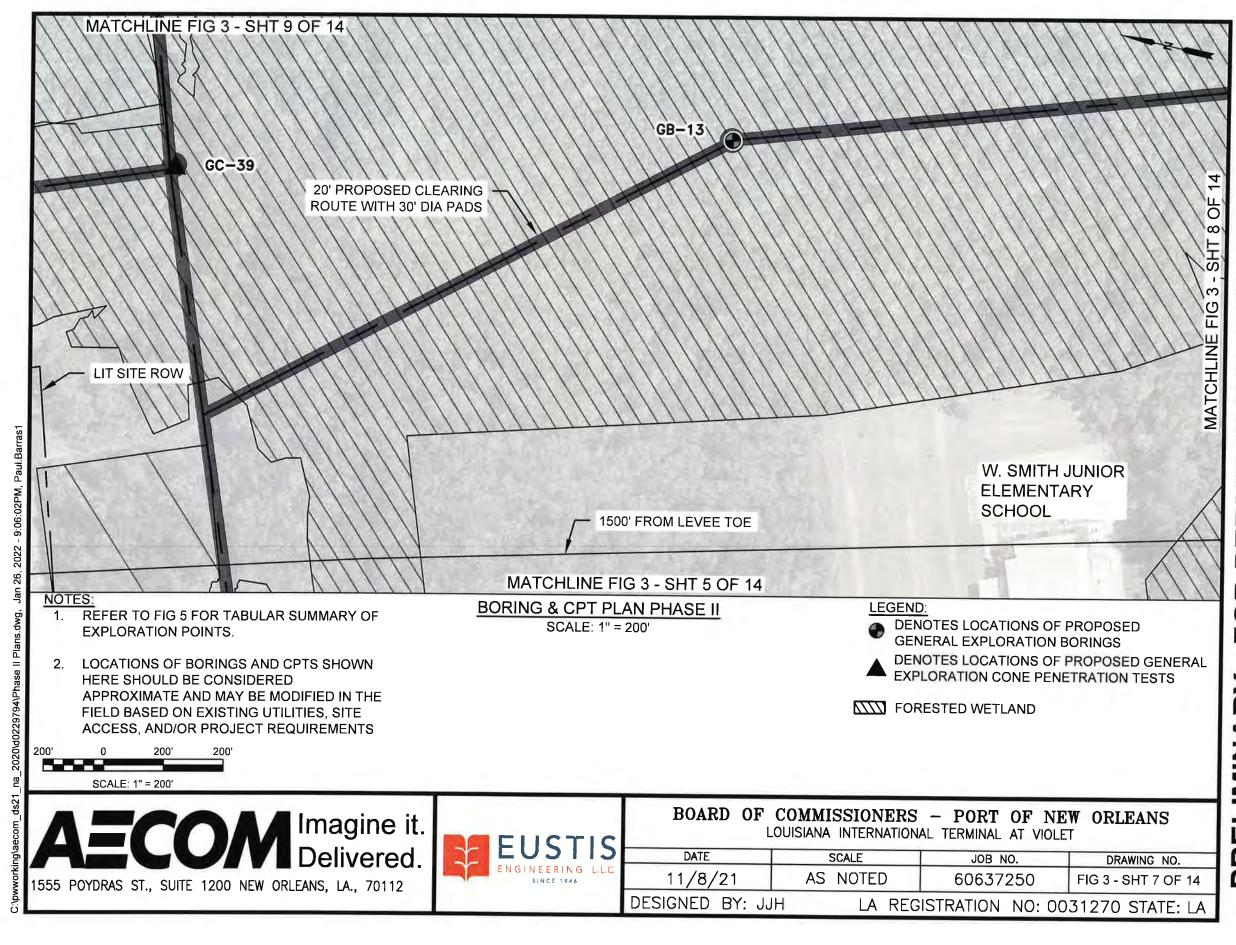
O F NE At viole	W ORLEANS
).	DRAWING NO.
50	FIG 3 - SHT 5 OF 14
NO: 00	31270 STATE: LA

Z 0 S Ш S O URP 0 ERMIT 0 R **PO** PRELIMINARY

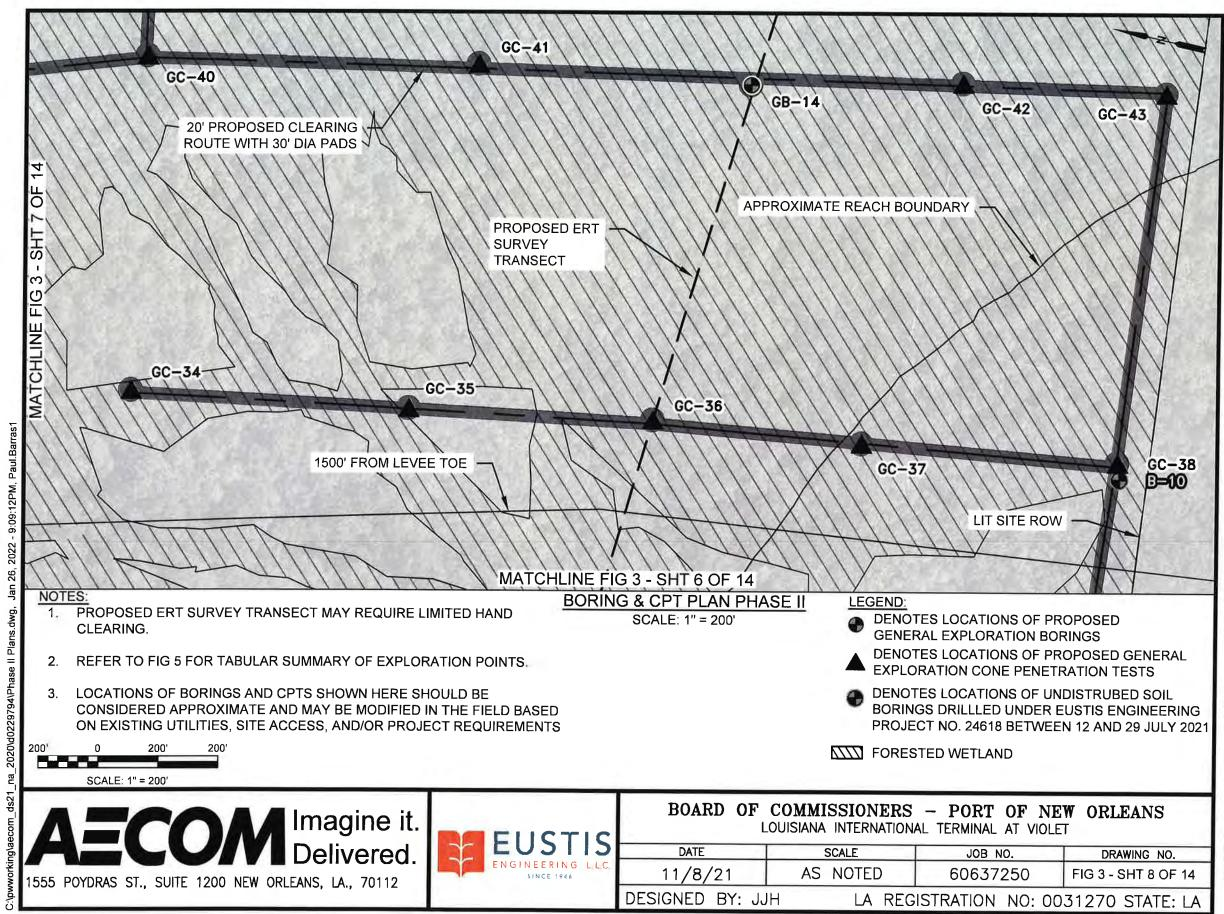


DF NEW ORLEANS IT VIOLET	
	DRAWING NO.
50	FIG 3 - SHT 6 OF 14
NO: 0031270 STATE: LA	

ONLY S Ш́ ົ URPO 0 PERMIT R 0 L . PRELIMINARY




ONLY S Ш S URPO 0 ERMIT 0 R FO . RELIMINARY 0




OF NE T VIOLE	W ORLEANS
	DRAWING NO.
50	FIG 3 - SHT 8 OF 14
NO: 0031270 STATE: LA	

ONLY S Ш S URPO 0 ERMIT 0 R 0 L . RY PRELIMINA



)F NE ' T VIOLE'	W ORLEANS
	DRAWING NO.
50	FIG 3 - SHT 9 OF 14
00: 00	31270 STATE: LA

ONLY S URPOSE 0 ERMIT 0 R O L . > PRELIMINAR



4 R


7

SHT 1

MATCHLINE FIG

OF NE	W ORLEANS T
	DRAWING NO.
50	FIG 3 - SHT 10 OF 14


ONLY PURPOSES PERMIT OR Ľ . PRELIMINARY




T VIOLET		
	DRAWING NO.	
50	FIG 3 - SHT 11 OF 14	
10: 00	31270 STATE: LA	

DENOTES LOCATIONS OF PROPOSED GENERAL

ONLY PURPOSES PERMIT R Ō L 1 RELIMINARY ٩

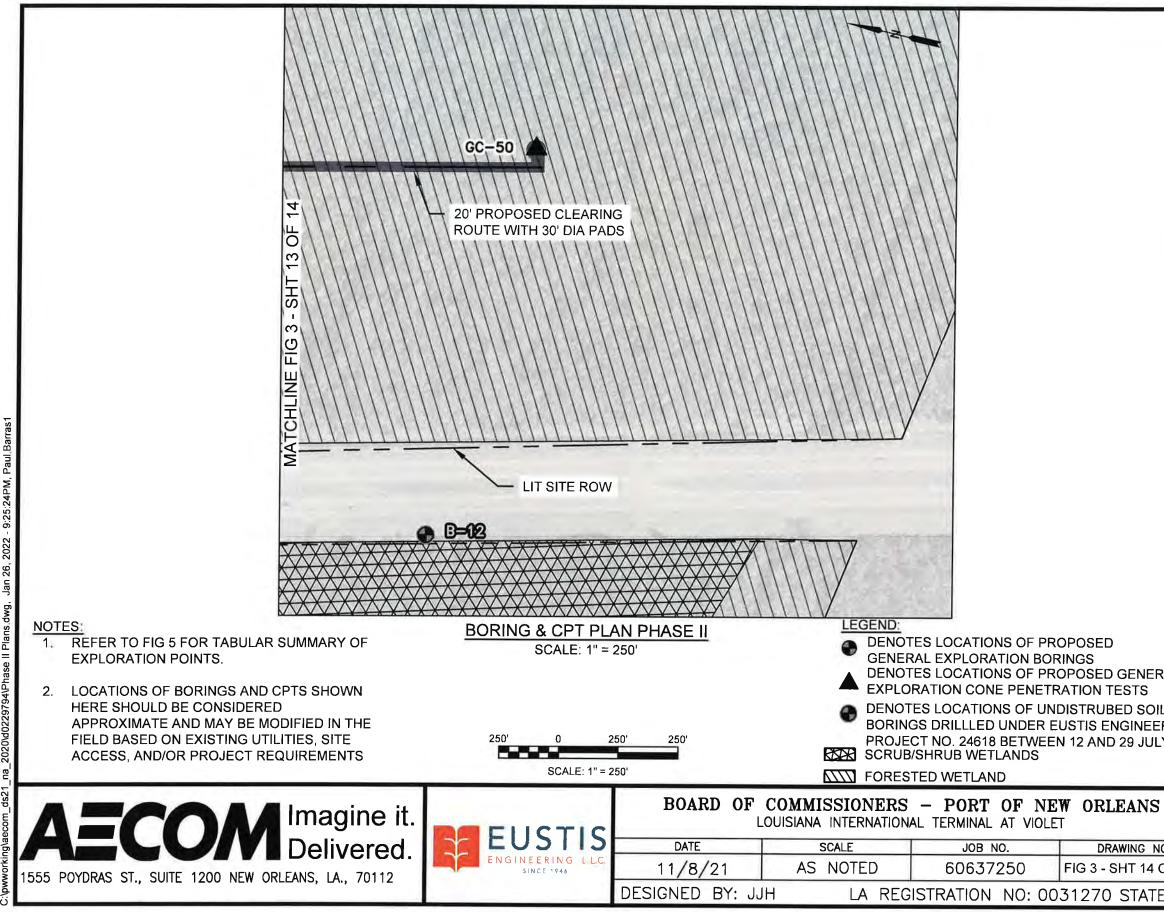


\succ ONL S ш S Ô URP 0 ERMIT 0 R 0 L . RY 4 ELIMIN R 0



)F NE T VIOLE	W ORLEANS
	DRAWING NO.
50	FIG 3 - SHT 13 OF 14
10: 00	31270 STATE: LA

ONLY S ш S 0 URP 0 ERMIT ٩ R 0 LL . RY PRELIMINA



OF PROPOSED
ON BORINGS
OF PROPOSED GENERAL
PENETRATION TESTS
OF UNDISTRUBED SOIL
NDER EUSTIS ENGINEERING
ETWEEN 12 AND 29 JULY 2021
NDS

T VIOLE	
	DRAWING NO.
50	FIG 3 - SHT 14 OF 14
10: 00	31270 STATE: LA

ONLY PURPOSES PERMIT OR Ľ. 1 PRELIMINARY

ID B-1 B-2		LONGITUDE	DEDTU	MR&T LEVEE	CLEARED		1 m 1 m 1 m 1 m 1 m		1		
B-2	NO09 E21 24 E41		DEPTH	TOE OFFSET (FT)	WORK AREA (SQ FT)	ID	LATITUDE	LONGITUDE	DEPTH	MR&T LEVEE TOE OFFSET (FT)	CLEARED WORK AREA (SQ FT)
	N29° 53' 31.54"	W89° 53' 59.77"	N/A	1396.08		E-83.65-UPT	N29° 53' 43.54''	W89° 54' 3.68''	N/A	1419.55	
	N29° 53' 20.82''	W89° 53' 54.1''	N/A	1169.00		E-83.8-GCL	N29° 53' 55.31"	W89° 54' 8.05''	N/A	1487.42	
B-3	N29° 53' 13.86"	W89° 53' 52.12''	N/A	1167.84		E-83.9-UCL	N29° 53' 57.55''	W89° 54' 9.08''	N/A	1517.20	
B-4	N29° 53' 0.56"	W89° 53' 52.07''	N/A	1374.02		LBD-1-GT	N29° 53' 56.17''	W89° 54' 7.75''	N/A	1439.88	
B-8	N29° 53' 31.7''	W89° 53' 48.8''	N/A	454.37		LBD-2UCL	N29° 53' 56''	W89° 54' 8.39''	N/A	1498.32	
B-10	N29° 53' 2.3"	W89° 53' 34.9''	N/A	147.45		LBD-3GT	N29° 53' 56.1''	W89° 54' 9.33''	N/A	1575.68	
B-12	N29° 53' 13.03''	W89° 52' 57.76''	N/A	3509.30		R-82.5-L	N29° 52' 30.25''	W89° 53' 57.01''	N/A	2115.03	
B-13	N29° 53' 19.04''	W89° 52' 59.07''	N/A	3492.76		R-82.8-L	N29° 52' 56.45''	W89° 53' 55.58''	N/A	1723.64	
B-14	N29° 53' 41.46''	W89° 53' 15.78''	N/A	2602.99		R-83.3-LU	N29° 53' 22.16"	W89° 54' 0.96''	N/A	1723.58	
B-1(9386)	N29° 53' 14.98''	W89° 53' 58.56''	N/A	1691.48		R-83.8-L	N29° 53' 47.79''	W89° 54' 8.41''	N/A	1712.40	
B-2(9386)	N29° 53' 11.23''	W89° 53' 58.36"	N/A	1764.49		PHASE 2 BORING & CPT DATA TABLE					
B-3(9386)	N29° 53' 5.88''	W89° 53' 57.16''	N/A	1765.67	1 1	П				MR&T LEVEE	CLEARED
B-4(9386)	N29° 53' 10.43"	W89° 53' 53.61''	N/A	1377.17		ID LATITUI	LATITUDE	LONGITUDE	DEPTH		WORK AREA (SQ FT)
B-1(22131)	N29° 52' 52.81"	W89° 52' 40.47''	N/A	4817.88		DGB-1	N29° 53' 17.86''	W89° 53' 43.37''	200.00	323.01	707.86
RB-1	N29° 53' 34.19"	W89° 54' 6.13''	N/A	1869.95		DGB-2	N29° 53' 21.17"	W89° 53' 19.64''	200.00	1784.81	707.86
RB-2	N29° 53' 19.49''	W89° 54' 1.76''	N/A	1855.85		GB-1	N29° 53' 44.78"	W89° 54' 06.38"	120.00	1617.98	
RB-3	N29° 53' 10.44''	W89° 53' 59.33''	N/A	1866.72		GB-2	N29° 53' 28.55''	W89° 54' 2.42''	120.00	1694.01	T
82.6-UCL	N29° 52' 40.15"	W89° 53' 53.74''	N/A	1728.12		GB-3	N29° 53' 19.28''	W89° 54' 0.04''	120.00	1714.27	
82.8-UPT	N29° 52' 55.72"	W89° 53' 52.29''	N/A	1442.59		GB-4	N29° 53' 2.47''	W89° 53' 55.7''	120.00	1672.31	707.86
83.05-UCL	N29° 53' 9.69"	W89° 53' 54.97''	N/A	1535.29		GB-5	N29° 53' 38.88''	W89° 54' 1.54''	120.00	1358.23	
E-83.3-U	N29° 53' 21.48''	W89° 53' 58.19"	N/A	1503.32		GB-6	N29° 53' 16.44''	W89° 53' 54.98''	120.00	1349.77	
NOTES:						GB-7	N29° 53' 29.63''	W89° 53' 56.26"	120.00	1141.98	
	LAN SET FOR REFE	S HAVE ALREADY B		PLETED AND AR	E SHOWN	GB-8	N29° 53' 3.29''	W89° 53' 49.84''	120.00	1150.74	N/A
		IS OF THE PHASE 2 HOWN ON THIS SHI				GB-9	N29° 53' 27.04''	W89° 53' 49.51''	120.00	627.18	707.86
		CONDITIONS, AND/				GB-10	N29° 53' 8.07''	W89° 53' 47.86''	120.00	929.06	
ΔΞ		Imagin Delive	ne it.		JSTIS		D OF COMMI LOUISIANA	SSIONERS - INTERNATIONAL TI	PORT (Erminal A	OF NEW OR AT VIOLET	LEANS
		V Delive	ered.		NEERING LLC	DATE		SCALE	JOB NO		RAWING NO.
55 POYDRAS S	ST., SUITE 1200 N	EW ORLEANS, LA., 7	70112		SINCE 1946	11/8/ DESIGNED		NOTED	606372	50 FIG NO: 003127	4 - SHT 1 OF

PRELIMINARY - FOR PERMIT PURPOSES ONLY

PHASE 2 BORING & CPT DATA TABLE							PHASE 2 BORING & CPT DATA TABLE						
ID	LATITUDE	LONGITUDE	DEPTH	MR&T LEVEE TOE OFFSET (FT)	CLEARED WORK AREA (SQ FT)	ID	LATITUDE	LONGITUDE	DEPTH	MR&T LEVEE TOE OFFSET (FT)	CLEARED WORK AREA (SQ FT)		
GB-11	N29° 53' 37.23''	W89° 53' 47.14"	120.00	175.53	707.86	GC-10	N29° 53' 26.19''	W89° 53' 57.77''	120.00	1353.74	1		
GB-12	N29° 53' 49.19''	W89° 53' 41.86''	120.00	582.94	707.86	GC-11	N29° 53' 20.64''	W89° 53' 56.15''	120.00	1349.06			
GB-13	N29° 53' 31.21''	W89° 53' 35.35"	120.00	683.90	707.86	GC-12	N29° 53' 16.5''	W89° 53' 55.05''	120.00	1354.56			
GB-14	N29° 53' 9.71''	W89° 53' 29.09''	120.00	731.81	707.86	GC-13	N29° 53' 13.44''	W89° 53' 54.27''	120.00	1361.22	707.86		
GB-15	N29° 53' 42.91''	W89° 53' 28.06''	120.00	1594.82	707.86	GC-14	N29° 53' 10.34''	W89° 53' 53.48"	120.00	1368.78			
GB-16	N29° 53' 52.29''	W89° 53' 31.7''	120.00	1527.32	707.86	GC-15	N29° 53' 6.17''	W89° 53' 52.9''	120.00	1389.45	N/A		
GB-17	N29° 53' 33.69''	W89° 53' 12.71''	120.00	2678.29	707.86	GC-16	N29° 53' 1.07''	W89° 53' 51.78''	120.00	1343.45	N/A		
GB-18	N29° 53' 11.87''	W89° 53' 3.94''	120.00	2956.30	707.86	GC-17	N29° 53' 32.5''	W89° 53' 56.26''	120.00	1072.70			
GB-19	N29° 53' 48.34''	W89° 53' 8.5"	120.00	3399.15	707.86	GC-18	N29° 53' 21.53''	W89° 53' 51.83''	120.00	958.00			
GB-20	N29° 53' 25.73''	W89° 52' 55.31''	120.00	3974.83	707.86	GC-19	N29° 53' 15.82''	W89° 53' 50.75''	120.00	1007.66	707.86		
DGC-1	N29° 53' 17.89''	W89° 53' 43.31''	200.00	317.76	707.86	GC-20	N29° 53' 13.94''	W89° 53' 50.4''	120.00	1018.93	707.86		
DGC-2	N29° 53' 21.16''	W89° 53' 19.59''	200.00	1789.24	707.86	GC-21	N29° 53' 10.4''	W89° 53' 49.79''	120.00	1051.79	707.86		
GC-1	N29° 53' 38.41"	W89° 54' 5.79''	120.00	1731.62		GC-22	N29° 53' 6.04''	W89° 53' 49.27''	120.00	1073.39	N/A		
GC-2	N29° 53' 32.86"	W89° 54' 03.62"	120.00	1690.47		GC-23	N29° 53' 1.25"	W89° 53' 48.8''	120.00	1081.07	N/A		
GC-3	N29° 53' 25.28''	W89° 54' 1.47''	120.00	1691.57		GC-24	N29° 53' 17.14''	W89° 53' 48''	120.00	736.81			
GC-4	N29° 53' 21.67"	W89° 54' 00.35"	120.00	1683.26		GC-25	N29° 53' 13.93''	W89° 53' 46.75''	120.00	706.48			
GC-5	N29° 53' 17.15"	W89° 53' 59.02"	120.00	1678.87		GC-26	N29° 53' 10.45''	W89° 53' 46.31''	120.00	752.89			
GC-6	N29° 53' 11.83"	W89° 53' 57.64"	120.00	1688.78		GC-27	N29° 53' 5.83''	W89° 53' 46.04''	120.00	792.27			
GC-7	N29° 53' 5.99''	W89° 53' 56.55''	120.00	1711.41		GC-28	N29° 53' 1.67''	W89° 53' 45.64''	120.00	799.69			
GC-8	N29° 53' 45.28''	W89° 54' 2.72''	120.00	1293.50		GC-29	N29° 53' 29.35''	W89° 53' 45.51''	120.00	229.85	707.86		
GC-9	N29° 53' 34.83"	W89° 54' 0.02''	120.00	1333.47		GC-30	N29° 53' 14.18''	W89° 53' 42.25''	120.00	316.31	707.86		
NOTES:						GC-31	N29° 53' 10.5''	W89° 53' 41.37''	120.00	329.77	707.86		
	. BORINGS AND CPT' PLAN SET FOR REFE		EEN COMF	PLETED AND ARE	E SHOWN	GC-32	N29° 53' 6.57''	W89° 53' 40.75''	120.00	321.29	707.86		
 THE LOCATIONS AND DEPTHS OF THE PHASE 2 BORINGS AND CPT'S MAY BE MODIFIED FROM WHAT IS SHOWN ON THIS SHEET BASED ON EXISTING UTILITIES. 					GC-33	N29° 53' 2.14''		120.00	415.67	707.86			
	CESS, SUBSURFACE (GC-34	N29° 53' 18.63''		120.00	220.73	707.86		
ΔΞ	CO /		ne it.		JSTIS		LOUISIANA	SSIONERS – I INTERNATIONAL TE	PORT O	PF NEW ORD	LEANS		
			ered.	ENGI	NEERING LLC	DATE 11/8/		cale NOTED (JOB NO.	DF	RAWING NO.		

DESIGNED BY: JJH

6

PRELIMINARY - FOR PERMIT PURPOSES ONLY

LA REGISTRATION NO: 0031270 STATE: LA

	PHASE 2 BORING & CPT DATA TABLE						PHASE 2 BORING & CPT DATA TABLE				
ID	LATITUDE	LONGITUDE	DEPTH	MR&T LEVEE TOE OFFSET (FT)	CLEARED WORK AREA (SQ FT)	ID	LATITUDE	LONGITUDE	DEPTH	MR&T LEVEE TOE OFFSET (FT)	CLEARED WORK ARE (SQ FT)
GC-35	N29° 53' 14.08''	W89° 53' 36.45"	120.00	177.09	707.86	GC-56	N29° 53' 26.7''	W89° 53' 53.91''	120.00	1011.44	
GC-36	N29° 53' 10.09"	W89° 53' 35.68"	120.00	157.82	707.86	GC-57	N29° 53' 30.43''	W89° 53' 51.51''	120.00	716.72	
GC-37	N29° 53' 6.62''	W89° 53' 35.28''	120.00	158.15	707.86	GC-58	N29° 53' 32.71''	W89° 53' 46.19''	120.00	207.06	707.86
GC-38	N29° 53' 2.38''	W89° 53' 34.6''	120.00	174.58	707.86	GC-59	N29° 53' 29.71''	W89° 53' 56.42''	120.00	1154.03	
GC-39	N29° 53' 40.12''	W89° 53' 38.07''	120.00	670.80	707.86	GC-60	N29° 53' 08.11"	W89° 53' 56.90"	120.00	1714.91	
GC-40	N29° 53' 19.55''	W89° 53' 30.96"	120.00	778.10	707.86	RB-4	N29° 53' 30.01''	W89° 54' 4.84''	200.00	1866.36	707.86
GC-41	N29° 53' 14.2''	W89° 53' 29.8''	120.00	748.99	707.86	RB-5	N29° 53' 25.89''	W89° 54' 3.82''	200.00	1878.32	707.86
GC-42	N29° 53' 6.27''	W89° 53' 28.2"	120.00	774.10	707.86	RB-6	N29° 53' 14.81''	W89° 54' 1.04''	200.00		707.86
GC-43	N29° 53' 2.93''	W89° 53' 27.58"	120.00	795.15	707.86	RB-7	N29° 53' 6.03''	W89° 53' 58.85"		1907.60	707.86
GC-44	N29° 53' 52.3''	W89° 53' 31.7"	120.00	1527.62	707.86	RB-8	N29° 53' 0.69''		200.00	1912.31	
GC-45	N29° 53' 31.45''	W89° 53' 23.47"	120.00	1704.63	L		1123 33 0.03	W89° 53' 57.66''	200.00	1862.73	707.86
GC-46	N29° 53' 11.25''	W89° 53' 16.16''	120.00	1879.81	707.86						
GC-47	N29° 53' 23.41''	W89° 53' 8.22''	120.00	2815.50	707.86						
GC-48	N29° 53' 56.83''	W89° 53' 13.42''	120.00	3199.76	707.86						
GC-49	N29° 53' 38.17''	W89° 53' 2.81''	120.00	3632.49	707.86						
GC-50	N29° 53' 14.72''	W89° 52' 48.38''	120.00	4347.36	707.86						
GC-51	N29° 53' 2.45''	W89° 53' 55.71"	120.00	1673.43	707.86						
GC-52	N29° 53' 2.97''	W89° 53' 52.23''	120.00	1363.48	N/A						
	N29° 53' 29.51''	W89° 53' 58.91''	120.00	1371.11							
GC-53	1 1 2 3 3 2 3 J I										
	N29° 53' 37.41''	W89° 53' 58.49''	120.00	1136.67							

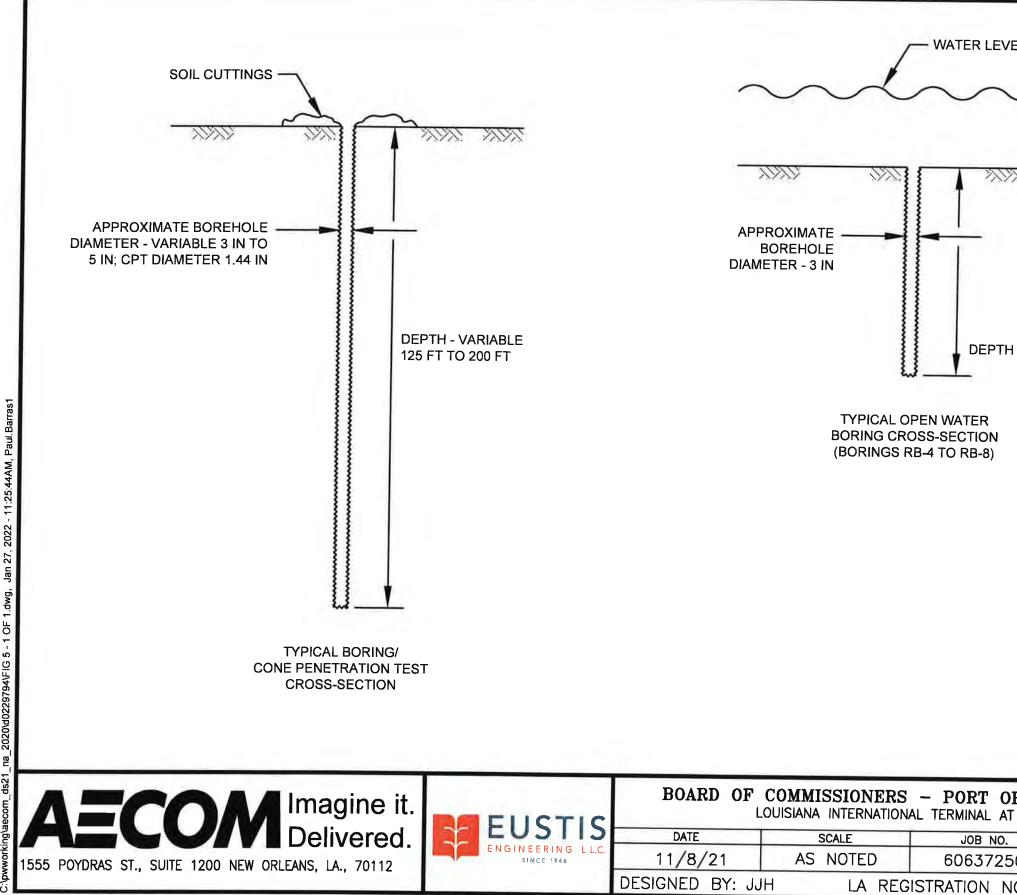
2 THE LOCATIONS AND DEPTHS OF THE PHASE 2 BORINGS AND CPT'S MAY BE MODIFIED FROM WHAT IS SHOWN ON THIS SHEET BASED ON EXISTING UTILITIES, SITE ACCESS, SUBSURFACE CONDITIONS, AND/OR PROJECT REQUIREMENTS.

20201

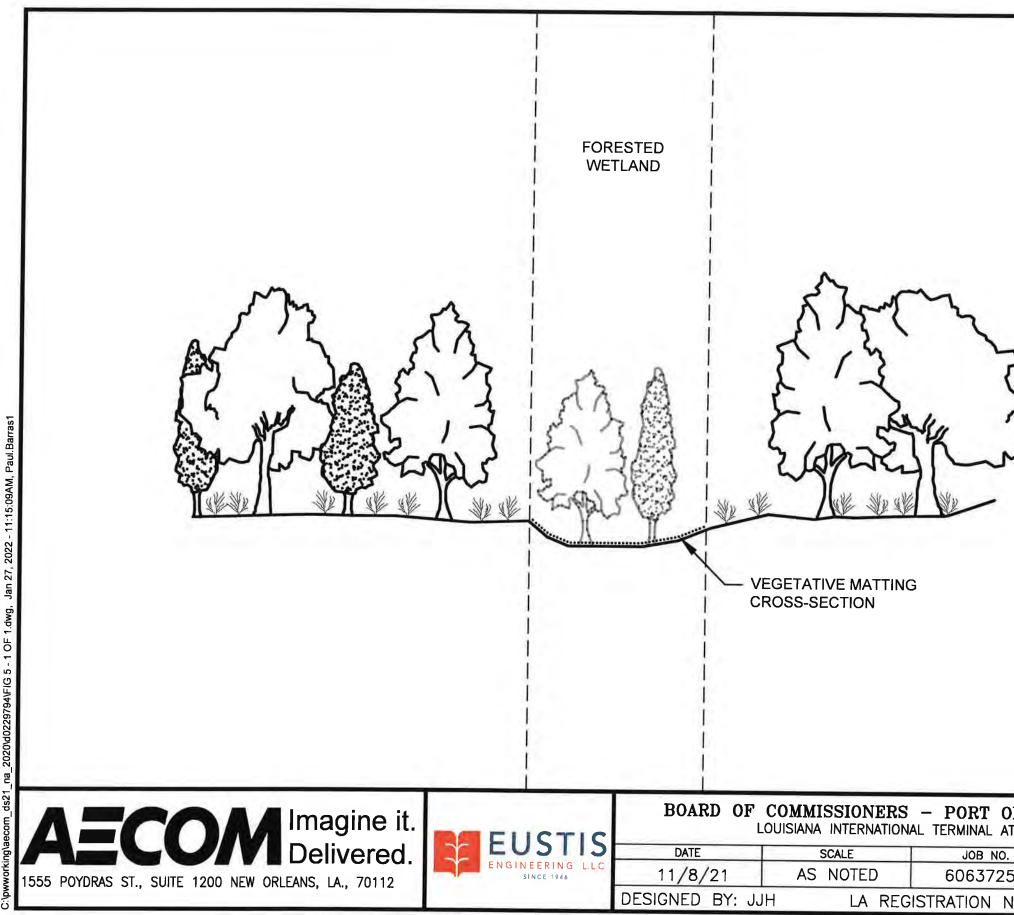


_	
FNE VIOLE	W ORLEANS
	DRAWING NO.
50	FIG 4 - SHT 3 OF 3
10: 00	31270 STATE: LA

PRELIMINARY - FOR PERMIT PURPOSES ONLY




LEVEL 0 FT TO 55 FT	~
	ONLY
PTH - 200 FT	IIT PURPOSES ONI
3)	PERN
	RY - FOR
	MIN
OF NEW ORLEANS AT VIOLET DRAWING NO. NO. DRAWING NO. 7250 FIG 5 - SHT 1 OF	PRELIMINARY
NO: 0031270 STATE: 1	



2	
۲ م م	
F NEW ORLEANS	-
T VIOLET	
DRAWING N 50 FIG 6 - SHT 1	
10: 0031270 STATE	E: LA

PERMIT PURPOSES ONLY FOR . PRELIMINARY

	LDWF NOTES
	LDWF database indicates the presence of bird nesting colonies within one mile of this proposed project. Please be aware that entry into or disturbance of active breeding colonies is prohibited by the Louisiana Department of Wildlife and Fisheries (LDWF). In addition, LDWF prohibits work within a certain radius of an active nesting colony.
	Nesting colonies can move from year to year and no current information is available on the status of these colonies. If work for the proposed project will commence during the nesting season, conduct a field visit to the worksite to look for evidence of nesting colonies. This field visit should take place no more than two weeks before the project begins. If no nesting colonies are found within 1000 feet (2000 feet for Brown Pelicans) of the proposed project, no further consultation with LDWF will be necessary. If active nesting colonies are found within the previously stated distances of the proposed project, further consultation with LDWF will be required. In addition, colonies should be surveyed by a qualified biologist to document species present and the extent of colonies. Provide LDWF with a survey report which is to include the following information:
	 qualifications of survey personnel; survey methodology including dates, site characteristics, and size of survey area; species of birds present, activity, estimates of number of nests present, and general vegetation type including digital photographs representing the site; and topographic maps and Arc View shapefiles projected in UTM NAD83 Zone 15 to illustrate the location and extent of the colony.
	Please mail survey reports on CD to: Louisiana Natural Heritage Program La. Dept. of Wildlife & Fisheries P.O. Box 98000 Baton Rouge, LA 70898-9000
	To minimize disturbance to colonial nesting birds, the following restrictions on activity should be observed: For colonies containing nesting wading birds (i.e., herons, egrets, night-herons, ibis, Roseate Spoonbills, Anhingas, or cormorants), all project activity occurring within 1000 feet of an active nesting colony should be restricted to the non-nesting period (i.e., September 1 through February 15).
	 For colonies containing nesting gulls, terns, or Black Skimmers, all project activity occurring within 650 feet (2000 feet for Brown Pelicans) of an active nesting colony should be restricted to the non-nesting period (i.e., September 16 through April 1).
	No other impacts to rare, threatened or endangered species or critical habitats are anticipated from the proposed project. No state or federal parks, wildlife refuges, wildlife management areas or scenic rivers are known at the specified site or within % mile of the proposed project.
	The Louisiana Natural Heritage Program (LNHP) reports summarize the existing information known at the time of the request regarding the location in question. LNHP reports should not be considered final statements on the biological elements or areas being considered, nor should they be substituted for on-site surveys required for environmental assessments. If at any time LNHP tracked species are encountered within the project area, please contact LDWF biologist at 225-765-2643.
	NDSI NOTES
	In order to ensure the safety of all parties, the permittee shall contact the Louisiana One Call System (1-800-272-3020) a minimum of 48 hours prior to the commencement of any excavation (digging, dredging, jetting, etc.) or demolition activity
Δ	BOARD OF COMMISSIONERS - PORT OF LOUISIANA INTERNATIONAL TERMINAL AT
4	



1.	AS-BUILT DRAWINGS WILL BE SUBMITTED WITHIN 30 DAYS OF COMPLETION OF THIS PROJECT TO THE LOUISIANA DEPARTMENT OF NATURAL RESOURCES, OFFICE OF CONSERVATION, PIPELINE DIVISION, P.O. BOX 94275 BATON ROUGE, LOUISIANA 70804, AND TO THE LOUISIANA DEPARTMENT OF NATURAL RESOURCES, COASTAL MANAGEMENT DIVISION, P.O. BOX 44487, BATON ROUGE, LOUISIANA 70804-4487.
2.	ALL STRUCTURES, FACILITIES, WELL AND PIPELINES/FLOWLINES OCCURRING IN OPEN WATER AREAS OR IN OILFIELD CANALS OR SLIPS SHALL BE REMOVED WITHIN 120 DAYS OF ABANDONMENT OR THE FACILITIES FOR THE HEREIN PERMITTED USE, UNLESS PRIOR WRITTEN APPROVAL TO LEAVE SUCH STRUCTURES IN PLACE, IS RECEIVED FROM THE COSTAL MANAGEMENT DIVISION. THIS CONDITION DOES NOT PRECLUDE THE NECESSITY FOR REVISING THE CURRENT PERMIT OR OBTAINING A SEPARATE COASTAL USE PERMIT, SHOULD ONE BE REQUIRED.
3.	STRUCTURES MUST ALSO BE MARKED/LIGHTED IN ACCORDANCE WITH THE U.S. COAST GUARD REGULATIONS.
4.	IN ORDER TO ENSURE THE SAFETY OF ALL PARTIES, THE PERMITTEE SHALL CONTACT THE LOUISIANA ONE CALL SYSTEM (1-800-272-3020) A MINIMUM OF 48 HOURS PRIOR TO THE COMMENCEMENT OF ANY EXCAVATION (DIGGING, DREDGING, JETTING, ETC.) OR DEMOLITION ACTIVITY.
5.	THE AREA WHERE THE PROJECT IS LOCATED IS ALL PART OF THE ABORIGINAL HOMELANDS OF THE CHITIMACHA TRIBE OF LOUISIANA. AS SUCH, LARGE VILLAGES, BURIAL SITES, AND SACRED SITES WERE IN PLACE IN THAT ENTIRE AREA. IF AT ANY TIME DURING THE COURSE OF THE WORK, ANY TRADITIONAL CULTURAL PROPERTIES ARE DISCOVERED, PERMITTEE SHALL IMMEDIATELY CONTACT KIMBERLY S. WALDEN (CULTURAL DIRECTOR) OR MELANIE AYMOND (RESEARCH COORDINATOR) AT (337) 923-9923 OR (337) 923-4395. OFFICE HOURS ARE MONDAY THROUGH THURSDAY FROM 7:30 A.M. -5:00 P.M. AND ON FRIDAY BETWEEN 7:30 A.M 11:30 A.M. IF TRADITIONAL CULTURAL PROPERTIES ARE DISCOVERED ON THE WEEKEND OR AFTER BUSINESS HOURS, THE NOTIFICATION SHALL BE MADE THE NEXT BUSINESS MORNING.
6.	NO IMPACTS TO RARE, THREATENED OR ENDANGERED SPECIES OR CRITICAL HABITATS ARE ANTICIPATED FROM THE PROPOSED PROJECT. NO STATE OR FEDERAL PARKS, WILDLIFE REFUGES, WILDLIFE MANAGEMENT AREAS OR SCENIC RIVERS ARE KNOWN AT THE SPECIFIED SITE OR WITHIN ¼ MILE OF THE PROPOSED PROJECT.
7.	THE LOUISIANA NATURAL HERITAGE PROGRAM (LNHP) REPORTS SUMMARIZE THE EXISTING INFORMATION KNOWN AT THE TIME OF THE REQUEST REGARDING THE LOCATION IN QUESTION. LNHP REPORTS SHOULD NOT BE CONSIDERED FINAL STATEMENTS ON THE BIOLOGICAL ELEMENTS OR AREAS BEING CONSIDERED, NOR SHOULD THEY BE SUBSTITUTED FOR ON-SITE SURVEYS REQUIRED FOR ENVIRONMENTAL ASSESSMENTS. IF AT ANY TIME LNHP TRACKED SPECIES ARE ENCOUNTERED WITHIN THE PROJECT AREA, PLEASE CONTACT OUR BIOLOGIST AT 225-765-2643.
8.	THE APPLICANT MUST SUBMIT FOR AND RECEIVE A LEVEE PERMIT/LETTER OF NO OBJECTION FROM THE CPRA, THE UNITED STATES ARMY CORPS OF ENGINEERS AND THE LAKE BORGNE BASIN LEVEE DISTRICT PRIOR TO THE COMMENCEMENT OF THE ACTIVITY.
Λ	BOARD OF COMMISSIONERS - PORT OF NEW ORLEANS LOUISIANA INTERNATIONAL TERMINAL AT VIOLET Delivered. BOARD OF COMMISSIONERS - PORT OF NEW ORLEANS LOUISIANA INTERNATIONAL TERMINAL AT VIOLET DATE SCALE JOB NO. DRAWING NO 11/8/21 AS NOTED 60637250 FIG8-SHI 10
	Delivered.
	OYDRAS ST., SUITE 1200 NEW ORLEANS, LA., 70112

PRELIMINARY - FOR PERMIT PURPOSES ONLY