

DEPARTMENT OF THE ARMY U.S. ARMY CORPS OF ENGINEERS, NEW ORLEANS DISTRICT 7400 LEAKE AVE NEW ORLEANS, LA 70118-3651

August 8, 2022

Regulatory Division Central Evaluation Branch

Project Manager Dirreen Arnold (504) 862-2301 Dirreen.S.Arnold@usace.army.mil

SUBJECT: MVN 2022-00743 CA

# PUBLIC NOTICE

Interested parties are hereby notified that a permit application has been received by the New Orleans District of the US Army Corps of Engineers pursuant to: **[X]** Section 10 of the Rivers and Harbors Act of March 3, 1899 (30 Stat. 1151; 33 USC 403).

## PROPOSED COVERED BOAT HOUSE, AMITE RIVER ASCENSION PARISH

**NAME OF APPLICANT:** MICKEY BENOIT, c/o Kingfisher Construction, Attn: Jerry Hanna, 11744 River Highlands Drive, Saint, Amant, Louisiana 70774.

**LOCATION OF WORK:** Along the Amite River, right descending bank, located at 17428 Summerfield North Road, Prairieville, Louisiana, (30.325555, -90.840992), in Ascension Parish, as shown on the enclosed drawings, within Hydrologic Unit Code 08070202, Lower Mississippi – Lake Maurepas Watershed.

**CHARACTER OF WORK**: The applicant has requested Department of the Army authorization to install and maintain two (2) 4-ft wide by 30-ft long piers, one (1) 8-ft wide by 30-ft long dock and a covered boat house measuring 33-ft long by 33-ft wide along an existing bulkhead, right descending bank of the Amite River, impacting approximately 0.035-acre waterbottom habitat. The covered boat house will extend approximately 33 feet channel-ward where the Amite River's width is approximately 210 feet wide. No permanent impacts to vegetated wetlands are expected, and no mitigation is anticipated.

The comment period for the Department of the Army Permit will close <u>15 days</u> from the date of this public notice. Written comments, including suggestions for modifications or objections to the proposed work, stating reasons thereof, are being solicited from anyone having interest in this permit must be mailed so as to be received before or by the last day of the comment period. Letters concerning the Corps of Engineers permit application must reference the applicant's name and the Permit

Application Number and be preferably emailed to the Corps of Engineers project manager listed above or mailed to the Corps of Engineers at the address above, **ATTENTION: REGULATORY DIVISION, RG-C, Dirreen Arnold**. Individuals or parties may request an extension of time in which to comment on the proposed work by writing or e-mailing the Corps of Engineers Project Manager listed above. Any request must be specific and substantively supportive of the requested extension and received by this office prior to the end of the initial comment period. The Branch Chief will review the request and the requestor will be promptly notified of the decision to grant or deny the request. If granted, the time extension will be continuous to the initial comment period and inclusive of the initial comment period, will not exceed a total of 30 calendar days.

### Corps of Engineers Permit Criteria

The decision whether to issue a permit will be based on an evaluation of the probable impacts, including cumulative impacts of the proposed activity on the public interest. That decision will reflect the national concern for both protection and utilization of important resources. The benefit which reasonably may be expected to accrue from the proposal must be balanced against its reasonably foreseeable detriments. All factors which may be relevant to the proposal will be considered including the cumulative effects thereof; among those are conservation, economics, aesthetics, general environmental concerns, wetlands, historic properties, fish and wildlife values, flood hazards, floodplain values, land use, navigation, shoreline erosion and accretion, recreation, water supply and conservation, water quality, energy needs, safety, food and fiber production, mineral needs, considerations of property ownership and, in general, the needs and welfare of the people.

The U.S. Army Corps of Engineers is soliciting comments from the public, federal, state, and local agencies and officials, Indian Tribes, and other interested parties in order to consider and evaluate the impacts of this proposed activity. Any comments received will be considered by the U.S. Army Corps of Engineers to determine whether to make, modify, condition, or deny a permit for this proposal. To make this decision, comments are used to assess impacts on endangered species, historic properties, water quality, general environmental effects, and other public interest factors listed above. Comments are used in the preparation of an Environmental Assessment and/or an Environmental Impact Statement pursuant to the National Environmental Policy Act. Comments are also used to determine the need for a public hearing and to determine the overall public interest of the proposed activity.

The New Orleans District is unaware of properties listed on the National Register of Historic Places near the proposed work. The possibility exists that the proposed work may damage or destroy presently unknown archeological, scientific, prehistorical, historical sites, or data. Issuance of this public notice solicits input from the State Archeologist and State Historic Preservation Officer regarding potential impacts to cultural resources. Utilizing the Information & Planning Consultation for Endangered Species in Louisiana (IPaC), dated January 27, 2020, between the U.S. Army Corps of Engineers, New Orleans and U.S. Fish and Wildlife Service, Ecological Services Office, the Corps has determined that the proposed action is consistent with a determination of "no effect" or "may affect, but not likely to adversely affect (NLAA)" the threatened West Indian Manatee (*Trichechus manatus*).

This notice initiates the Essential Fish Habitat (EFH) consultation requirements of the Magnuson-Stevens Fishery Conservation and Management Act. The applicant's proposal may result in the destruction or alteration of <u>0.035</u> acres of EFH utilized by various life stages of red drum and penaeid shrimp. Our initial determination is that the proposed action would not have a substantial adverse impact on EFH or federally managed fisheries in the Gulf of Mexico. Our final determination relative to project impacts and the need for mitigation measures is subject to review by and coordination with the National Marine Fisheries Service.

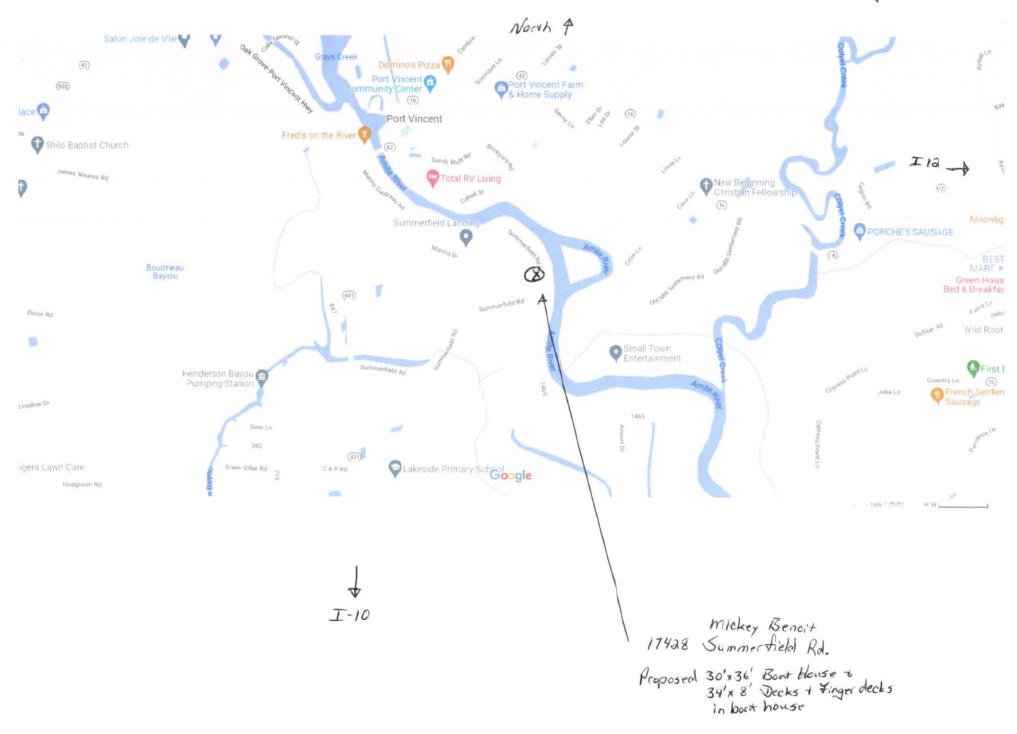
Any person may request, in writing, within the comment period specified in this notice, that a public hearing be held to consider this application. Requests for public hearings shall state, with particularity, the reasons for holding a public hearing.

The applicant has certified that the proposed activity described in the application complies with and will be conducted in a manner that is consistent with the Louisiana Coastal Resources Program. The Department of the Army permit will not be issued unless the applicant received approval or a waiver of the Coastal Use Permit by the Department of Natural Resources.

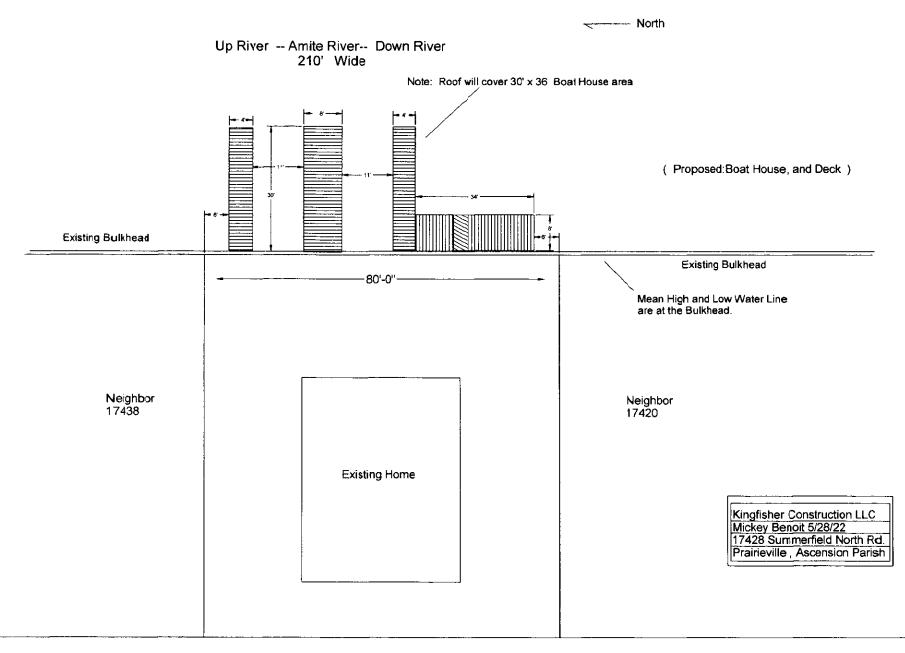
You are requested to communicate the information contained in this notice to any other parties whom you deem likely to have interest in the matter.

JOHN M. HERMAN Chief, Central Evaluation Branch

Page 1 of 5



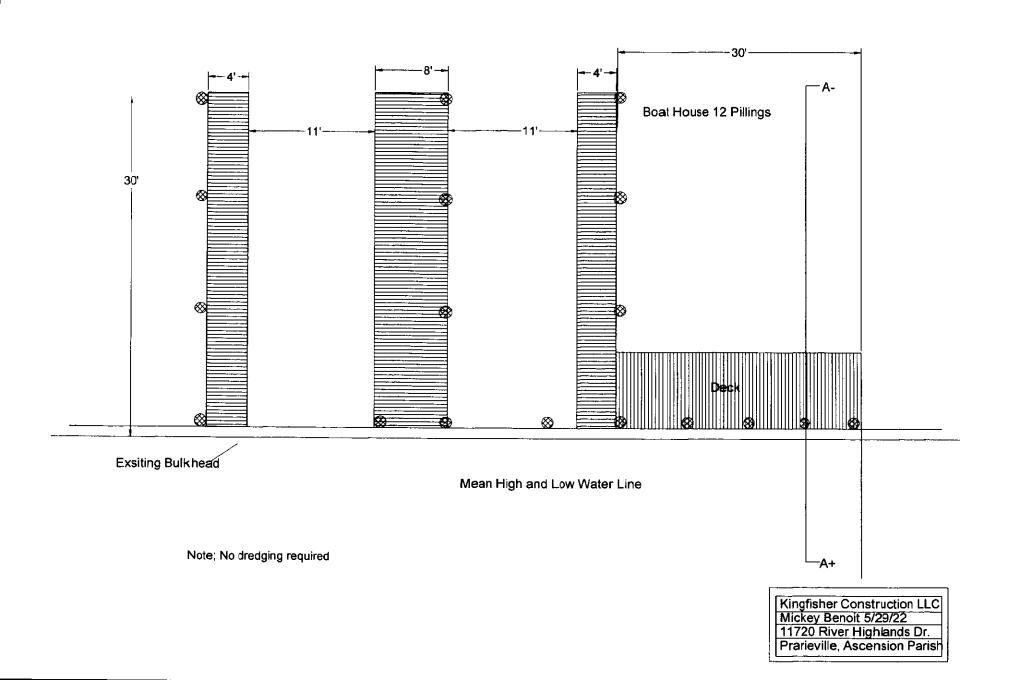
**Plan View 1** 



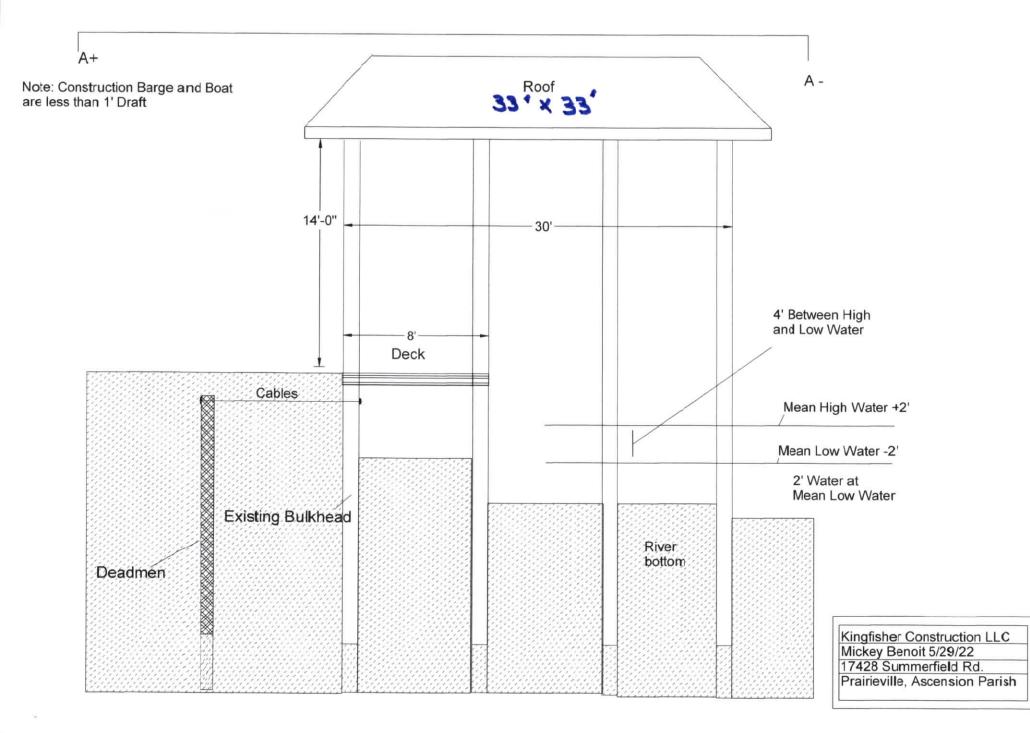
#### 17428 Summerfield North Rd.

### Up River --Amite River -- Down River 210' to opposite bank

All treated wood materials



**Cross Section** 



## **Permit Plat Notes**

- As built drawings and/or plats shall have written on them the date of completion of said activities and shall be submitted to the Louisiana Department of Natural Resources, Office of Coastal Management, P.O. Box 44487, Baton Rouge, La 70804-4487 within 30 days following project completion.
- 2. All structures built under the authorization and conditions of this permit shall be removed from the site within 120 days of abandonment of the facilities for the herein permitted use, or when these structured fall into state of disrepair such that they can no longer function as intended. This condition does not preclude the necessity for revising the current permit or obtaining a seperate Coastal Use Permit, should one be required, for such removal activities.
- 3. Structures must also be marked/lighted in accordsance with U.S. Coast Guard regulations.
- 4. In order to ensure the safety of all partiess, the permitte shall contact the Louisiana One Call System (1-800-272-3020) a minimum of 48 hours prior to the commencement of any excavation (digging, dredging, jeting, etc.) or demolitation activity.
- 5. Level 1 Hydrologic Modification Impact Analysis (HMIA) Statement Kingfisher Construction will allow no alteration to existing hydrology or site runoff. Water quality will be the same both pre- and post- construction.
- 6. Best Management Practices (BMP)Statement A Geo Cloth and Stakes wall will be temporaryly constructed were any run off is anticipated.

Kingfisher Construction LLC Mickey Benoit 5/28/22 17428 Summerfield Rd. Prairieville, Ascension Parish