

March 27, 2023

United States Army Corps of Engineers New Orleans District Attn: Regulatory Division, RG 7400 Leake Ave. New Orleans, Louisiana 70118-3651

Project Manager: Brandon Gaspard (504) 862-1280 Brandon.D.Gaspard@usace.army.mil Application #: MVN-2022-00383-MG

SPECIAL PUBLIC NOTICE

ANNOUNCEMENT OF ISSUANCE OF REGIONAL GENERAL PERMIT (GP-33) AUTHORIZING MINOR CONSTRUCTION ACTIVITIES FOR COMMERCIAL, INDUSTRIAL, AND INSTITUTIONAL PURPOSES AND THE ASSOCIATED DISCHARGE OF FILL MATERIAL INTO WATERS OF THE UNITED STATES

The New Orleans District, Corps of Engineers is hereby issuing a public notice announcing the issuance and approval for use of GP-33. This general permit authorizes minor construction activities for commercial, industrial, and institutional purposes and the associated discharge of fill material into waters of the United States within the New Orleans District. The initial GP-33 was advertised for public comment on June 27, 2022. All available information and comments were considered in determining whether the overall public interest would be best served by authorizing the use this general permit. A copy of the general permit is attached.

We have reserved the right to modify, suspend, or revoke this general permit any time we determine it is in the public's interest to do so. Interested parties are invited to submit written comments or suggestions for modifications or improvement of this general permit to the Regulatory Division of this district at any time.

BY THE AUTHORITY OF THE SECRETARY OF THE ARMY:

Martin S. Mayer Chief, Regulatory Division

Attachment



Regulatory Division

SUBJECT: CEMVN-RG (General Permit) GP-33

DEPARTMENT OF THE ARMY GENERAL PERMIT

GENERAL PERMIT AUTHORIZING MINOR CONSTRUCTION ACTIVITIES FOR COMMERCIAL, INDUSTRIAL, AND INSTITUTIONAL PURPOSES AND THE ASSOCIATED DISCHARGE OF FILL MATERIAL INTO WATERS OF THE UNITED STATES

AUTHORIZATION NO.: MVN-2022-00383-MG (General Permit) GP-33

EFFECTIVE DATE: 1 April 2023

EXPIRATION DATE: 31 March 2028

Under authorization granted by applicable sections of Parts 320 through 332 of Title 33, Code of Federal Regulations, and delegated authority from the Commander, U.S. Army Corps of Engineers, the District Engineer at New Orleans has determined that it is in the public interest to issue a general permit to authorize minor construction activities for commercial, industrial, and institutional purposes and the associated discharge of fill material into waters of the United States occurring within the boundaries of the New Orleans District.

Specific legislation requiring Department of the Army permits for work of this nature:

a. Section 404 of the Clean Water Act (33 USC 1344).

The work and activities specifically intended for authorization under this general permit are the construction of commercial, industrial, and institutional facilities, and the associated drainage, roadway, sanitary, utility infrastructure, and typical amenities such as parking areas and landscaping.

Under this general permit, when the construction of commercial, industrial, and institutional facilities is being proposed for use by the applicant, the activity may not exceed an aggregate loss of **5 acres** of jurisdictional wetlands. Whenever any other nationwide or general permit is used in conjunction with this general permit, the total acreage of jurisdictional wetland loss combined cannot exceed the appropriate threshold. In addition, any activity performed in conjunction with the proposed development that degrades existing jurisdictional project site wetlands without actually incurring a loss of waters of the U.S., such as the removal of native vegetation for

aesthetic purposes, will be counted towards the threshold established for this general permit. Last, a determination will be made as to scope of the proposed activity's impact on jurisdiction of any adjacent wetlands on a case-by-case basis

Prior to written approval from the New Orleans District (CEMVN), each request for work covered by this general permit will be reviewed to determine impacts to the natural and human environment to determine if approval is not contrary to the public interest. A detailed justification of project need and project alternatives considered, including other potential off-site project locations and/or on-site project designs, supporting the applicant's view that the proposed activity represents the least environmentally damaging practicable alternative must be submitted with the application (see Section 3).

This general permit will authorize work in those areas which are located within the boundaries of the U.S. Army Engineer District, New Orleans, but outside the Louisiana Coastal Zone (LCZ), UNLESS the activity is within the LCZ but specifically or partially exempt from coastal use permitting as determined by the Louisiana Department of Natural Resources, Office of Coastal Management (OCM). The map attached to this permit shows the approximate boundaries of the District (attachment 1).

- 1. <u>Inclusions</u>: The following are examples of work that may be eligible under this permit:
 - a. Commercial facilities proposed for use by the applicant such as retail establishments, warehouses, office buildings, etc.
 - b. Industrial facilities proposed for use by the applicant such as manufacturing facilities, industrial storage and/or staging facilities, etc.
 - c. Institutional facilities proposed by the applicant such as schools, municipal centers, non-governmental buildings, etc.
- 2. <u>Exclusions</u>: The following work will <u>not</u> be eligible under this general permit. Applications for this work will be processed in accordance with 33 CFR Part 325.
 - a. Piecemeal development; the proposed activity must be a single and complete project. In addition, the use of this general permit will not be applicable to a "phased" development of a larger project.
 - b. Work subject to authorization under Section 10 of the Rivers and Harbors Act of 3 March 1899 (33 USC 403).
 - c. With the exception to activities required for compliance with GP-33 special conditions h. and i. on pages 6-7, work within the banks of natural drains. For the purposes of this general permit, natural drains are defined as any stream, slough, bayou, creek, etc. that has been formed by natural geomorphic

processes, including those systems which may have been altered by anthropogenic forces. Additionally, a 50-foot avoidance buffer zone shall be extended to all riparian wetlands and floodways, where applicable.

- d. Work within jurisdictional wetland areas that are prone to prolonged inundation (e.g., seasonally flooded bottomland hardwoods and cypress-tupelo swamp).
- e. This general permit will not authorize work within the following areas:
 - (1) Work authorized under GP-33 may not be performed in areas where the activity is likely to result in a "disturbance" to bald eagles. If a bald eagle nest occurs within 660 feet of the proposed project area, then an evaluation must be performed to determine whether the project is likely to disturb nesting bald eagles. That evaluation can be conducted on-line at:

http://www.fws.gov/southeast/birds/Eagle/tamain.html

Applicants are advised to review the National Bald Eagle Management (NBEM) Guidelines for information and recommendations to minimize potential project impacts to bald eagles. A copy of the NBEM Guidelines is available at:

https://www.fws.gov/northeast/EcologicalServices/pdf/NationalBaldEagle ManagementGuidelines.pdf

If you need further assistance, please contact the U.S. Fish and Wildlife Service's Office of Migratory Birds (404) 679-7070.

- (2) Within 1,000 feet of known bird nesting colonies or rookeries.
- (3) No activity that is likely to adversely affect federally listed threatened or endangered species, or a species proposed for such designation, or that is likely to destroy or adversely modify the critical habitat of such species, is authorized under this general permit.
- (4) Within 1,500 feet a levee or flood control facilities constructed or maintained with federal funds, or owned and operated by agencies of state or local governments without the written consent of the appropriate agency or governing body.
- (5) At or within one mile of a site listed or eligible to be listed on the National Register of Historic Places, within one-half mile of a known archaeological site, or within one-half mile of any known cultural resource site, without the written approval or waiver from the State Historic Preservation Officer (SHPO), Tribal Historic Preservation Officer (THPO) or the appropriate authority.

- (6) Work within 300 feet of a Louisiana designated Scenic River without written approval or waiver from the Louisiana Department of Wildlife and Fisheries. A list with description as well as access to mapping of Louisiana Scenic Rivers is available at <u>https://www.wlf.louisiana.gov/page/scenic-rivers-descriptions-and-map</u>. Questions regarding the LDWF Scenic Rivers program can be directed to LDWF staff for assistance if needed. Inquiries can be sent to staff via https://www.wlf.louisiana.gov/page/scenic-rivers.
- (7) Work performed within an existing facility where the existing hard surface or aggregate road system, drainage infrastructure, utilities, etc., are in violation of Section 404 of the Clean Water Act (33 USC 1344).
- 3. Applications for approval for work to be performed under authority of this general permit must include the following (attachment 2):
 - a. Completed application form ENG 4345. Note: for those activities within the LCZ, the Joint Application form must be used, provided it includes OCM's exemption determination. If the proposed activity is not exempt, or is partially exempt by OCM, this GP may not be used, or is limited to the exempt portion of the project, respectively.
 - b. Vicinity Map You may use an existing road map or U.S. Geological Survey topographical map. This map should include:
 - (1) Location of activity site (draw an arrow showing the <u>exact</u> location of the site on the map).
 - (2) Latitude, longitude, and section, township and range.
 - (3) Names, descriptions, and locations of landmarks.
 - (4) Name of and distance to nearest town, community or other identifying locations.
 - (5) Names or numbers of all roads in the vicinity of the site.
 - (6) North arrow.
 - c. The proposed facility layout (if in an existing facility then the location of the areas that have previously been developed), a delineation of wetlands/waters of the U.S., and property boundaries.
 - d. Plan view and cross section (samples attached) of the proposed work which include:

- (1) Principal dimensions of the activity
- (2) Number of cubic yards and source of fill material
- e. A Needs and Alternatives Analysis.
- f. A proposed compensatory mitigation plan for unavoidable wetland impacts. On a case-by-case basis, appropriate and practicable compensatory mitigation will be required for unavoidable adverse impacts which remain after all appropriate and practicable avoidance and/or minimization has been attained. Compensation for unavoidable impacts must be commensurate with the wetland loss. Mitigation requirements will be determined by CEMVN and be consistent with the Compensatory Mitigation Rule.
- 4. No work may be performed under this general permit unless and until:
 - a. The New Orleans District has reviewed the application and has issued a written approval and the permittee has fulfilled all compensatory mitigation requirements (if applicable).
 - b. All required local, state and other federal permits, licenses, authorizations, and certifications are obtained. This includes, but is not limited to:
 - (1) A water quality certification or waiver from the Louisiana Department of Environmental Quality, Office of Environmental Services;
 - (2) A drainage impact analysis certified by a professional engineer and approved by the appropriate local authority, as required, and;
 - (3) A Parish or State-approved individual or central sewage treatment system, as appropriate for the activity proposed under this general permit.

All work authorized by this general permit must be performed in accordance with the applicable standard conditions of ENG Form 1721, Department of the Army Permit (attachment 3), and the following special conditions:

a. The area extent of the clearing, grading, and/or otherwise filling will be limited to the <u>minimum</u> amount necessary to include the commercial, industrial, or institutional facility. A maximum of 5.0 acres of jurisdictional wetland impacts for the proposed facility will be allowed for clearing, grading, and/or otherwise filling of the lot. The remaining unpermitted jurisdictional wetlands on the property will remain in their natural state.

- b. All projects must comply with the Section 404(b)(1) Guidelines (49 CFR 230.10). Appropriate and practicable steps must be taken to minimize potential adverse effects of the discharge on the aquatic ecosystem. Whenever practicable, nonwetland disposal sites must be used.
- c. The permittee shall provide the project manager with this office a **Notification of Completion** within <u>five days</u> of project construction being finalized. Notification shall reference the subject MVN permit #, and may be submitted, preferably by email to the project manager, or alternatively by hard copy mail to: U.S. Army Corps of Engineers, New Orleans District, CEMVN-RG, 7400 Leake Ave., New Orleans, LA 70118-3651.
- d. Many local governing bodies have instituted laws and/or ordinances in order to regulate dredge and/or fill activities in floodplains to assure maintenance of floodwater storage capacity and avoid disruption of drainage patterns that may affect surrounding properties. Your project involves dredging and/or placement of fill; therefore, you must contact the local municipal and/or parish governing body regarding potential impacts to floodplains and compliance of your activities with local floodplain ordinances, regulations or permits.
- e. Work activities and any associated drainage plans and affects associated with the project shall comply with all applicable laws and ordinances administered by local governing bodies, and/or other applicable agency requirements (Parish Government, Police Jury, Drainage Authority, Levee District, etc.). If it is determined that the project is creating unacceptable and unnatural ponding, inundation or flooding conditions on adjacent properties, the permittee will be required to remediate the situation as directed by these governing bodies. Should there be any changes required in the project design, the permittee shall coordinate with this office to obtain a permit amendment and/or review and decision on the plans, prior to commencement of those alterations.
- f. The permittee is responsible for ensuring that all contractors and/or workers associated with project construction and implementation, are equally aware of the authorized plans, conditions, and/or restrictions associated with this approval.
- g. All work shall be done in accordance with the approved plans and shall be confined to the permitted work area(s) represented within the attached drawings. If the project requires modifications to the authorized plan, the permittee shall contact this office to obtain a permit amendment and/or review and decision on the plans, prior to commencement of those alterations.
- h. The permittee shall properly install adequate erosion/siltation control measures around construction areas that require land-based earthwork (i.e., excavation and/or deposition of fill materials, land contouring, machinery rutting, fill maneuvering and redistribution, etc.), to aid in preventing project related sediments, debris and other pollutants from entering adjacent wetlands or

waters. Acceptable measures include but are not limited to the proper use and positioning of temporary silt fences, straw bales, fiber/core logs, wooden barriers, seeding or sodding of exposed soils, or other approved EPA construction site storm-water runoff control and best management practices. Control techniques shall be installed prior to the commencement of earthwork activities and maintained until the project is complete and/or the subject areas are stabilized.

- i. This general permit does not authorize work that could adversely affect adjacent property, including adjacent jurisdictional wetlands or waters. Where roads or driveways are constructed across and/or through jurisdictional wetlands, waterways, sloughs, streams, ditches, laterals, etc., culverts must be installed and maintained to allow for a direct hydrologic surface connection in a typical year between the bisected wetlands or waters. Culverts must be set to the proper elevation and shall be of sufficient size and number relative to the road size and length so as to allow for unencumbered flow between the bisected wetlands or waters.
- j. Permittees must evaluate the effect that the proposed work would have on historic properties listed, or eligible for listing, in the National Register of Historic Places (NRHP) prior to initiation of work. Historic properties include prehistoric and historic archaeological sites, and areas or structures of cultural interest that occur in the permit area. If a known historic property would be encountered, the permittee shall notify CEMVN and shall not conduct any work in the permit area that would affect the property until the requirements of 33 CFR Part 325, Appendix C, and 36 CFR Part 800 have been satisfied. If a previously unknown historic property is encountered during work authorized by this general permit, the permittee shall immediately notify the CEMVN and avoid further impact to the site until the USACE has verified that the requirements of 33 CFR Part 325, Appendix C, and 36 CFR Part 800 have been satisfied.
- k. If abandoned cemeteries, unmarked graves, or human remains are discovered during the permitted activity, the permittee will stop work immediately and comply with the Louisiana Unmarked Human Burial Sites Preservation Act (La. R.S. 8:671 et seq.). The permittee will notify local law enforcement, the District Commander, and the Louisiana Division of Archaeology (LDOA), within the Louisiana Department of Culture, Recreation and Tourism, Office of Cultural Development, by telephone at 225-342-8170 to assess the nature and age of the human skeletal remains within twenty-four (24) hours of the discovery of unmarked human remains and will accompany local law enforcement personnel during all field investigations. If the appropriate local law enforcement official determines that the remains are not a crime scene, and the remains are more than 50 years old, LDOA has jurisdiction over the remains. In no instance will human remains be removed from the discovery site until jurisdiction is established. In cases where the LDOA assumes jurisdiction and the remains are determined to be American Indian, LDOA will consult with Tribes, the District Commander, and the permittee to determine the appropriate course of action.

- I. Permittees that discover any previously unknown historic, cultural, or archeological remains and artifacts while accomplishing the permitted activity must immediately notify the District Commander, halt all construction activity at the location of discovery, and avoid construction activities within a fifty (50) foot buffer zone of the location of discovery until the required coordination has been completed. The District Commander will initiate the Federal, Tribal, and state coordination required to determine if the items or remains warrant a recovery effort or if the site is eligible for listing in the National Register of Historic Places.
- m. The District Commander retains discretionary authority to require applicants to obtain an individual permit when determined that the public interest will best be served by doing so.
- n. The District Commander may include additional conditions to this general permit at any time and as necessary to protect the public interest.
- This general permit may be suspended in whole or part and/or revoked if the District Commander determines such action is necessary to protect the public interest.
- p. Additional public notice will be given to advise the interested public of major revisions to the general permit or of its suspension or revocation.
- q. That all activities identified and authorized herein shall be consistent with the terms and conditions of this general permit; and that any activities not specifically identified and authorized herein shall constitute a violation of the terms and conditions of this general permit which may result in the modification, suspension, or revocation of the authorization granted to the permittee, in whole or in part, as set forth more specifically in General Condition t., and in the institution of such legal proceedings as the United States Government may consider appropriate, whether or not this general permit has been previously modified, suspended, or revoked in whole or in part.
- r. That all activities authorized herein shall be at all times consistent with applicable water quality standards and best management practices established pursuant to the Clean Water Act of 1972 (PL 92-500: 86 Stat. 816) and pursuant to applicable state and local laws.
- s. That the permittee agrees to make every reasonable effort to perform the work authorized herein in a manner so as to minimize any adverse impact on fish, wildlife, special aquatic sites, and natural environmental values.
- t. That the permittee shall permit the District Commander or his authorized representative(s) or designee(s) to make periodic inspections of the project

site(s) and disposal site(s), if different from the project site(s), at any time deemed necessary in order to assure that the activity being performed under authority of this general permit is in accordance with the terms and conditions prescribed herein.

- u. That the general permit does not convey any property rights, either in real estate or material, or any exclusive privileges; and that it does not authorize any injury to property or invasion of rights or any infringement of federal, state, or local laws or regulations nor does it obviate the requirement to obtain state or local approval required by law for the activity authorized herein.
- v. That any individual authorization granted under this general permit may be either modified, suspended, or revoked in whole or in part if the Secretary of the Army or his authorized representative determines that there has been a violation of any of the terms or conditions of this general permit or that such action would otherwise be in the public interest.
- w. That in issuing authorization under this general permit, the federal government will rely upon information and data supplied by the applicant. If subsequent to the issuance of an authorization such information and data prove to be false, incomplete, or inaccurate, the general permit authorization may be modified, suspended, or revoked, in whole or in part.
- x. That any modification, suspension or revocation of this general permit or any individual authorization granted under this general permit will not be the basis for any claim for damages against the United States.
- y. That this general permit cannot be used for piecemeal fill activities or other piecemeal work, nor is this general permit valid for any activity that is part of an overall project for which the Corps has determined that an individual permit is required.
- z. The permittee shall assure that all material used during construction shall be pollutant free in accordance with the EPA Guidelines for Discharge of Dredged or Fill Material, found in 40 CFR 230. The material may be obtained offsite or from site preparation. Offsite material shall not be obtained from wetlands or from other areas that may adversely affect adjacent wetlands. Any excess material shall be placed in an upland area and properly contained or stabilized to prevent entry into adjacent wetlands or other waters.
- aa. Individual approvals granted under this general permit allows 5 years from the date of approval letter to complete the project.

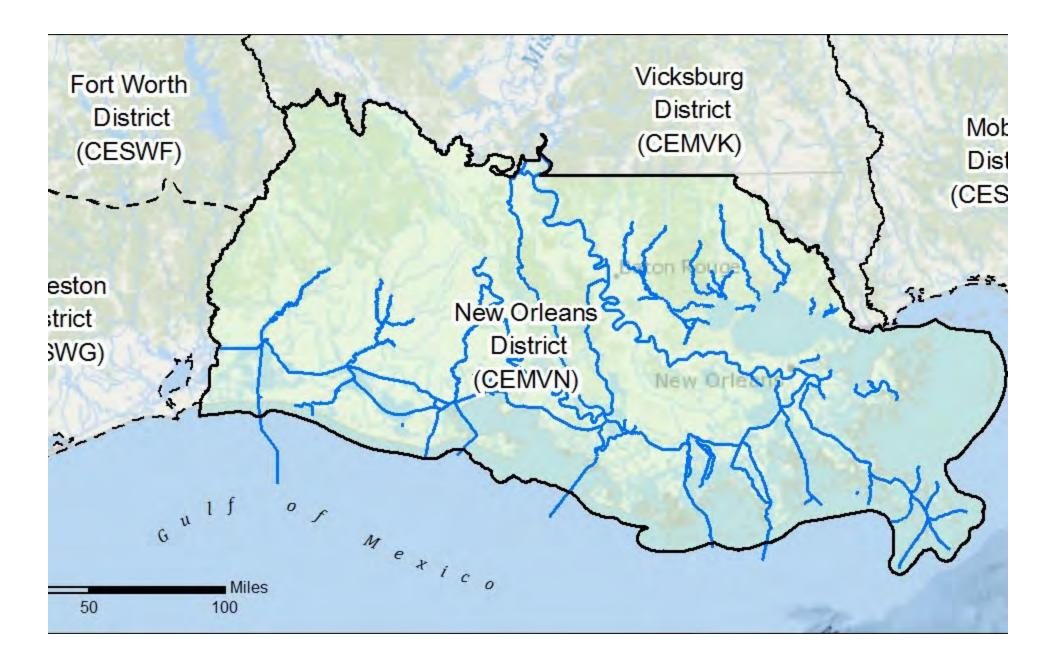
All references to "Permittee" in ENG Form 1721 shall, for purposes of this general permit, be understood to refer to the person, family, agency or group performing work authorized by this permit.

BY THE AUTHORITY OF THE SECRETARY OF THE ARMY:

Martin S. Mayer Chief, Regulatory Division

Attachments

- 1. District Boundary Map and Coastal Zone Boundary Map
- 2. Sample Application and Drawings
- 3. ENG FORM 1721





GENERAL PERMIT (GP-33) ATTACHMENT 2

U.S. Army Corps of Engineers (USACE)

APPLICATION FOR DEPARTMENT OF THE ARMY PERMIT

33 CFR 325. The proponent agency is CECW-CO-R.

2. FIELD OFFICE CODE

1. APPLICATION NO.

The public reporting burden for this collection of information, OMB Control Number 0710-0003, is estimated to average 11 hours per response, including the time for reviewing instructions, searching existing data sources, gathering and maintaining the data needed, and completing and reviewing the collection of information. Send comments regarding the burden estimate or burden reduction suggestions to the Department of Defense, Washington Headquarters Services, at <u>whs.mc-alex.esd.mbx.dd-dod-information-collections@mail.mil</u>. Respondents should be aware that notwithstanding any other provision of law, no person shall be subject to any penalty for failing to comply with a collection of information if it does not display a currently valid OMB control number. PLEASE DO NOT RETURN YOUR APPLICATION TO THE ABOVE EMAIL.

PRIVACY ACT STATEMENT

Authorities: Rivers and Harbors Act, Section 10, 33 USC 403; Clean Water Act, Section 404, 33 USC 1344; Marine Protection, Research, and Sanctuaries Act, Section 103, 33 USC 1413; Regulatory Programs of the Corps of Engineers; Final Rule 33 CFR 320-332. Principal Purpose: Information provided on this form will be used in evaluating the application for a permit. Routine Uses: This information may be shared with the Department of Justice and other federal, state, and local government agencies, and the public and may be made available as part of a public notice as required by Federal law. Submission of requested information is voluntary, however, if information is not provided the permit application cannot be evaluated nor can a permit be issued. One set of original drawings or good reproducible copies which show the location and character of the proposed activity must be attached to this application (see sample drawings and/or instructions) and be submitted to the District Engineer having jurisdiction over the location of the proposed activity. An application that is not completed in full will be returned. System of Record Notice (SORN). The information received is entered into our permit tracking database and a SORN has been completed (SORN #A1145b) and may be accessed at the following website: http://dpcld.defense.gov/Privacy/SORNsIndex/DOD-wide-SORN-Article-View/Article/570115/a1145b-ce.aspx

(ITEMS 1 THRU 4 TO BE FILLED BY THE CORPS)

		(171	EMS BELOW TO B	E FILLED BY AP	PLICANT)	1		
5. APPLICANT'S NAME				8. AUTHORIZED AGENT'S NAME AND TITLE (agent is not required)				
First -	Middle -	Last -		First -	Middle -	Last		
Company -				Company -				
E-mail Address -				E-mail Addres	s -			
6. APPLICANT'S ADD	RESS:			9. AGENT'S ADDRESS:				
Address-				Address-				
City -	State -	Zip -	Country -	City -	State -	Zip -	Country -	
7. APPLICANT'S PHONE NOs. w/AREA CODE				10. AGENTS PHONE NOs. w/AREA CODE				
a. Residence	b. Business	c. F	ax	a. Residence	b. Business	s c	. Fax	
supplemental infor	mation in support of this		ication.	CANT	DATE			
	N	AME, LOCA	TION, AND DESC	RIPTION OF PRO	JECT OR ACTIVITY			
12. PROJECT NAME	OR TITLE (see instructi	ons)						
13. NAME OF WATERBODY, IF KNOWN (if applicable)			14. PROJECT	STREET ADDRESS (if	applicable)			
				Address				
15. LOCATION OF PR	OJECT						_	
Latitude: ∘N	Longi	tude: ∘W		City -	St	ate-	Zip-	
16. OTHER LOCATIO	N DESCRIPTIONS, IF	KNOWN (se	e instructions)					
State Tax Parcel ID			Municipality					
Section -	Township -	- 		Range	e -			
ENG FORM 4345,	FEB 2019		PREVIOUS I	EDITIONS ARE O	BSOLETE.		Page 1 of 3	

3. DATE RECEIVED 4. DATE APPLICATION COMPLETE

18. Nature of Activity (Description of project, include all features)

19. Project Purpose (Describe the reason or purpose of the project, see instructions)

USE BLOCKS 20-23 IF DREDGED AND/OR FILL MATERIAL IS TO BE DISCHARGED

20. Reason(s) for Discharge

21. Type(s) of Material Being Discharged and the Amount of Each Type in Cubic Yards:

Type Amount in Cubic Yards Type Amount in Cubic Yards

Type Amount in Cubic Yards

22. Surface Area in Acres of Wetlands or Other Waters Filled (see instructions)

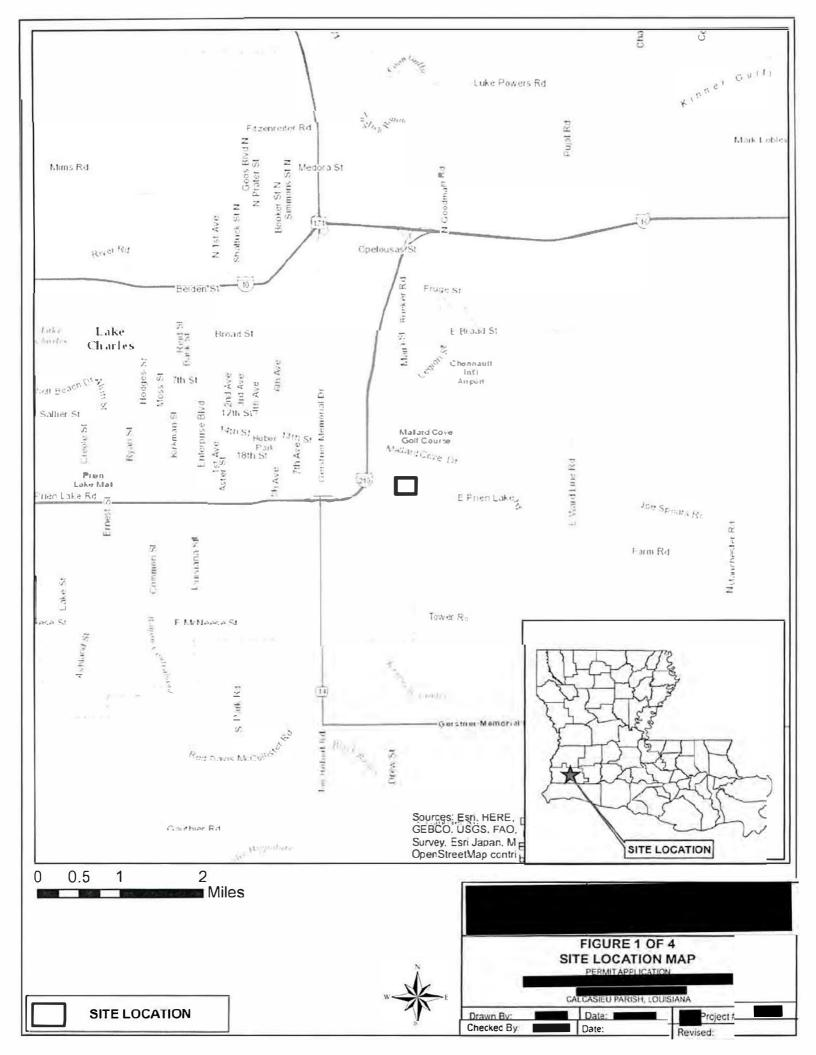
Acres

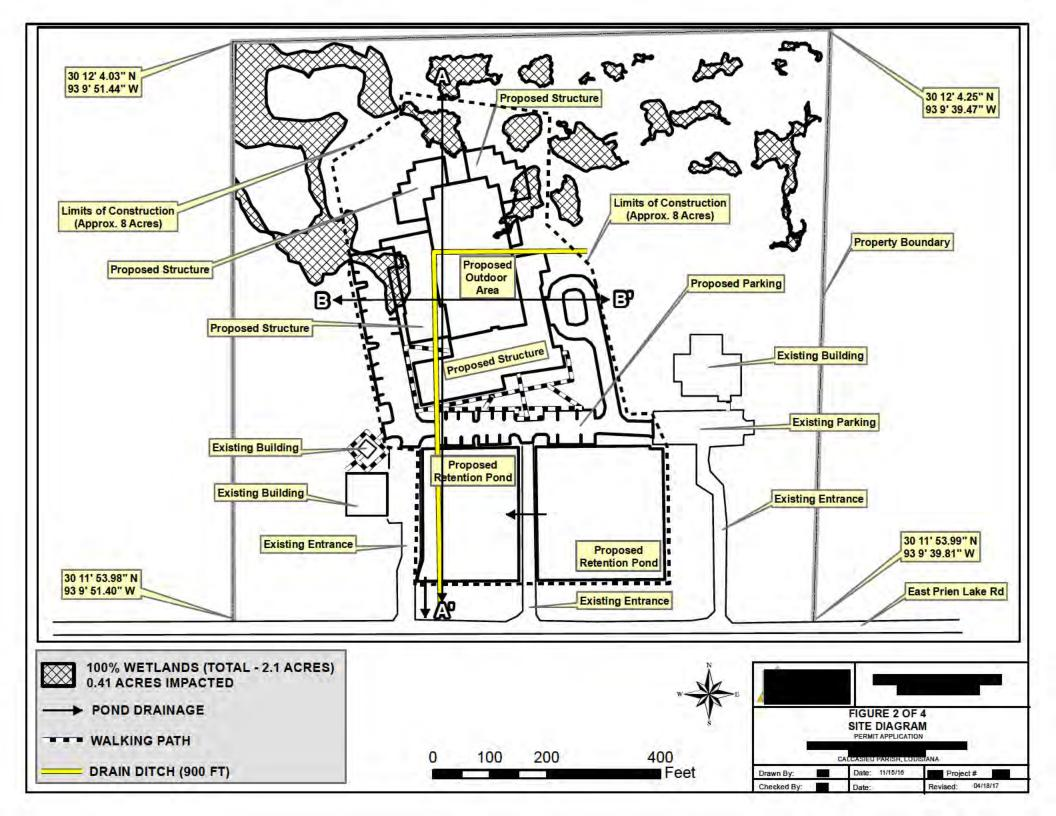
or

Linear Feet

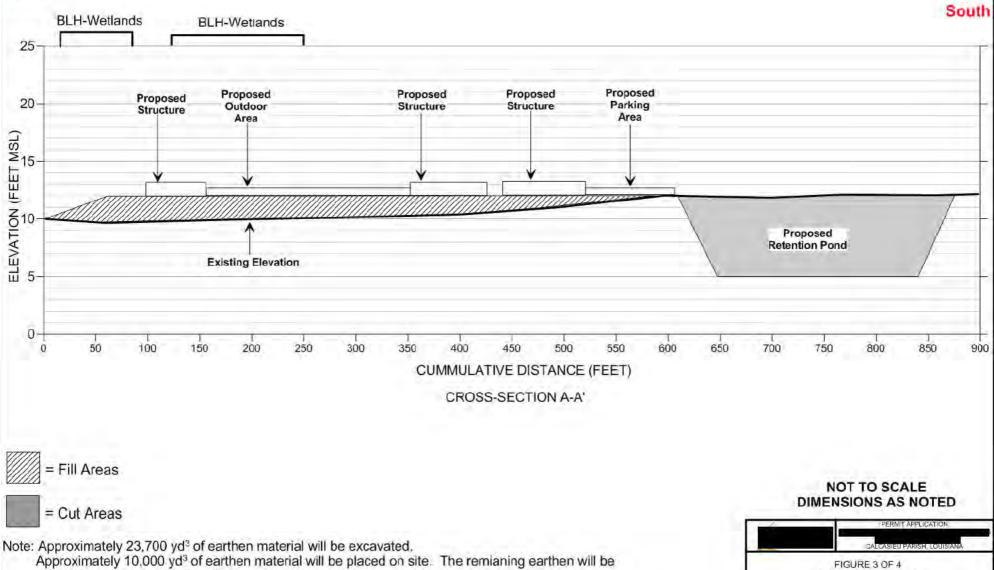
23. Description of Avoidance, Minimization, and Compensation (see instructions)

25. Addresses of Adjoining Property Owners, Lassees, Etc., Whose Property Adjoins the Waterbody of more free centerentered here prevented to explore entered entered entered or entered entered entered or entered	24. Is Any Portion of the Work Already Complete? Yes No IF YES, DESCRIBE THE COMPLETED WORK								
a. Address- City - State - Zip - b. Address- City - State - Zip - c. Address- City - State - Zip - d. Address- City - Zip - d. Address- City - State - Zip - d. Address- City - Zip - 2000 - Date Approved in This Application. AGENCY TYPE APPROVAL* DENTIFICATION DATE APPLIED DATE APPROVED DATE DENIED d. Address - d. Address - d. Address - d. Address - City - Date Application is breatly made for permits or address - City - SignATURE OF APPLICANT DATE SignATURE OF AGENT DATE SIGNATURE OF APPLICANT DATE SignATURE OF AGENT DATE Application of an adding as the duity authorized agent if the statement in block 11 has been filled out and signed. SIGNATURE OF APPLICANT DATE SignATURE OF AGENT DATE Application of an adding as the duity authorized agent of the Signated by the person who designes to undertake the proposed activity (applicant) or it may be signed by a du									
a. Address- City- Address- City- Address- City- State - Zip- Address- City- A									
a. Address- City- Address- City- Address- City- State - Zip- Address- City- A									
a. Address- City- Address- City- Address- City- State - Zip- Address- City- A									
a. Address- City- Address- City- Address- City- State - Zip- Address- City- A									
a. Address- City - State - Zip - b. Address- City - State - Zip - c. Address- City - State - Zip - d. Address- City - Zip - d. Address- City - State - Zip - d. Address- City - Zip - 2000 - Date Approved in This Application. AGENCY TYPE APPROVAL* DENTIFICATION DATE APPLIED DATE APPROVED DATE DENIED d. Address - d. Address - d. Address - d. Address - City - Date Application is breatly made for permits or address - City - SignATURE OF APPLICANT DATE SignATURE OF AGENT DATE SIGNATURE OF APPLICANT DATE SignATURE OF AGENT DATE Application of an adding as the duity authorized agent if the statement in block 11 has been filled out and signed. SIGNATURE OF APPLICANT DATE SignATURE OF AGENT DATE Application of an adding as the duity authorized agent of the Signated by the person who designes to undertake the proposed activity (applicant) or it may be signed by a du									
a. Address- City - State - Zip - b. Address- City - State - Zip - c. Address- City - State - Zip - d. Address- City - Zip - d. Address- City - State - Zip - d. Address- City - Zip - 2000 - Date Approved in This Application. AGENCY TYPE APPROVAL* DENTIFICATION DATE APPLIED DATE APPROVED DATE DENIED d. Address - d. Address - d. Address - d. Address - City - Date Application is breatly made for permits or address - City - SignATURE OF APPLICANT DATE SignATURE OF AGENT DATE SIGNATURE OF APPLICANT DATE SignATURE OF AGENT DATE Application of an adding as the duity authorized agent if the statement in block 11 has been filled out and signed. SIGNATURE OF APPLICANT DATE SignATURE OF AGENT DATE Application of an adding as the duity authorized agent of the Signated by the person who designes to undertake the proposed activity (applicant) or it may be signed by a du									
City - State - Zip - b. Address- Zip -	25. Addresses of Adjoining	ng Property Owners, Lessee	s, Etc., Whose Property A	djoins the Waterbody (if mor	e than can be entered here, please a	ttach a supplemental list).			
b. Address- City - State - Zip - c. Address- City - State - Zip - d. Address - Zip - d. Addres	a. Address-								
City- State - Zip - c. Address- Zip - City - State - Zip - d. Address- City - State - Zip - c. Address- City - State - Zip - c. Address- City - State - Zip - c. Address- Zip - Zip - Zip - City - State - Zip - Zip - 26. List of Other Certificates or Approvals/Denials received from other Federal, State, or Local Agencies for Work Described in This Application. DATE DENIED DATE APPROVED DATE DENIED AGENCY TYPE APPROVAL* IDENTIFICATION NUMBER DATE APPLIED DATE APPROVED DATE DENIED '' Would include but is not restricted to zoning, building, and flood plain permits	City -		State -		Zip -				
City - State - Zip - c. Address- City - State - Zip - d. Address- City - State - Zip - d. Address- City - State - Zip - c. Address- City - State - Zip - c. Address- City - State - Zip - c. Address- City - State - Zip - 26. List of Other Certificates or Approvals/Denials received from other Federal, State, or Local Agencies for Work Described in This Application. DATE DENIED DATE DENIED AGENCY TYPE APPROVAL* IDENTIFICATION DATE APPLIED DATE APPROVED DATE DENIED '' Would include but is not restricted to zoning, building, and flood plain permits									
c. Address- City - State - Zip - d. Address- City - State - Zip - e. Address- City - State - Zip - e. Address- City - State - Zip - 26. List of Other Certificates or Approvals/Denials received from other Federal, State, or Local Agencies for Work Described in This Application. AGENCY TYPE APPROVAL* DESCRIPTIFICATION NUMBER DATE APPLIED DATE APPROVED DATE DENIED CITY - TYPE APPROVAL* DESCRIPTIFICATION NUMBER DATE APPLIED DATE APPROVED DATE DENIED CITY - State - Zip - 26. List of Other Certificates or Approvals/Denials received from other Federal, State, or Local Agencies for Work Described in This Application. AGENCY TYPE APPROVAL* DESCRIPTIFICATION NUMBER DATE APPLIED DATE APPROVED DATE DENIED CITY - State - Zip - 27. Application is hereby made for permit or permits to authorize the work described in this application. I certify that this information in this application is complete and accurate. I further certify that I possess the authority to undertake the work described herein or am acting as the duly authorized agent of the application. CITY - DATE SIGNATURE OF AGENT DATE SIGNATURE OF APPLICANT DATE SIGNATURE OF AGENT DATE The Application must be signed by the person who desires to undertake the proposed activity (applicant) or it may be signed by a duly authorized agent if the statement in block 11 has been filled out and signed. 18 U.S.C. Section 1001 provides that: Whoever, in any manner within the jurisdiction of any department or agency of the United States Knowingly and willfully false, conceals, or covers up any trick, scheme, or disguises a material fact or makes any false, fictilious or fraudulen	b. Address-								
City- State - Zip - d. Address- City - State - Zip - e. Address- City - State - Zip - e. Address- City - State - Zip - 26. List of Other Certificates or Approvals/Deniatis received from other Federal, State, or Local Agencies for Work Described in This Application. IDENTIFICATION DATE APPLIED DATE APPROVED DATE DENIED AGENCY TYPE APPROVAL* IDENTIFICATION DATE APPLIED DATE APPROVED DATE DENIED	City -		State -		Zip -				
City- State - Zip - d. Address- City - State - Zip - e. Address- City - State - Zip - e. Address- City - State - Zip - 26. List of Other Certificates or Approvals/Deniatis received from other Federal, State, or Local Agencies for Work Described in This Application. DATE DENIED AGENCY TYPE APPROVAL* IDENTIFICATION NUMBER DATE APPLIED DATE APPROVED DATE DENIED									
d. Address- City - State - Zip - e. Address- City - State - Zip - e. Address- City - State - Zip - 26. List of Other Certificates or Approvals/Denials received from other Federal, State, or Local Agencies for Work Described in This Application. AGENCY TYPE APPROVAL* IDENTIFICATION DATE APPLIED DATE APPROVED DATE DENIED AGENCY TYPE APPROVAL* IDENTIFICATION DATE APPLIED DATE APPROVED DATE DENIED	c. Address-								
City - State - Zip - e. Address- City - State - Zip - 26. List of Other Certificates or Approvals/Denials received from other Federal, State, or Local Agencies for Work Described in This Application. AGENCY TYPE APPROVAL* IDENTIFICATION NUMBER DATE APPLIED DATE APPROVED DATE DENIED AGENCY TYPE APPROVAL* IDENTIFICATION NUMBER DATE APPLIED DATE APPROVED DATE DENIED	City -		State -		Zip -				
City - State - Zip - e. Address- City - State - Zip - 26. List of Other Certificates or Approvals/Denials received from other Federal, State, or Local Agencies for Work Described in This Application. AGENCY TYPE APPROVAL* IDENTIFICATION NUMBER DATE APPLIED DATE APPROVED DATE DENIED AGENCY TYPE APPROVAL* IDENTIFICATION NUMBER DATE APPLIED DATE APPROVED DATE DENIED	d Addross								
e. Address- City - State - Zip - 26. List of Other Certificates or Approvals/Denials received from other Federal, State, or Local Agencies for Work Described in This Application. AGENCY TYPE APPROVAL* IDENTIFICATION NUMBER DATE APPLIED DATE APPROVED DATE DENIED DATE APPROVED DATE DENIED * Would include but is not restricted to zoning, building, and flood plain permits 27. Application is hereby made for permit or permits to authorize the work described in this application. I certify that this information in this application is complete and accurate. I further certify that I possess the authority to undertake the work described herein or am acting as the duly authorized agent of the applicant. SIGNATURE OF APPLICANT DATE SIGNATURE OF APPLICANT DATE SIGNATURE OF AGENT DATE SIGNATURE OF AGENT DATE SIGNATURE OF AGENT DATE SIGNATURE OF AGENT DATE SIGNATURE OF APPLICANT DATE SIGNATURE OF AGENT DATE SIGNATURE OF APPLICANT The Application must be signed by the person who desires to undertake the proposed activity (applicant) or it may be signed by a duly authorized agent if the statement in block 11 has been filled out and signed. SIGNATURE OF Application or any department or agency of the United States Knowingly and willfully falsifies, conceals, or covers up any trick, scheme, or disguises a material fact or makes any false, fictitious or fraudulen	a. Address-								
City - State - Zip - 26. List of Other Certificates or Approvals/Denials received from other Federal, State, or Local Agencies for Work Described in This Application. AGENCY TYPE APPROVAL* IDENTIFICATION NUMBER DATE APPLIED DATE APPROVED DATE DENIED	City -		State -		Zip -				
City - State - Zip - 26. List of Other Certificates or Approvals/Denials received from other Federal, State, or Local Agencies for Work Described in This Application. AGENCY TYPE APPROVAL* IDENTIFICATION NUMBER DATE APPLIED DATE APPROVED DATE DENIED									
26. List of Other Certificates or Approvals/Denials received from other Federal, State, or Local Agencies for Work Described in This Application. AGENCY TYPE APPROVAL* IDENTIFICATION NUMBER DATE APPLIED DATE APPROVED DATE DENIED * Would include but is not restricted to zoning, building, and flood plain permits	e. Address-								
AGENCY TYPE APPROVAL* IDENTIFICATION NUMBER DATE APPLIED DATE APPROVED DATE DENIED AGENCY TYPE APPROVAL* IDENTIFICATION NUMBER DATE APPLIED DATE APPROVED DATE DENIED Image: Stress of the	City -		State -		Zip -				
AGENCY TYPE APPROVAL NUMBER DATE APPLIED DATE APPROVED DATE DENIED MUMBER DATE APPROVED DATE APPROVED DATE DENIED MUMBER DATE APPLIED DATE APPROVED DATE DENIED * Would include but is not restricted to zoning, building, and flood plain permits	26. List of Other Certifica	tes or Approvals/Denials rec	eived from other Federal,	State, or Local Agencies fo	r Work Described in This Ap	plication.			
Would include but is not restricted to zoning, building, and flood plain permits Would include but is not restricted to zoning, building, and flood plain permits Signature of permit or permits to authorize the work described in this application. I certify that this information in this application is complete and accurate. I further certify that I possess the authority to undertake the work described herein or am acting as the duly authorized agent of the applicant. SIGNATURE OF APPLICANT DATE SIGNATURE OF AGENT DATE The Application must be signed by the person who desires to undertake the proposed activity (applicant) or it may be signed by a duly authorized agent if the statement in block 11 has been filled out and signed. 18 U.S.C. Section 1001 provides that: Whoever, in any manner within the jurisdiction of any department or agency of the United States knowingly and willfully falsifies, conceals, or covers up any trick, scheme, or disguises a material fact or makes any false, fictitious or fraudulen	AGENCY	TYPE APPROVAL*		DATE APPLIED	DATE APPROVED	DATE DENIED			
 27. Application is hereby made for permit or permits to authorize the work described in this application. I certify that this information in this application is complete and accurate. I further certify that I possess the authority to undertake the work described herein or am acting as the duly authorized agent of the applicant. SIGNATURE OF APPLICANT DATE OF APPLICANT DATE SIGNATURE OF AGENT DATE The Application must be signed by the person who desires to undertake the proposed activity (applicant) or it may be signed by a duly authorized agent if the statement in block 11 has been filled out and signed. 18 U.S.C. Section 1001 provides that: Whoever, in any manner within the jurisdiction of any department or agency of the United States knowingly and willfully falsifies, conceals, or covers up any trick, scheme, or disguises a material fact or makes any false, fictitious or fraudulen 			NONDER						
 27. Application is hereby made for permit or permits to authorize the work described in this application. I certify that this information in this application is complete and accurate. I further certify that I possess the authority to undertake the work described herein or am acting as the duly authorized agent of the applicant. SIGNATURE OF APPLICANT DATE OF APPLICANT DATE SIGNATURE OF AGENT DATE The Application must be signed by the person who desires to undertake the proposed activity (applicant) or it may be signed by a duly authorized agent if the statement in block 11 has been filled out and signed. 18 U.S.C. Section 1001 provides that: Whoever, in any manner within the jurisdiction of any department or agency of the United States knowingly and willfully falsifies, conceals, or covers up any trick, scheme, or disguises a material fact or makes any false, fictitious or fraudulen 		· ·							
 27. Application is hereby made for permit or permits to authorize the work described in this application. I certify that this information in this application is complete and accurate. I further certify that I possess the authority to undertake the work described herein or am acting as the duly authorized agent of the applicant. SIGNATURE OF APPLICANT DATE OF APPLICANT DATE SIGNATURE OF AGENT DATE The Application must be signed by the person who desires to undertake the proposed activity (applicant) or it may be signed by a duly authorized agent if the statement in block 11 has been filled out and signed. 18 U.S.C. Section 1001 provides that: Whoever, in any manner within the jurisdiction of any department or agency of the United States knowingly and willfully falsifies, conceals, or covers up any trick, scheme, or disguises a material fact or makes any false, fictitious or fraudulen 									
 27. Application is hereby made for permit or permits to authorize the work described in this application. I certify that this information in this application is complete and accurate. I further certify that I possess the authority to undertake the work described herein or am acting as the duly authorized agent of the applicant. SIGNATURE OF APPLICANT DATE OF APPLICANT DATE SIGNATURE OF AGENT DATE The Application must be signed by the person who desires to undertake the proposed activity (applicant) or it may be signed by a duly authorized agent if the statement in block 11 has been filled out and signed. 18 U.S.C. Section 1001 provides that: Whoever, in any manner within the jurisdiction of any department or agency of the United States knowingly and willfully falsifies, conceals, or covers up any trick, scheme, or disguises a material fact or makes any false, fictitious or fraudulen 									
 27. Application is hereby made for permit or permits to authorize the work described in this application. I certify that this information in this application is complete and accurate. I further certify that I possess the authority to undertake the work described herein or am acting as the duly authorized agent of the applicant. SIGNATURE OF APPLICANT DATE OF APPLICANT DATE SIGNATURE OF AGENT DATE The Application must be signed by the person who desires to undertake the proposed activity (applicant) or it may be signed by a duly authorized agent if the statement in block 11 has been filled out and signed. 18 U.S.C. Section 1001 provides that: Whoever, in any manner within the jurisdiction of any department or agency of the United States knowingly and willfully falsifies, conceals, or covers up any trick, scheme, or disguises a material fact or makes any false, fictitious or fraudulen 									
 27. Application is hereby made for permit or permits to authorize the work described in this application. I certify that this information in this application is complete and accurate. I further certify that I possess the authority to undertake the work described herein or am acting as the duly authorized agent of the applicant. <u>SIGNATURE OF APPLICANT</u> <u>DATE</u> <u>SIGNATURE OF AGENT</u> <u>DATE</u> The Application must be signed by the person who desires to undertake the proposed activity (applicant) or it may be signed by a duly authorized agent if the statement in block 11 has been filled out and signed. 18 U.S.C. Section 1001 provides that: Whoever, in any manner within the jurisdiction of any department or agency of the United States knowingly and willfully falsifies, conceals, or covers up any trick, scheme, or disguises a material fact or makes any false, fictitious or fraudulen 	* Would include but is not	t restricted to zoning, building	. and flood plain permits						
applicant.	27. Application is hereby	made for permit or permits to	o authorize the work descr						
The Application must be signed by the person who desires to undertake the proposed activity (applicant) or it may be signed by a duly authorized agent if the statement in block 11 has been filled out and signed. 18 U.S.C. Section 1001 provides that: Whoever, in any manner within the jurisdiction of any department or agency of the United States knowingly and willfully falsifies, conceals, or covers up any trick, scheme, or disguises a material fact or makes any false, fictitious or fraudulen		further certify that I possess	the authority to undertake	the work described herein	or am acting as the duly au	thorized agent of the			
The Application must be signed by the person who desires to undertake the proposed activity (applicant) or it may be signed by a duly authorized agent if the statement in block 11 has been filled out and signed. 18 U.S.C. Section 1001 provides that: Whoever, in any manner within the jurisdiction of any department or agency of the United States knowingly and willfully falsifies, conceals, or covers up any trick, scheme, or disguises a material fact or makes any false, fictitious or fraudulen									
authorized agent if the statement in block 11 has been filled out and signed. 18 U.S.C. Section 1001 provides that: Whoever, in any manner within the jurisdiction of any department or agency of the United States knowingly and willfully falsifies, conceals, or covers up any trick, scheme, or disguises a material fact or makes any false, fictitious or fraudulen									
knowingly and willfully falsifies, conceals, or covers up any trick, scheme, or disguises a material fact or makes any false, fictitious or fraudulen					applicant, or it may be sig	gried by a duly			
knowingly and willfully falsifies, conceals, or covers up any trick, scheme, or disguises a material fact or makes any false, fictitious or fraudulen	18 U.S.C. Section 100	1 provides that: Whoever.	in any manner within t	he jurisdiction of any de	partment or agency of the	e United States			
	knowingly and willfully	falsifies, conceals, or cov	ers up any trick, schem	e, or disguises a materi	al fact or makes any false	e, fictitious or fraudulent			
statements or representations or makes or uses any false writing or document knowing same to contain any false, fictitious or fraudulent statements or entry, shall be fined not more than \$10,000 or imprisoned not more than five years or both.				-	-	ous or traudulent			
	The Application must b authorized agent if the 18 U.S.C. Section 100 knowingly and willfully	be signed by the person w statement in block 11 has 1 provides that: Whoever, falsifies, conceals, or cov	ho desires to undertake s been filled out and sig in any manner within t ers up any trick, schem	e the proposed activity (ned. ne jurisdiction of any de e, or disguises a materi	applicant) or it may be sig partment or agency of the al fact or makes any false	gned by a duly e United States e, fictitious or fraudulent			





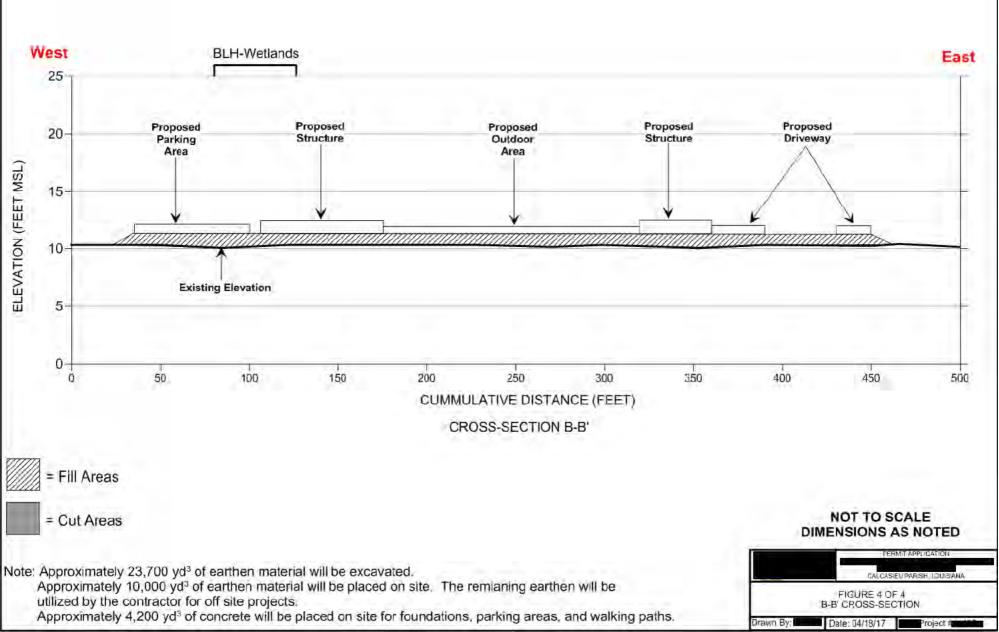




utilized by the contractor for off site projects.

Approximately 4,200 yd³ of concrete will be placed on site for foundations, parking areas, and walking paths.

FIGURE 3 OF 4 A-A' CROSS-SECTION Drawn By: Date: 04/18/17



GENERAL PERMIT (GP-33) ATTACHMENT 3

DEPARTMENT OF THE ARMY PERMIT

Permittee

Permittee No.

Issuing Office

NOTE: The term "you" and its derivatives, as used in this permit, means the permittee or any future transferee. The term "this office" refers to the appropriate district or division office of the Corps of Engineers having jurisdiction over the permitted activity or the appropriate official of that office acting under the authority of the commanding officer.

You are authorized to perform work in accordance with the terms and conditions specified below.

Project Description:

Project Location:

Permit Conditions:

General Conditions:

1. The time limit for completing the work authorized ends on ______. If you find that you need more time to complete the authorized activity, submit your request for a time extension to this office for consideration at least one month before the above date is reached.

2. You must maintain the activity authorized by this permit in good condition and in conformance with the terms and conditions of this permit. You are not relieved of this requirement if you abandon the permitted activity, although you may make a good faith transfer to a third party in compliance with General Condition 4 below. Should you wish to cease to maintain the authorized activity or should you desire to abandon it without a good faith transfer, you must obtain a modification of this permit from this office, which may require restoration of the area.

3. If you discover any previously unknown historic or archeological remains while accomplishing the activity authorized by this permit, you must immediately notify this office of what you have found. We will initiate the Federal and state coordination required to determine if the remains warrant a recovery effort of if the site is eligible for listing in the National Register of Historic Places.

EDITION OF SEP 82 IS OBSOLETE. (33 CFR 325 (Appendix A)) (Proponent CECW-OR)

4. If you sell the property associated with this permit, you must obtain the signature of the new owner in the space provided and forward a copy of the permit to this office to validate the transfer of this authorization.

5. If a conditioned water quality certification has been issued for your project, you must comply with the conditions specified in the certification as special conditions to this permit. For your convenience, a copy of the certification is attached if it contains such conditions.

6. You must allow representatives from this office to inspect the authorized activity at any time deemed necessary to ensure that it is being or has been accomplished in accordance with the terms and conditions of your permit.

Special Conditions:

Further Information:

- 1. Congressional Authorities: You have been authorized to undertake the activity described above pursuant to:
- () Section 10 of the Rivers and Harbors Act of 1899 (33 U.S.C. 403).
- () Section 404 of the Clean Water Act (33 U.S.C. 1344).
- () Section 103 of the Marine Protection, Research and Sanctuaries Act of 1972 (33 U.S.C. 1413)

2. Limits of the authorization.

- a. This permit does not obviate the need to obtain other Federal, state, or local authorizations required by law.
- b. This permit does not grant any property rights or exclusive privileges.
- c. This permit does not authorize any injury to the property or rights of others.
- d. This permit does not authorize interference with any existing or proposed Federal project.

3. Limits of Federal Liability. In issuing this permit, the Federal Government does not assume any liability for the following:

a. Damages to the permitted project or uses thereof as a result of other permitted or unpermitted activities or from natural causes.
 b. Damages to the permitted project or uses thereof as a result of current or future activities undertaken by or behalf of the United States in the public interest.

c. Damages to persons, property, or to other permitted or unpermitted activities or structures caused by the activity authorized by this permit.

d. Design or construction deficiencies associated with the permitted work.

e. Damage claims associated with any future modification, suspension, or revocation of this permit.

4. Reliance on Applicant's Data: The determination of this office that issuance of this permit is not contrary to the public interest was made in reliance on the information you provided.

5. Reevaluation of Permit Decision. This office may reevaluate its decision on this permit at any time the circumstances warrant. Circumstances that could require a reevaluation include, but are limited to, the following:

a. You fail to comply with the terms and conditions of this permit.

b. The information provided by you in support of your permit application proves to have been false, incomplete, or inaccurate (See 4 above).

c. Significant new information surfaces which this office did not consider in reaching the original public interest decision.

Such a reevaluation may result in a determination that is appropriate to use the suspension, modification, and revocation procedures contained in 33 CFR 325.7 or enforcement procedures such as those contained in 33 CFR 326.4 and 326.5. The referenced enforcement procedures provide for the issuance of an administrative order requiring you to comply with the terms and conditions of your permit and for the initiation of legal action where appropriate. You will be required to pay for any corrective measures ordered by this office, and if you fail to comply with such directive, this office may in certain situations (such as those specified in 33 CFR 209.170) accomplish the corrective measures by contract or otherwise and bill you for the cost.

6. Extensions. General condition 1 establishes a time limit for the completion of the activity authorized by this permit. Unless there are circumstances requiring either a prompt completion of the authorized activity or a reevaluation of the public interest decision, the Corps will normally give favorable consideration to a request for an extension of this time limit.

Your signature below, as permittee, indicates that you accept and agree to comply with the terms and conditions of this permit.

(PERMITTEE)

This permit becomes effective when the Federal official, designated to act for the Secretary of the Army, has signed below.

(DISTRICT ENGINEER)

When the structures or work authorized by this permit are still in existence at the time the property is transferred, the terms and conditions of this permit will continue to be binding on the new owner(s) of the property. To validate the transfer of this permit and the associated liabilities associated with compliance with its terms and conditions, have the transferee sign and date below.

(TRANSFEREE)

(DATE)

(DATE)

(DATE)