JOINT PUBLIC NOTICE

July 13, 2020

United States Army Corps of Engineers New Orleans District Regulatory Branch 7400 Leake Avenue New Orleans, Louisiana 70118

(504) 862-2675
Project Manager
Jamie Crowe
Jamie.M.Crowe@usace.army.mil
Permit Application Number
MVN 2018-00743 CO

State of Louisiana Department of Environmental Quality Water Permits Division Post Office Box 4313 Baton Rouge, Louisiana 70821-4313

(225) 219-3225 Project Manager Elizabeth Hill

WQC Application Number WQC 200602-01

Interested parties are hereby notified that a permit application has been received by the New Orleans District of the U.S. Army Corps of Engineers pursuant to:
[] Section 10 of the Rivers and Harbors Act of March 3, 1899 (30 Stat. 1151; 33 USC 403); and/or [X] Section 404 of the Clean Water Act (86 Stat. 816; 33 USC 1344).

Application has also been made to the Louisiana Department of Environmental Quality, Office of Environmental Services, for a Water Quality Certification (WQC) in accordance with statutory authority contained in LRS30:2047 A(3), and provisions of Section 401 of the Clean Water Act (P.L.95-17).

FIRE STATION IN EAST BATON ROUGE PARISH

NAME OF APPLICANT: City of Baton Rouge Fire Department; c/o CK Associates. 8591 United Plaza Boulevard, Suite 3300, Baton Rouge, Louisiana, 70809.

LOCATION OF WORK: Within the Lake Pontchartrain Basin, in the Amite River Hydrologic Unit (HUC 08070202); located adjacent to and southwest of Burbank Drive, approximately 1.3 miles southeast of its intersection with W. Lee Dr., in Baton Rouge, Louisiana, in East Baton Rouge Parish.

CHARACTER OF WORK: The applicant has requested authorization to clear, grade, and fill a 2.15-acre tract to allow for construction of a two bay fire station and appurtenant features, storm water retention basin, driveways, and culverts. A 60-foot long, 42-inch diameter culvert will be installed in the roadside ditch beneath the proposed driveways. Approximately 26.96 cubic yards of native material will be excavated to construct a detention pond. This material, along with approximately 8,723.9 cubic yards of hauled-in earthen fill, and 531.7 cubic yards of concrete, will be deposited on-site. Approximately 1.97 acres of jurisdictional wetlands and 0.02 acre of jurisdictional waters will be impacted by the proposed activity.

The project purpose is to reduce rapid emergency response times to the Burbank/Gardere/Lee area. According to the applicant, there is a lack of available property that has not been developed within this corridor. Thus, wetland avoidance is unavoidable due to the need to locate the fire station proximal to existing and planned development to ensure timely emergency response. The footprint of the proposed fire station was minimized to the maximum extent practicable. During construction, appropriate BMP's will be utilized to avoid impacts to adjacent wetlands. As compensation for unavoidable wetland impacts the applicant proposes to purchase wetland credits from a Corps approved mitigation bank located in the watershed.

The comment period for the Department of the Army Permit and the Louisiana Department of Environmental Quality WQC will close 20 days from the date of this joint public notice. Written comments, including suggestions for modifications or objections to the proposed work, stating reasons thereof, are being solicited from anyone having interest in this permit and/or this WQC request and must be mailed, so as to be received before or by the last day of the comment period. Letters concerning the Corps of Engineers permit application must reference the applicant's name and the Permit Application Number, and be mailed to the Corps of Engineers at the address above, ATTENTION: REGULATORY BRANCH. The application for this proposed project is on file with the Louisiana Department of Environmental Quality and may be examined weekdays between 8:00 a.m. and 4:30 p.m. Copies may be obtained upon payment of costs of reproduction. Individuals or parties may request an extension of time in which to comment on the proposed work by writing or e-mailing the Corps of Engineers Project Manager listed above. Any request must be specific and substantively supportive of the requested extension, and received by this office prior to the end of the initial comment period. The Section Chief will review the request and the requestor will be promptly notified of the decision to grant or deny the request. If granted, the time extension will be continuous to the initial comment period and, inclusive of the initial comment period, will not exceed a total of 30 calendar days. Letters concerning the Water Quality Certification must reference the applicant's name and the WQC Application number and be mailed to the Louisiana Department of Environmental Quality at the address above.

Corps of Engineers Permit Criteria

The decision whether to issue a permit will be based on an evaluation of the probable impacts, including cumulative impacts of the proposed activity on the public interest. That decision will reflect the national concern for both protection and utilization of important resources. The benefit which reasonably may be expected to accrue from the proposal must be balanced against its reasonably foreseeable detriments. All factors which may be relevant to the proposal will be considered including the cumulative effects thereof; among those are conservation, economics, aesthetics, general environmental concerns, wetlands, historic properties, fish and wildlife values, flood hazards, floodplain values, land use, navigation, shoreline erosion and accretion, recreation, water supply and conservation, water quality, energy needs, safety, food and fiber production, mineral needs, considerations of property ownership and, in general,

the needs and welfare of the people.

The U.S. Army Corps of Engineers is soliciting comments from the public, federal, state, and local agencies and officials, Indian Tribes, and other interested parties in order to consider and evaluate the impacts of this proposed activity. Any comments received will be considered by the U.S. Army Corps of Engineers to determine whether to make, modify, condition, or deny a permit for this proposal. To make this decision, comments are used to assess impacts on endangered species, historic properties, water quality, general environmental effects, and other public interest factors listed above. Comments are used in the preparation of an Environmental Assessment and/or an Environmental Impact Statement pursuant to the National Environmental Policy Act. Comments are also used to determine the need for a public hearing and to determine the overall public interest of the proposed activity.

The New Orleans District is unaware of properties listed on the National Register of Historic Places near the proposed work. The possibility exists that the proposed work may damage or destroy presently unknown archeological, scientific, prehistorical, historical sites, or data. Copies of this notice are being sent to the State Archeologist and State Historic Preservation Officer.

Our initial finding is that the proposed work would not affect any species, nor affect any habitat designated as critical to the survival and recovery of such species, listed as endangered by the U.S. Department of Commerce.

This office has determined that the proposed activity is not likely to adversely affect (NLAA) the west Indian manatee (*Trichechus manatus*), and will have no effect on other known threatened or endangered species. These determinations are based on Information & Planning Consultation for Endangered Species in Louisiana (IPaC) agreement dated January 27, 2020 between the US Army Corps of Engineers, New Orleans District and US Fish and Wildlife Service, Ecological Services Office.

This notice initiates the Essential Fish Habitat (EFH) consultation requirements of the Magnuson-Stevens Fishery Conservation and Management Act. The applicant's proposal would result in the destruction or alteration of <u>n/a acres</u> of EFH utilized by various life stages of red drum and penaeid shrimp. Our initial determination is that the proposed action would not have a substantial adverse impact on EFH or federally managed fisheries in the Gulf of Mexico. Our final determination relative to project impacts and the need for mitigation measures is subject to review by and coordination with the National Marine Fisheries Service.

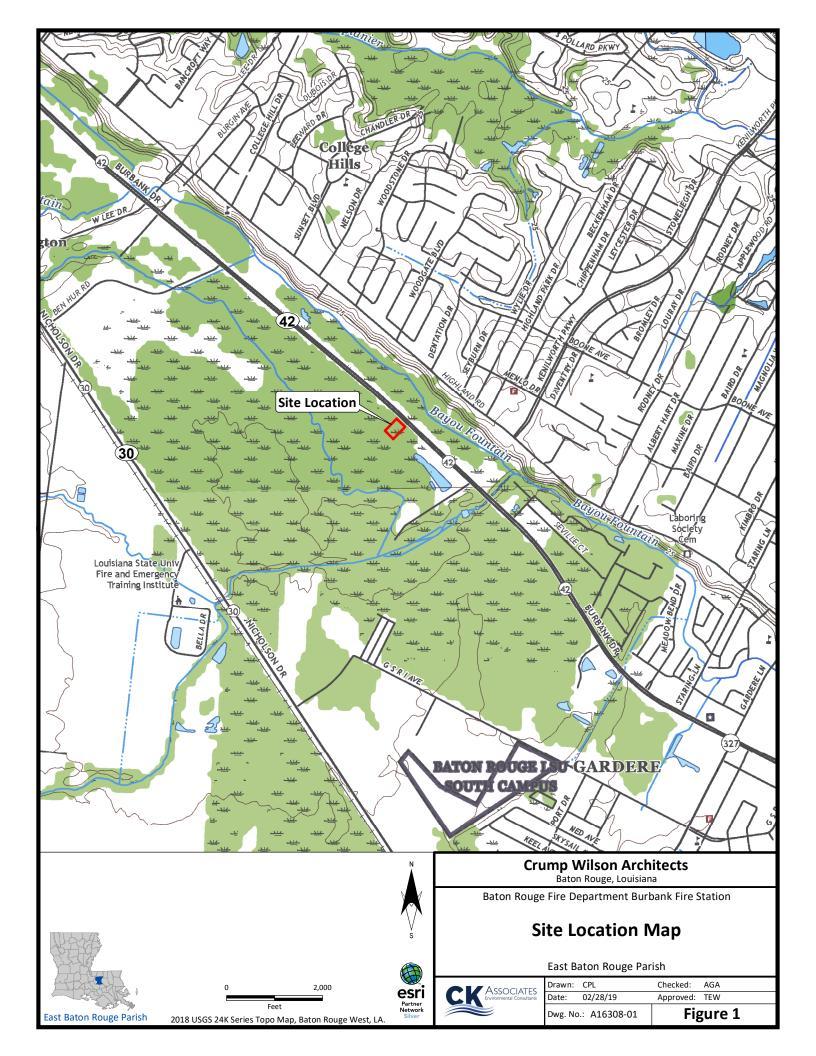
If the proposed work involves deposits of dredged or fill material into navigable waters, the evaluation of the probable impacts will include the application of guidelines established by the Administrator of the Environmental Protection Agency. Also, a certification that the proposed activity will not violate applicable water quality standards will be required from the Department of Environmental Quality, Office of Environmental Services, before a permit is issued.

Any person may request, in writing, within the comment period specified in this notice, that a public hearing be held to consider this application. Requests for public hearings shall state, with particularity, the reasons for holding a public hearing. You are requested to communicate the information contained in this notice to any other parties whom you deem likely to have interest in the matter.

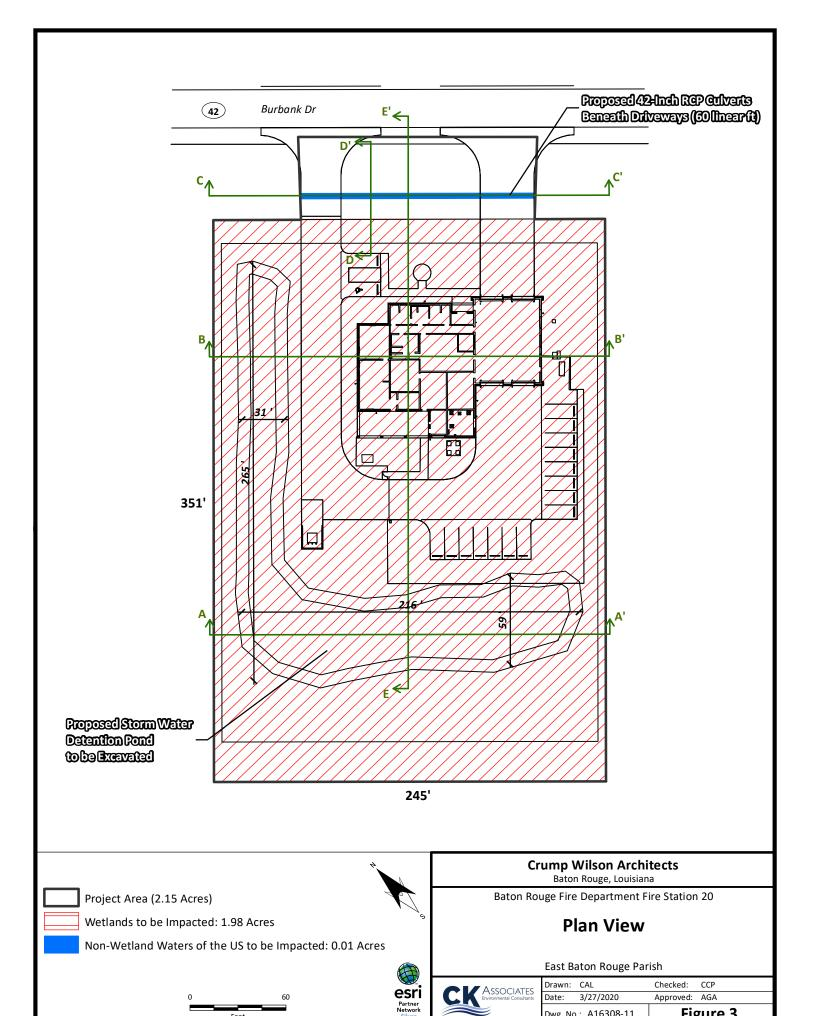
You are requested to communicate the information contained in this notice to any other parties whom you deem likely to have interest in the matter.

John M. Herman Chief, Central Evaluation Section Regulatory Branch

Enclosure





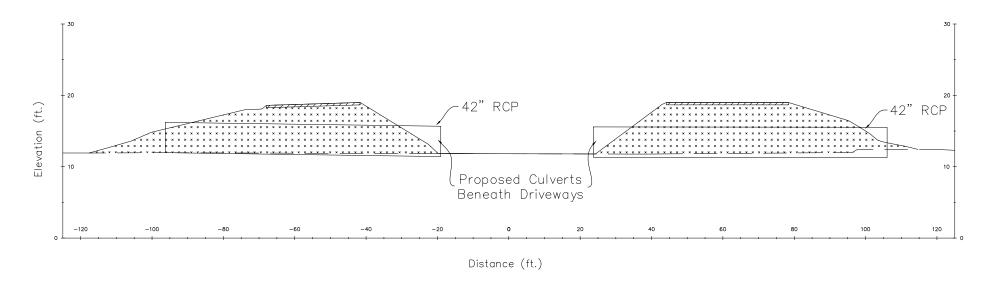


Feet

Figure 3

Dwg. No.: A16308-11





SECTION C-C

Crump Wilson Architects

Baton Rouge, Louisiana

Baton Rouge Fire Department Fire Station 20

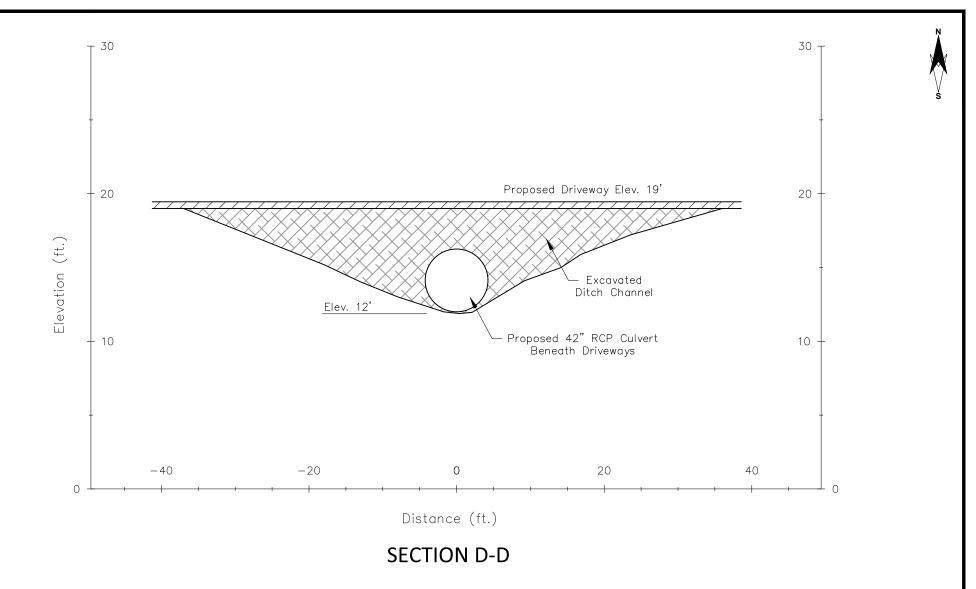
Cross-Sections C-C'

East Baton Rouge Parish



Dwg. No.: A16308-13		Figure 5	
Date:	3/27/2020	Approved:	AGA
Drawn:	CAL	Checked:	CCP





Crump Wilson Architects

Baton Rouge, Louisiana

Baton Rouge Fire Department Fire Station 20

Cross-Sections D-D'

East Baton Rouge Parish



Owg. No.: A16308-14		Figure 6		
Date:	3/27/2020	Approved:	AGA	
Orawn:	CAL	Checked:	CCP	