

DEPARTMENT OF THE ARMY

NEW ORLEANS DISTRICT, CORPS OF ENGINEERS P. O. BOX 60267 NEW ORLEANS, LOUISIANA 70160-0267

July 1, 2013

REPLY TO ATTENTION OF:
Operations Division
Western Evaluation Section

Project Manager
Darlene Herman
(504) 862-2287
Darlene.C.Herman@usace.army.mil

SUBJECT: MVN 2009-1630-6 WB

PUBLIC NOTICE

Interested parties are hereby notified that an application has been received by the District engineer for a Department of the Army permit to authorize the following pursuant to (X) Section 10 of the Rivers and Harbors Act of March 3, 1899 (30 Stat. 1151; 33 USC 403); and/or () Section 404 of the Clean Water Act (86 Stat. 816; 33 USC 1344).

ARTIFICIAL REEF IN THE GULF OF MEXICO

NAME OF APPLICANT: Louisiana Department of Wildlife & Fisheries, Artificial Reef Program, Post Office Box 98000, Baton Rouge, Louisiana 70808.

LOCATION OF WORK: In the Gulf of Mexico, Eugene Island 314, off the coast of Terrebonne Parish, Louisiana, as shown on the enclosed drawings.

CHARACTER OF WORK: Deploy Apache Corporation's EI 309-G jacket in the Eugene Island 314 artificial reef site to provide structural habitat for the purpose of enhancing fishing opportunities in the Gulf of Mexico. Clearance from the top of the deployed platform jacket to the water surface will be approximately 128 feet.

The comment period will close <u>15 days</u> from the date of this public notice advertisement. Written comments, including suggestions for modifications or objections to the proposed work, stating reasons therefor, are being solicited from anyone having interest in this permit request. Letters must reference the applicant's name and the subject number, be addressed and mailed to the above address, ATTENTION: REGULATORY BRANCH.

The decision whether to issue a permit will be based on an evaluation of the probable impact including cumulative impacts of the proposed activity on the public interest. That decision will reflect the national concern for both protection and utilization of important resources. The benefit which reasonably may be expected to accrue from the proposal must be balanced against its reasonably foreseeable detriments. all factors which may be relevant to the proposal will be considered including the cumulative effects thereof; among those are conservation, economics, aesthetics, general environmental concerns, wetlands, historic properties, fish and wildlife values, flood hazards, floodplain values, land use, navigation, shoreline erosion and accretion, recreation, water supply and conservation, water quality, energy needs, safety, food and fiber production, mineral needs, consideration of property ownership and, in general, the needs and welfare of the people.

The Corps of Engineers is soliciting comments from the public; federal, state, and local agencies and officials; Indian Tribes; and other interested parties in order to consider and evaluate the impacts of this proposed activity. Any comments received will be considered by the Corps of Engineers to determine whether to issue, modify, condition or deny a permit for this proposal. To make this decision, comments are used to assess impacts on endangered species, historic properties, water quality, general environmental effects, and the other public interest factors listed above. Comments are used in the preparation of an Environmental Assessment and/or Environmental Impact Statement pursuant to the National Environmental Policy Comments are also used to determine the need for a public hearing and to determine the overall public interest of the proposed activity.

No properties listed in the National Register of Historic Places are near the proposed work. The possibility exists that the proposed work may damage or destroy presently unknown archeological, scientific, prehistorical or historical sites or data. Copies of this notice are being sent to the State Archeologist and the State Historic Preservation Officer.

Our initial finding is that the proposed work would neither affect any species listed as endangered by the U.S. Department of Interior nor affect any habitat designated as critical to the survival and recovery of any endangered species.

This notice initiates the Essential Fish Habitat (EFH) consultation requirements of the Magnus-Stevens Fishery

Conservation and Management Act. The applicant's proposal would result in the destruction or alteration of 0.0 of an acre of EFH utilized by various life stages of red drum and penaeid shrimp. Our initial determination is that the proposed action would not have a substantial adverse impact on EFH or federally managed fisheries in the Gulf of Mexico. Our final determination relative to project impacts and the need for mitigation measures is subject to review by and coordination with the National Marine Fisheries Service.

If the proposed work involves deposits of dredged or fill material into navigable waters, the evaluation of the probable impacts will include the application of guidelines established by the Administrator of the Environmental Protection Agency and certification that the proposed activity will not violate applicable water quality standards will be required from the Louisiana Department of Environmental Quality, Office of Water Resources, before a permit is issued.

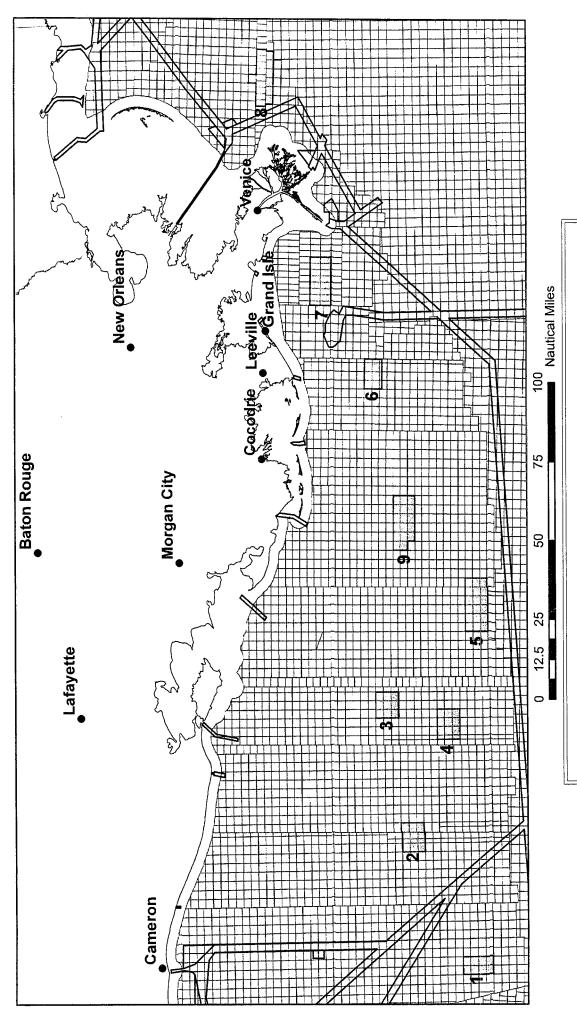
Any person may request, in writing, within the comment period specified in this notice, that a public hearing be held to consider this application. Requests for public hearings shall state, with particularity, the reasons for holding a public hearing.

You are requested to communicate the information contained in this notice to any other parties whom you deem likely to have interest in the matter.

> Darrell S. Barbara Chief, Western Evaluation Section Regulatory Branch

Enclosures

Louisiana Artificial Reef Planning Areas





1. West Cameron Planning Area

Planning Areas

- East Cameron Planning Area
 South Marsh Island (76) Planning Area
 South Marsh Island (146) Planning Area
 Eugene Island Planning Area

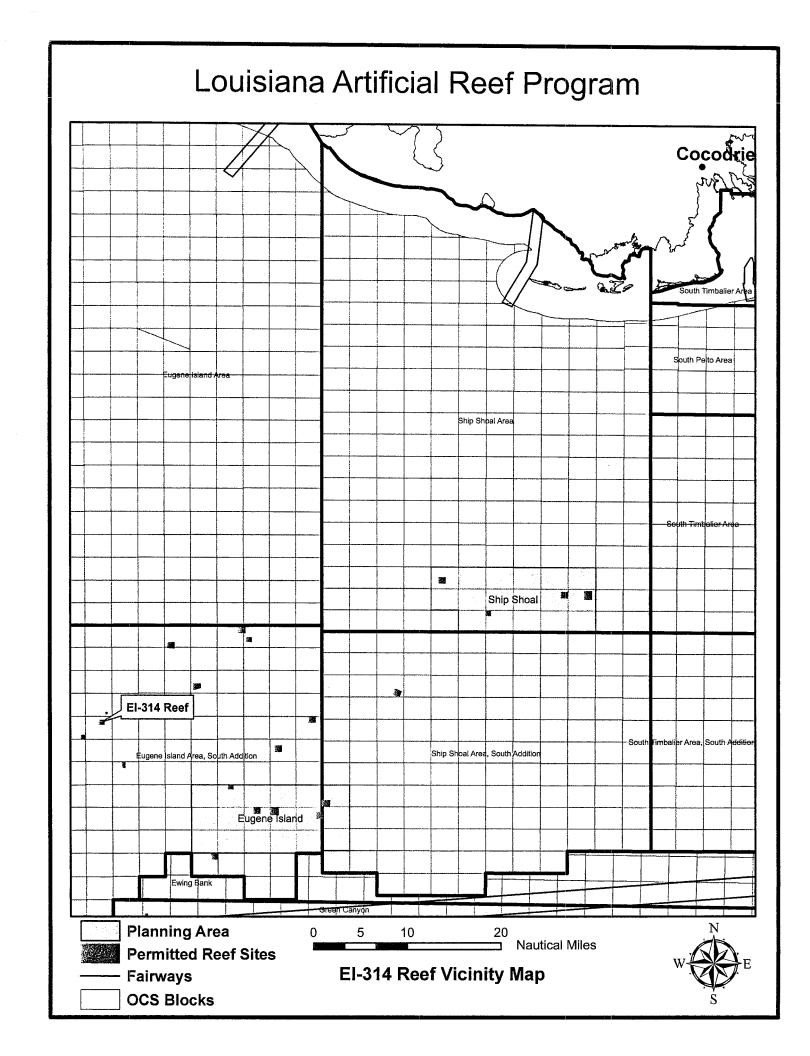
OCS Blocks

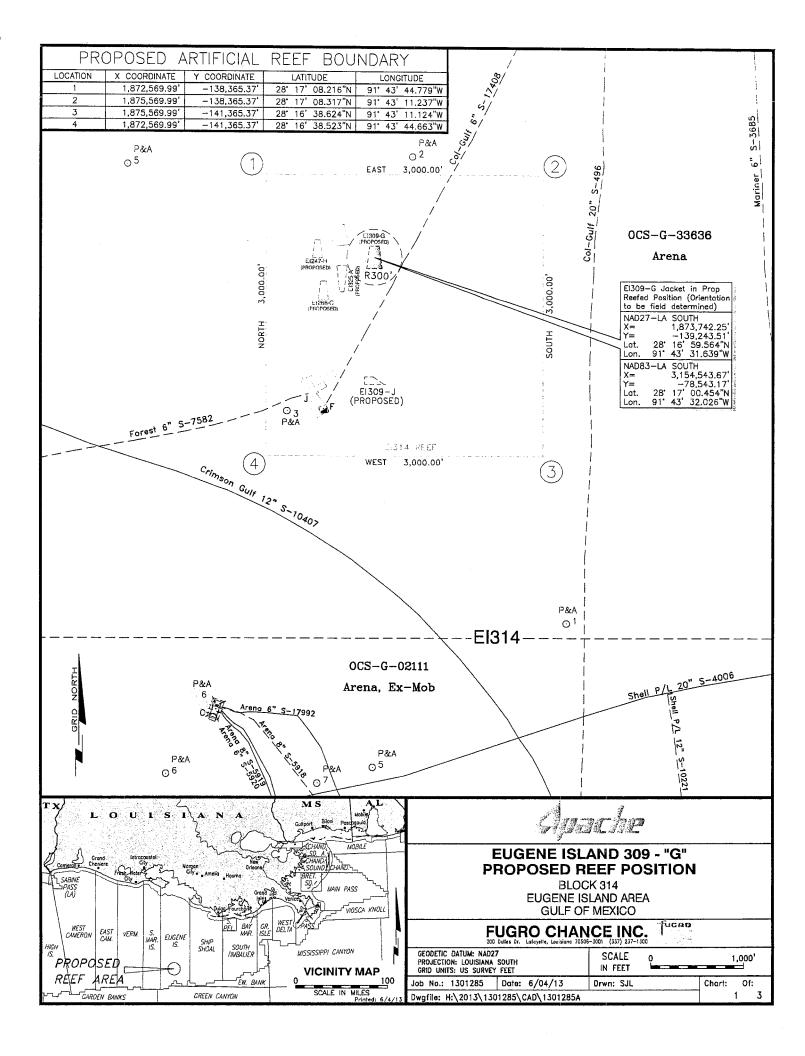
Fairways

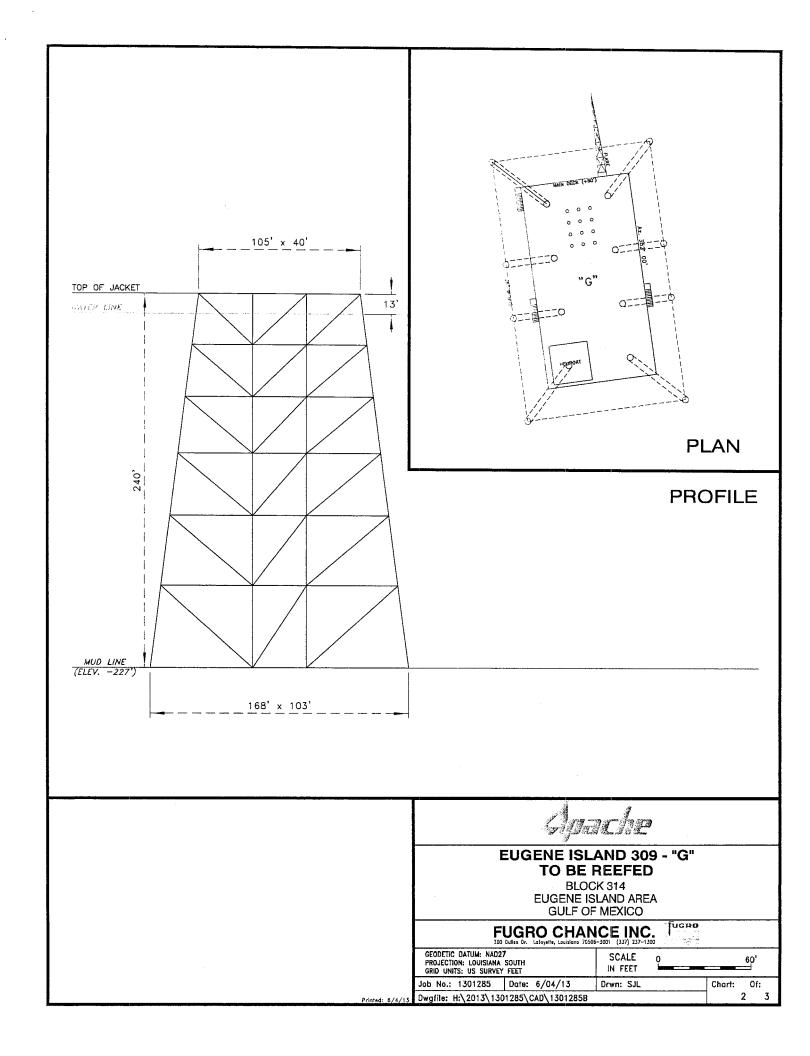
- 6. South Timbalier Planning Area7. West Delta Planning Area8. Main Pass Planning Area9. Ship Shoal Planning Area

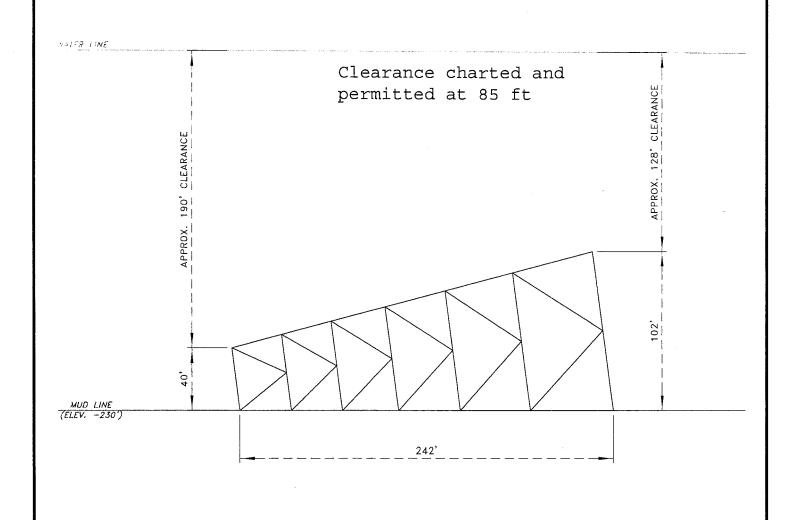












1) 24 MILES TO NEAREST SHIPPING FAIRWAY. 2) CLEARANCES BASED ON CONSTUCTION DRAWINGS. **EUGENE ISLAND 309 - "G"** IN PROPOSED REEF POSITION EUGENE ISLAND AREA GULF OF MEXICO fucao FUGRO CHANCE INC. 200 Dulles Or. Lafayette, Louisiana 70506-3001 (337) 237-1300 GEODETIC DATUM: NAD27 SCALE 60' PROJECTION: LOUISIANA SOUTH GRID UNITS: US SURVEY FEET IN FEET Job No.: 1301285 | Date: 6/03/13 Drwn: SJL Of: 3 Dwgfile: H:\2013\1301285\CAD\1301285B