JOINT PUBLIC NOTICE

September 28, 2015

United States Army Corps of Engineers New Orleans District Regulatory Branch Post Office Box 60267 New Orleans, Louisiana 70160-0267

(504) 862-2284
Sara.B.Fortuna@usace.army.mil
Project Manager
Sara Fortuna
Permit Application Number
MVN-2005-00150 WKK

State of Louisiana Department of Environmental Quality ATTN: Water Quality Certifications Post Office Box 4313 Baton Rouge, Louisiana 70821-4313

(225) 219-3225
Elizabeth.Hill@la.gov
Project Manager
Elizabeth Hill
WQC Application Number
WQC 150916-01

Interested parties are hereby notified that a permit application has been received by the New Orleans District of the U.S. Army Corps of Engineers pursuant to: [X] Section 10 of the Rivers and Harbors Act of March 3, 1899 (30 Stat. 1151; 33 USC 403); and/or [X] Section 404 of the Clean Water Act (86 Stat. 816; 33 USC 1344).

Application has also been made to the Louisiana Department of Environmental Quality, Water Quality Certifications, for a Water Quality Certification (WQC) in accordance with statutory authority contained in LRS30:2047 A(3), and provisions of Section 401 of the Clean Water Act (P.L.95-17).

SINGLE FAMILY RESIDENTIAL HOMESITE IN CALCASIEU PARISH

NAME OF APPLICANT: Mr. Eugene Miller, 5887 Elliot Road, Lake Charles, Louisiana 70605.

LOCATION OF WORK: Along the Calcasieu River, on River Road, Lake Charles, in Calcasieu Parish, Louisiana, as shown on the enclosed drawings.

Location: Latitude: 30°14'48.74" N / Longitude: -93°14'0.62" W, Hydrologic Unit Code: 08080206 – Calcasieu Basin.

CHARACTER OF WORK: Time extension to place approximately 3,000 cubic yards of hauled-in fill material in an approximately 178-feet long by 200-feet wide area, install a 55-feet wide by 70-feet long house with an attached 22-feet long deck, and a 48-feet wide garage apartment, two 200-feet long bulkheads on each end of property, 100-feet wide by 8-feet long wharf, and 50-feet wide by 25-feet long boat dock, all to prepare lot for a single residential homesite. Work completed includes hauled-in fill material placed along the east property line and extends out towards the western property line, parallel to River Road. No hauled-in fill material had been placed behind the location of the garage apartment and area that runs along back property line. No other structures have been constructed. Approximately 0.60 of an acre of jurisdictional fresh marsh, 0.21 of an acre of non-wetland, and 0.04 of an acre of waterbottoms would be impacted via project implementation. Applicant had purchased 0.60 of an acre of fresh emergent marsh credits from a Department of the Army approved mitigation bank to satisfy the requirement for compensatory mitigation.

The comment period for the Department of the Army Permit and the Louisiana Department of Environmental Quality WQC will close 20 days from the date of this joint public notice. Written comments, including suggestions for modifications or objections to the proposed work, stating reasons thereof, are being solicited from anyone having interest in this permit and/or this WQC request and must be mailed so as to be received before or by the last day of the comment period. Letters concerning the Corps of Engineers permit application must reference the applicant's name and the Permit Application Number, and be mailed to the Corps of Engineers at the address above, ATTENTION: REGULATORY BRANCH. Similar letters concerning the Water Quality Certification must reference the applicant's name and the WQC Application number and be mailed to the Louisiana Department of Environmental Quality at the address above.

Individuals or parties may request an extension of time in which to comment on the proposed work by writing or e-mailing the Corps of Engineers Project Manager listed above. Any request must be specific and substantively supportive of the requested extension, and received by this office prior to the end of the initial comment period. The Section Chief will review the request and the requestor will be promptly notified of the decision to grant or deny the request. If granted, the time extension will be continuous to the initial comment period and, inclusive of the initial comment period, will not exceed a total of 30 calendar days.

The application for this proposed project is on file with the Louisiana Department of Environmental Quality and may be examined during weekdays between 8:00 a.m. and 4:30 p.m. Copies may be obtained upon payment of costs of reproduction.

Corps of Engineers Permit Criteria

The decision whether to issue a permit will be based on an evaluation of the probable impacts, including cumulative impacts of the proposed activity on the public interest. That decision will reflect the national concern for both protection and utilization of important resources. The benefit which reasonably may be expected to accrue from the proposal must be balanced against its reasonably foreseeable detriments. All factors which may be relevant to the proposal will be considered including the cumulative effects thereof; among those are conservation, economics, aesthetics, general environmental concerns, wetlands, historic properties, fish and wildlife values, flood hazards, floodplain values, land use, navigation, shoreline erosion and accretion, recreation, water supply and conservation, water quality, energy needs, safety, food and fiber production, mineral needs, considerations of property ownership and, in general, the needs and welfare of the people.

The U.S. Army Corps of Engineers is soliciting comments from the public, federal, state, and local agencies and officials, Indian Tribes, and other interested parties in order to consider and evaluate the impacts of this proposed activity. Any comments received will be considered by the U.S. Army Corps of Engineers to determine whether to make, modify, condition, or deny a permit for this proposal. To make this decision, comments are used to assess impacts on endangered species, historic properties, water quality, general environmental effects, and other public interest factors listed above. Comments are used in the preparation of an Environmental Assessment and/or an Environmental Impact Statement pursuant to the National Environmental Policy Act. Comments are also used to determine the need for a public hearing and to determine the overall public interest of the proposed activity.

The New Orleans District is unaware of properties listed on the National Register of Historic Places near the proposed work. The possibility exists that the proposed work may damage or destroy presently unknown archeological, scientific, prehistorical, historical sites, or data. Issuance of this public notice solicits input from the State Archeologist and State Historic Preservation Officer regarding potential impacts to cultural resources.

Our initial finding is that the proposed work would neither affect any species listed as endangered by the U.S. Departments of Interior or Commerce, nor affect any habitat designated as critical to the survival and recovery of any endangered species. Utilizing Standard Local Operating Procedure for Endangered Species in Louisiana (SLOPES), dated October 22, 2014, between the U.S. Army Corps of Engineers, New Orleans and U.S. Fish and Wildlife Service, Ecological Services Office, the Corps has determined that the proposed activity would have no effect on any listed species.

This notice initiates the Essential Fish Habitat (EFH) consultation requirements of the Magnuson-Stevens Fishery Conservation and Management Act. The applicant's proposal would result in the destruction or alteration of <u>M/A</u> acres of EFH utilized by various life stages of red drum and penaeid shrimp. Our initial determination is that the proposed action would not have a substantial adverse impact on EFH or federally managed fisheries in the Gulf of Mexico. Our final determination relative to project impacts and the need for mitigation measures is subject to review by and coordination with the National Marine Fisheries Service.

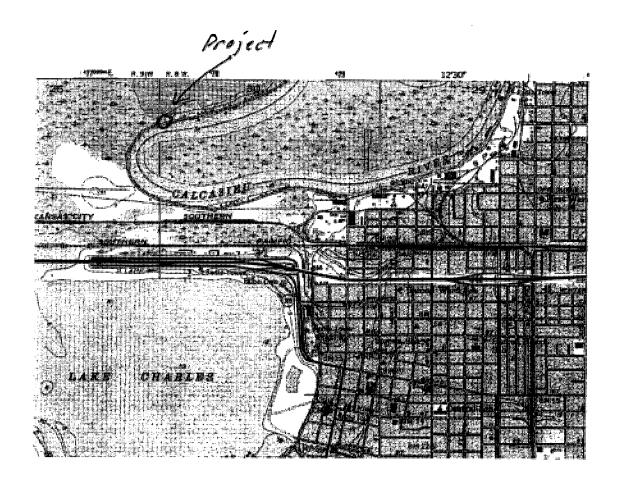
If the proposed work involves deposits of dredged or fill material into navigable waters, the evaluation of the probable impacts will include the application of guidelines established by the Administrator of the Environmental Protection Agency. Also, a certification that the proposed activity will not violate applicable water quality standards will be required from the Department of Environmental Quality, Water Quality Certifications, before a permit is issued.

Any person may request, in writing, within the comment period specified in this notice, that a public hearing be held to consider this application. Requests for public hearings shall state, with particularity, the reasons for holding a public hearing.

You are requested to communicate the information contained in this notice to any other parties whom you deem likely to have interest in the matter.

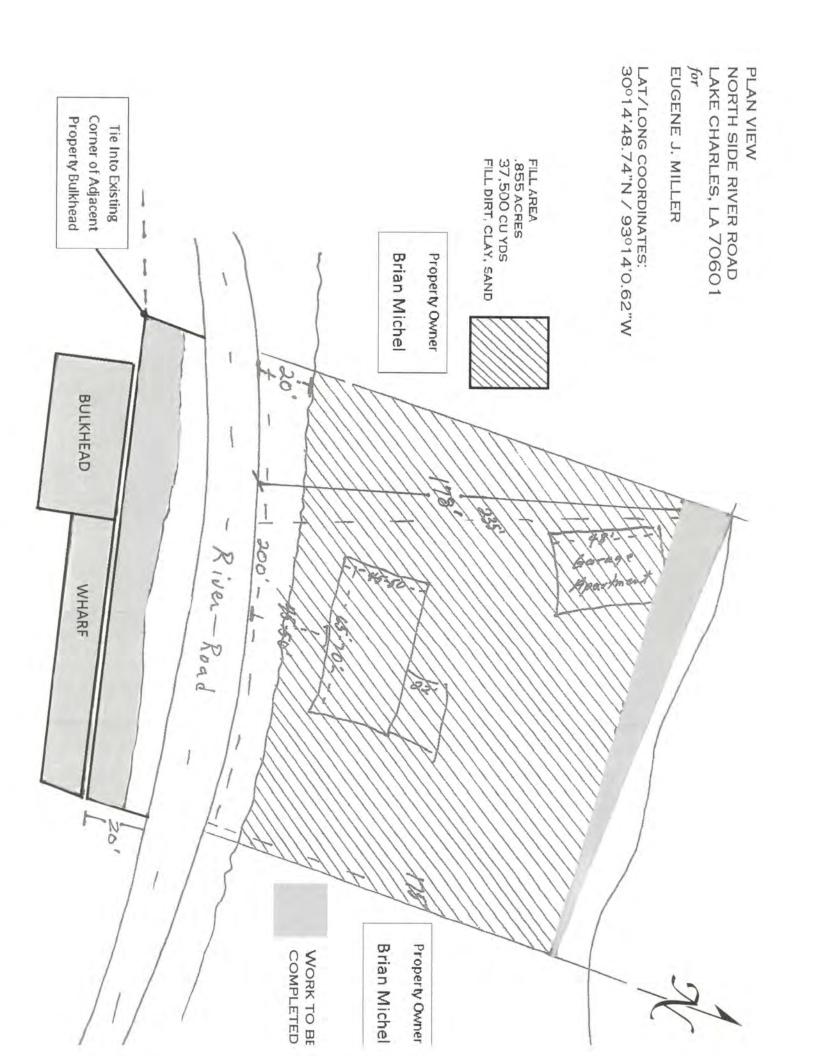
Darrell S. Barbara Chief, Western Evaluation Section

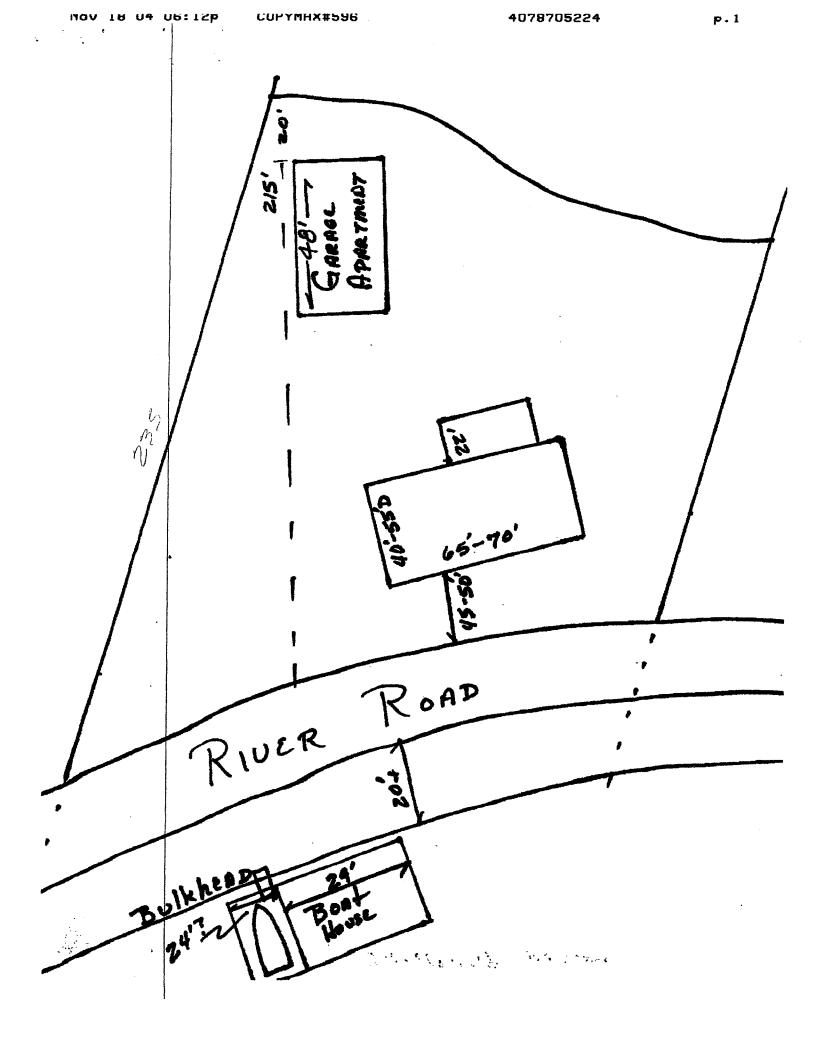
Enclosure



USGS LAKE Charles 1:24000

LAKE Charles Permit Application for E.J. Miller

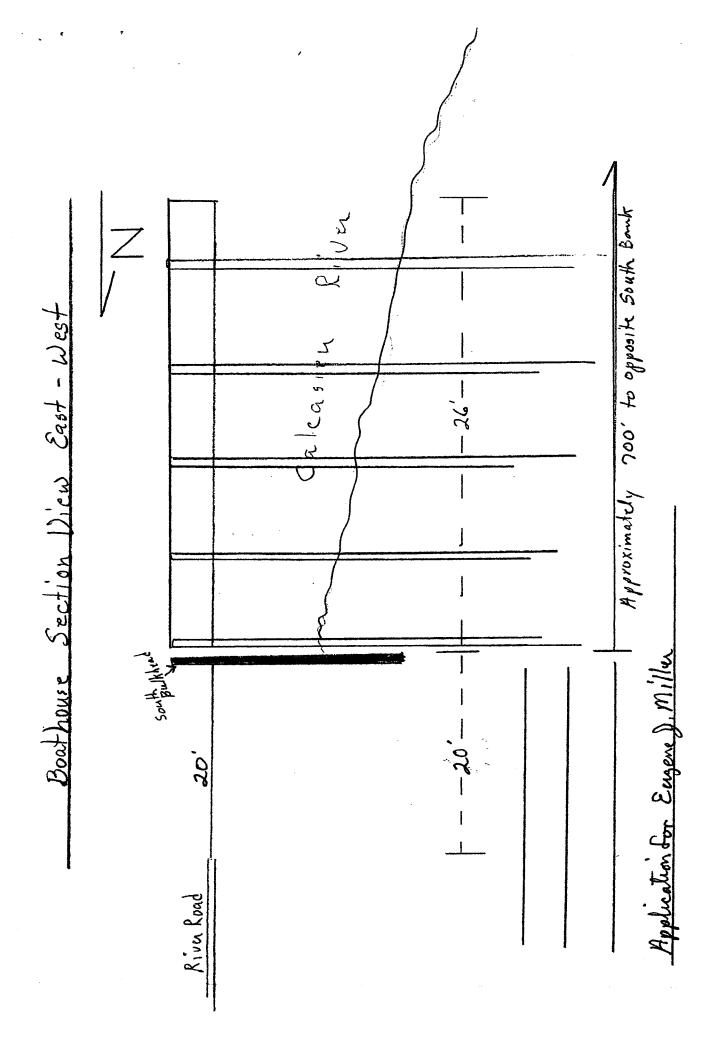




BRIAN - River-Road - | 200' - 1-Boat Plan View North Side River Rand Sanson 1 Fill Mrea.

NGE +118 MSL Mean High Walka ++0.5 Mean how Walka	Cakasieu River Approximately 700' to South Bomk
20,	ak Rap 8u (Khead 2) spwo
Existing Rock/Rap	Full Back Rapd E plan Bulkhead Backfill 2/ 5AND
Road	
River	

Application for Eugene J. Miller



BRIAN	+1.8 msc
Eugen J. Miller	Proposed Elevation + 3.8 MISE
Soutoral	+1.8 msc

Application For Eugene g. Miller

CROSS Section Niew Looking East - West Approximately 3000 cubic yards Proposed Elevation + 3.8 msc North Bulkhead

Application for Eugen, J. M. Iller

.