

January 2024

Prepared by: CDM Smith and Bright Moments





Table of Contents

Executive Summary	4
Phase 1 Engagements	
Listening Session Structure	
Overall Themes	
Phase 2 Engagements	9
Engagement Structure	10
Phase 2 Overall Themes	12
Potential Community Opportunity Plan of Action Measures	13
Noise	14
Transportation	14
Quality-of-Life Improvements	22
Economic Opportunities	32
Cultural Resources	38

List of Appendices

Appendix A: Phase 1 Invite and Attendee Lists

Appendix B: Phase 1 Listening Session Materials

Appendix C: Phase 1 Feedback

Appendix D: Phase 2 Materials

Appendix E: Phase 2 Feedback





Table of Figures

Figure 1. IHNC Project and Study Area	
Figure 2. Listening Section Structure	
Figure 3. Sign in at August 2023 Listening Session	
Figure 4. Phase 1 Listening Session Set Up	
Figure 5. Phase 2 Open House Summary	g
Figure 6. Stallings St. Claude Recreation Center, December 14, 2023	
Figure 7. Villa St. Maurice Christopher Homes, December 13, 2023	10
Figure 8. Gather Virtual Room	11
Figure 9: Photo from December 11, 2023 Meeting	



Executive Summary

Congress is investing in the U.S. Army Corps of Engineers' (USACE's) modernization of the Inner Harbor Navigation Canal (IHNC) lock. A unique aspect of the project is the IHNC Community Opportunities Plan of Action (COPA), which allows USACE to implement a robust suite of improvements to address impacts in Bywater, Holy Cross, the Lower Ninth Ward, and St. Claude. Along with actions to minimize construction impacts, funds will be available to invest in the community to build new features or

implement programs to address new and longstanding community needs and bolster quality of life.

USACE, along with its consultant team, conducted a two-phased approach to stakeholder and environmental justice engagement as part of its effort to develop and refine a comprehensive, community-centered COPA for the surrounding IHNC neighborhoods. Phase 1, which occurred between July

The IHNC Community Opportunity Plan of Action (COPA) is a public-facing term that is being used to address the mitigation measures that will be developed for the Community Impacts Mitigation Plan (CIMP). COPA is a more understandable term than CIMP.

and August 2023, focused on receiving feedback from community stewards on previously proposed mitigation measures from the 1995 Community Impacts Mitigation Plan (CIMP) and 1997 New Lock and



Figure 1. IHNC Project and Study Area

Connecting Channels Evaluation Report, particularly understanding indirect mitigation measures and community needs. Phase 1 allowed the team to understand the community's vision early in the engagement process. Feedback received during Phase 1 was documented in an initial Phase 1 report. Phase 2 engagements, which occurred in December 2023, the feedback collected from the four built on communities to help refine and add to the previously proposed COPA measures. Additionally, Phase 2 engagements provided greater detail on anticipated direct impacts and community opportunities to help address those impacts. This report builds on the Phase 1 report. It describes the Phase 1 and 2 engagement processes and summarizes the ideas heard in Potential Community Opportunity Plan of Action Measures. The appendices document the materials used for the engagements, the participants who engaged, and the raw feedback received.

This two-phased engagement process successfully engaged over 280 people, which resulted in more than 500 formal comments, informal comments, and mapped input points. The project team aggregated this input, resulting in approximately 90 potential COPA measures. The potential COPA measures are categorized by topic: noise, transportation, quality of life, economic, and cultural resources. All ideas are documented in Potential Community Opportunity Plan of Action Measures.





During Phase 1, more than 20 community stewards representing the four neighborhoods provided input on their needs and vision for their communities. Major themes from the conversations included concerns regarding transparency and lack of trust in USACE, the need to understand more project details, the desire to be self-sustaining communities, and concerns regarding climate change and flooding impacts. Participants also suggested several COPA measure ideas, including ideas for a splash pad, job training, business assistance, green infrastructure, affordable housing, a police substation, and a health clinic. **Phase 1 Engagements** provides additional details on Phase 1.

Phase 2 engagements were designed to continue the conversation by demonstrating what USACE heard from the four communities during Phase 1 and how USACE took that feedback to revise and augment the previously proposed COPA measures. USACE solicited additional public feedback on the proposed COPA measures to understand if the project team heard the communities' concerns correctly and if there were any additional community opportunities that should be considered. Understanding the communities' desires for increased transparency and an understanding of the lock replacement itself, materials were developed to explain the purpose, potential phasing, and potential impacts of the proposed lock replacement. At the meetings, the project team also answered overarching questions related to the project and its potential impacts to the four neighborhoods one-on-one with residents. Materials were designed to address misunderstandings and concerns brought up during Phase 1, such as providing a preliminary construction schedule and engaging participants in feedback activities on COPA measures. More than 400 community ideas were documented and then aggregated. Major themes were similar to Phase 1 and included the need for transparency; improved transit, bike, and pedestrian facilities; improved parks and greenspace; affordable housing; and green infrastructure, as well as concerns with flooding and climate change and the desire for business assistance. Phase 2 Engagements provides more information on Phase 2.





Phase 1 Engagements

As part of Phase 1, listening sessions were held at the Ellis Marsalis Center on August 9, 2023, from 10:30 a.m. to 12 p.m. and August 10, 2023, from 5:30 to 7:00 p.m. The listening sessions provided an initial opportunity to introduce the COPA and receive feedback on the community's vision for the future of their neighborhoods to better identify relevant COPA measures. Eighty invitations were sent to neighborhood association leadership, nonprofits, and clergy who represented Bywater, Holy Cross, the Lower Ninth Ward, and St. Claude. Participants for the two sessions totaled 22, which included representatives from each of the four IHNC neighborhoods.

Listening Session Structure

The listening sessions began with an introduction to the IHNC lock replacement project and the COPA initiative. The new, three-minute <u>video</u> was played to provide background on the IHNC, the need for modernization, and the call for COPA. Then, attendees participated in facilitated, interactive activities that included community visioning and COPA improvements prioritization. They were encouraged to review the information on display boards and ask questions. Facilitated small group discussions were held to gather details about the vision and priorities for improvements within the neighborhoods. Participants were given hard copies of the boards displayed as well as the web address and QR code for the Gather virtual room, which houses all Phase 1 materials virtually. Additionally, participants were invited to add subsequent comments to the Gather virtual room and encouraged to share the website with others who would have interest in and ideas for the IHNC lock replacement and COPA.

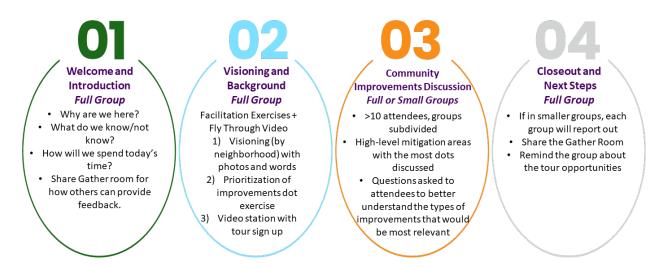


Figure 2. Listening Session Structure

In addition to the listening sessions, the project team participated in the Lower 9 Festival on Saturday, August 26, 2023. Team members staffed a table at the festival from 10:00 a.m. to 1:00 p.m. Materials included the COPA board, business cards, QR codes leading to the Gather virtual room, an iPad with the Gather virtual room, frequently asked questions handouts, comment sheets, and a sign-up sheet for those interested in receiving updates. The team also provided snacks including water, cookies, and fruit snacks.





The team spoke with 30 people at the festival, and 11 of which signed up to receive updates. During the event, Colonel Jones stopped by the table and spoke with residents on an individual basis when they had questions. Many people took business cards with the Gather virtual room QR code to review and provide comments later. There were 22 distinct views of the Gather virtual room on August 26, with most interest being shown in the video and the background information station. Of those who engaged in person, many were unaware of the project, so the team provided a short project description and then focused on the COPA. A few people



had knowledge of earlier concepts. Most people *Figure 3. Sign-In Table at August 2023 Listening Session* were excited or pleased about the possibility of investing in the communities.

Overall Themes

While the focus during Phase 1 was to better understand the relevance of previous mitigation measures and identify new ones, many comments from participants centered around a handful of overall themes or expectations—not necessarily tied to specific COPA measures. These overarching themes included the need for transparency and the current lack of trust within the community, the need for self-sustaining communities, and the need to understand project details (e.g., timeline, budget, footprint, and impacts).

To instill greater trust and increase transparency, several (if not most) participants called for a more regular cadence of communication across traditional communication channels, such as email, texts, and calls. They did not seem particular about the channel but more about the frequency to understand what is going on with the lock replacement project. Community stewards also emphasized that the investments and improvements should be community-driven, and rather than a one-time investment, funding should be continual.

There is a desire for self-sustaining communities. Economic development opportunities are important for each community; however, there were multiple concerns about gentrification. Balancing the need to maintain affordability in the neighborhoods while making improvements will be key. The community is proud of the progress made to date. They are concerned the project will erode or erase those successes and progress made thus far. Community stewards want to see walkability and support for small businesses. Participants also emphasized the need for Americans with Disabilities Act (ADA)—accessible transportation options within the community and on the new bridge. Easy access across the canal is important to integrate the Lower Ninth Ward into the Greater New Orleans area. They want the bridge to be built to serve all persons in the community, including those without cars and/or with disabilities. Safe, easy-to-use, and ADA-accessible transportation options are desired.



Culture is essential. The community does not want historic monuments and plaques, but they want cultural investment that is long term and based on the community. It is important to community stewards that USACE acknowledges the history/those who risked their lives to build the IHNC lock and community. However, there was concern that people and businesses need their basic needs met first, such as housing and food, before they can focus on other types of community improvements.

There were questions and misconceptions about the overall lock replacement project. The community was concerned about transportation and use of the bridge before, during, and after construction. They were particularly concerned with how the bridge shutdown would impact businesses during construction, and what happens with the bridges during an evacuation. It seems there was a misconception that the bridge would be shut down completely for extended periods of time, if not for the full duration of the whole project. Additional concerns included the timeline and budget for the project and improvements.

Additional commentary and misconceptions noted include: the St. Claude Bridge would be closed the whole time during construction, the lock is being significantly widened, USACE would use dynamite to remove the existing infrastructure, there will be increased flooding during and after construction, and the project would provide no direct benefits to the neighborhoods. The project team will acknowledge these misconceptions to better inform the materials developed and conversations had during future engagements.

It is important for the project team to keep these overall community concerns and overarching themes in mind when considering COPA measures. There may be an opportunity for USACE to take the spirit of these concerns and develop them into potential community opportunities.



Figure 4. Phase 1 Listening Session Setup



Phase 2 Engagements

During Phase 1, the project team received input from community stewards on potential community opportunities to be included in the COPA. Phase 2 engagements were designed to close the feedback loop with those who were invited to participate in Phase 1, soliciting additional feedback from those community stewards but also from the general public, particularly residents from within the four communities who potentially would be impacted by the IHNC lock replacement. This phase of engagements focused on increasing transparency into the overall lock replacement by providing educational information on the proposed lock replacement, the anticipated construction phasing of the lock replacement, and the potential impacts to the communities.

While Phase 1 included a more targeted approach for

Phase 2 Goals:

- ✓ Solicit additional input and feedback on potential COPA measures.
- Clarify if the project team heard the community's vision, concerns, and ideas correctly during Phase 1.
- Educate the public on the lock replacement, the potential impacts of the lock replacement, and COPA.

receiving community feedback, Phase 2 engagements took the conversation to a broader audienceanyone and everyone within the four potentially impacted neighborhoods. A total of 237 people attended the four meetings, providing more than 400 interactive or mapped comments and 77 written comment forms. There were an additional 114 clicks into the Gather virtual room.

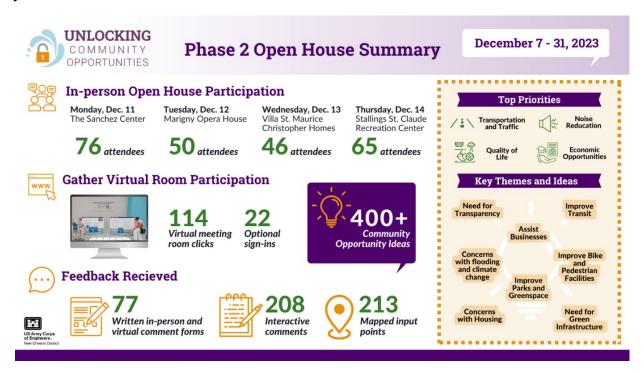


Figure 5. Phase 2 Open House Summary





Engagement Structure

In-Person Engagement

The project team hosted a series of four inperson, open-house public meetings at community centers within the potentially impacted neighborhoods—Bywater, Holy Cross, the Lower Ninth Ward, and St. Claude. Special consideration was given to the times and locations of the engagements to increase access and availability.



Figure 6. Stallings St. Claude Recreation Center, December 14, 2023

Monday, December 11, 2023 5:30 – 7:30 p.m. The Sanchez Center 1616 Fats Domino Avenue, New Orleans 76 attendees

Tuesday, December 12, 2023 5:30 – 7:30 p.m.Marigny Opera House
725 St. Ferdinand Street, New Orleans *50 attendees*

Wednesday, December 13, 2023 5:30 – 7:30 p.m. Villa St. Maurice Christopher Homes 500 St. Maurice Avenue, New Orleans 46 attendees

Thursday, December 14, 2023 4:30 – 6:30 p.m. Stallings St. Claude Recreation Center 4300 St. Claude Avenue, New Orleans 65 attendees



Figure 7. Villa St. Maurice Christopher Homes, December 13, 2023





At the open houses, stations equipped for facilitated one-on-one conversations were spread throughout the meeting space. The stations included content on the project background (basic facts about the lock replacement) along with anticipated community impacts and potential types of community opportunities. Recognizing that no one size fits all when it comes to how people are comfortable providing feedback, each station included at least one if not multiple feedback mechanisms to better gather public input. Additionally, participants were provided comment cards at the sign-in table along with a printed copy of each station's materials in addition to a map that contained the anticipated residential right-of-way needs and more information on how locks work. During the four in-person meetings, participants completed 55 written comment forms. Additionally, participants provided 208 interactive feedback comments from the in-person stations and mapped 213 input points at interactive maps.

Virtual Engagement

An online open house using CDM Smith's Gather platform accompanied the in-person meetings to increase access and transparency (https://gather.cdmsmith.com/v/YbjN3GAnqA7). From December 7 to December 31, 2023, the Gather virtual room had 114 clicks into the meeting room and 22 people chose to provide their name on the optional sign-in form. The materials displayed in the virtual room mimicked that provided in person. Participants provided 20 comment forms online and two emails between December 7 and December 31, 2023.




Figure 8. Gather Virtual Room



Phase 2 Overall Themes

While the goal of Phase 2 was to better understand the community opportunity ideas, many comments also centered around a handful of overall themes—not necessarily tied to specific COPA measures. These overarching themes were similar to those heard during Phase 1 and included the need for transparency, the current lack of trust within the community, and the need to understand project details (e.g., timeline, budget, footprint, and impacts).

Throughout the engagements, members of the community also expressed concerns with the project as a whole. Concerns centered around flooding and worsening the effect of climate change, destruction of the neighborhoods and property value, and pollution. Approximately 66% of comments received were unsupportive of the project. Many people suggested USACE should fill in the canal and close the lock. Although the project team heard opposition and concerns from participants during the open houses and through the various feedback mechanisms, often, after talking to project team members, members of the public would still offer feedback on community opportunities for USACE to consider as well. The **Potential Community Opportunity Plan of Action Measures** document these ideas.



Figure 9: Photo from December 11, 2023, Open House



Potential Community Opportunity Plan of Action Measures

As part of the lock replacement project, funds would be available to build new features or implement other measures to address community needs and bolster community resiliency and quality of life in the surrounding neighborhoods to help offset direct and indirect impacts caused by the lock replacement. The following community opportunities were suggested during the aforementioned Phase 1 listening sessions, the Phase 2 Open Houses, and the Gather Room from August through December 2023.

The following set of tables is a high-level analysis to help facilitate USACE's decision-making process by organizing disparate conversations and feedback and is not considered a legal interpretation of any legal code or statute.

- The impact addressed also includes the "spirit" of the suggestion if additional context was provided at time of receipt.
- The authorization referenced is the Water Resources Development Act of 1996, Section 844 of 1986 as amended directing implementation of a "Community Impact Mitigation Plan."
- Environmental justice indicators are derived from the Council on Environmental Quality's Climate and Economic Justice Screening Tool (CEJST) and the U.S. Environmental Protection Agency's (EPA's) EJScreen: Environmental Justice Screening and Mapping Tool. These environmental justice factors would be the factors that the proposed measure may improve, even if not directly related to the observed direct impact of the project. Because communities are complex ecosystems, it could be possible to link many measures to a majority of factors or indicators, so those listed below may not be exhaustive. In many cases, these tools overlap in their factors, which will be duplicated below. In some cases, there are differing indices or ways data are shown, so there may be differences. For that reason, both are listed and cross-referenced.
- Origin of idea maps the COPA measure to the 1995 CIMP and 1997 Evaluation Report and/or the
 engagements in Phase 1, and generally speaks to whether this was an idea that was brought up
 by a single person or multiple people. New Phase 2 Potential Measures include an origin from
 the in-person or virtual formal comments, the informal open house activities, or both.
- Phase 2 considerations include additional input received during the Phase 2 engagements.
 Additionally, any new COPA measures from Phase 2 are identified as New Phase 2 Potential Measures in the following blue and green tables.





Noise

Potential Measure	Soundproofing
Definition	Soundproof residential and/or commercial structures within areas where high levels of noise are anticipated. Soundproofing could include installing insulation, soundwalls, or other noise reduction measures.
Impacts Addressed	Helps address noise levels during construction.
Ties to the Authorization	Addresses a direct impact, though not necessarily social or cultural; addresses an indirect social and cultural impact resulting from the effects of high noise levels such as impediments to conducting business, gathering, etc.
Environmental Justice Indicator Addressed	 EJScreen: Socioeconomic Indicators: Percent Low Income CEJST: Health: Asthma, Low Life Expectancy Workforce Development: High School Education
Potential Operational Considerations	Who would do the installation? Would USACE contract out directly to a vendor to install? Determination would need to be made about who would get an air conditioner vs. insulation, or both.
Origin of Idea	Idea of soundproofing homes and businesses, including the use of air conditioners as a tool, is found in the 1995 CIMP/1997 Evaluation Report. One community steward expressed interest in the idea during listening session 1, along with multiple comments about general concerns with noise during construction.
Phase 2 Considerations	Participants asked for USACE to address noise impacts from construction via soundproofing five times. Additional participants asked for more information on noise impacts and the noise study. One person suggested silent railroad crossings at Poland Avenue to help reduce noise in the area.

Transportation

Potential Measure	Easy Access Across the Canal
Definition	Provide easy access across the canal to integrate the Lower Ninth Ward into the Greater New Orleans area. While this was a very broad recommendation, additional related ideas were provided during Phase 2 and categorized below.
Impacts Addressed	This would help address lack of access to businesses, jobs, healthcare, and food, and increase access for police presence.
Ties to the Authorization	Addresses an indirect social impact.
Environmental Justice Indicator Addressed	 EJScreen: Critical Service Gaps: Transportation Access, Food Desert Socioeconomic Indicators: Percent Low Income





	 CEJST: Transportation: Transportation Barriers, Traffic Proximity, and Volumes Workforce Development: Unemployment
Potential Operational Considerations	What does better access mean to the communities? What modes of transportation would provide the easiest access across the canal?
Origin of Idea	Transportation accommodations to improve access were considered in the 1995 CIMP/ 1997 Evaluation Report. Residents expressed the need for better access across the canal during listening session 1.
Phase 2 Considerations	Improved access across the canal and between neighborhoods were noted comments. People want a new bridge with lights, additional lanes on the existing bridges, protected bike paths on the bridges, larger walkways on the bridges, and additional transit, including bus and streetcars, across the canal. Additional ideas included a ferry across the canal between Holy Cross and Bywater. Three comments stating the current bridge curfews should be enforced to help with ease of access were documented. The need for safe, reliable evacuation routes and emergency vehicles/EMS

Potential Measure	Traffic Cameras at Lights
Definition	Install traffic cameras at lights to increase safety/surveillance at problematic intersections.
Impacts Addressed	Helps address lack of safety/stopping at intersections when people cross the bridge and promote behavior changes in drivers to increase safety in the neighborhoods.
Ties to the Authorization	Addresses an indirect social/cultural impact associated with being separated by the original canal construction (community cohesion) and isolation from police presence.
Environmental Justice Indicator Addressed	 EJScreen: Health Disparities: Low Life Expectancy CEJST: Transportation: Traffic Proximity and Volume Health: Low Life Expectancy
Potential Operational Considerations	What are the most critical intersections for cameras? Need to work with City of New Orleans or the state (owner of road and traffic system) to install/monitor cameras.





Origin of Idea	One community steward expressed this idea during listening session 1.
Phase 2 Considerations	 17 locations were identified on maps where participants would like to see traffic cameras. These included: St. Claude: N. Prieur St. and Poland Ave., N. Robertson St. and Desire St., N. Claiborne Ave. and Alvar St., St. Claude Ave. and Pauline St., St. Claude Ave. and Franklin Ave. Bartholomew St. and N. Galvez St., N. Johnson St. and Desire St. Bywater: St. Claude Bridge, N. Prieur St. and Poland Ave., N. Robertson St. and Poland Ave., Poland Ave. and Dauphine St., Lesseps St. and Royal St., St. Claude Ave. and Franklin Ave. Lower Ninth Ward: St. Claude Ave. Bridge, N. Claiborne Bridge, N. Claiborne Ave. and Tennessee St., St. Claude Ave. and Fats Domino Ave., N. Villere St. and Reynes St. Holy Cross: St. Claude Ave. Bridge, St. Claude Ave. and Fats Domino Ave.

Potential Measure	Additional Public Transit
Definition	Coordinate with the Regional Transit Authority (RTA) to provide additional public transit to increase access in/out of the communities.
Impacts Addressed	Helps address lack of access to businesses, jobs, healthcare, and food.
Ties to the Authorization	Addresses an indirect social and culture impact to community cohesion and economic opportunity.
Environmental Justice Indicator Addressed	 EJScreen: Critical Service Gaps: Transportation Access Socioeconomic Indicators: Percent Low Income Pollution and Sources: Traffic Proximity, Diesel Particulate Matter Health Disparities: Asthma, Persons with Disabilities, Low Life Expectancy CEJST: Transportation: Diesel Particulate Matter Exposure, Transportation Barriers, Traffic Proximity and Volume Workforce Development: High School Education, Unemployment, Low Median Income, Poverty, Unemployment Health: Asthma, Diabetes, Heart Disease, Low Life Expectancy
Potential Operational Considerations	Which modes of public transit are desired in the community? Where is additional public transit needed? Is there need for an additional bus route or added service (increased service frequency, added stops, more accessible stops)?





Origin of Idea	Public transit was not considered in the 1995 CIMP / 1997 Evaluation Report. Residents expressed the need for better access across the canal during listening session 1, and increased public transit was one suggestion.
	19 indicators for bus improvements were documented, including adding bus stops, covered bus stops, and expanding service improvements. One participant suggested to engage Ride New Orleans as a partner.
	Specified locations for bus stops included:
	 St. Claude: Pauline St. and N. Galvez St., Desire St. and N. Galvez St. Bywater: Along Chartres St. and Royal St.
Phase 2	 Lower Ninth Ward: St. Claude Ave. and Angela St., Jourdan Ave and Marais St., Alabo St. and Marais St., St. Claude Ave. and Lizardi St., St. Calude Ave. and Delery St.
Considerations	 Holy Cross: Fast Domino Ave. and Dauphine St., St. Claude Ave. and Lizardi St., St. Calude Ave. and Delery St.
	Specified locations for increased bus service included:
	Bywater: Royal St., Chartres St.
	Lower Ninth Ward: St. Claude Ave.
	Holy Cross: St. Calude Ave.
	Additionally, the St. Claude. Ave. streetcar restoration over the bridge was noted as an idea four times. One comment noted the desire for rapid transit.

Potential Measure	ADA-Compliant Transportation
Definition	Provide ADA-accessible transportation options that are safe and reliable to increase access in/out of the communities. After having conversations and reviewing feedback provided, this seemed to imply accessible "multimodal" options, such as expanded walkways and bicycle paths and accessible transit options.
Impacts Addressed	Helps address the lack of safe, reliable ADA-accessible (and multimodal) options within the communities.
Ties to the Authorization	Addresses a direct impact of the existing lock because communities are separated by major infrastructure that does not currently have ADA-accessible options for crossing, and the direct social impact to community cohesion.
Environmental Justice Indicator Addressed	 EJScreen: Health Disparities: Persons with Disabilities Critical Service Gaps: Transportation Access, Socioeconomic Indicators: Percent Low Income CEJST: Transportation: Transportation Barriers





Potential Operational Considerations	What are the most needed ADA-accessible transportation options or accommodations (bus, sidewalks, paratransit, accessible van/bus service line, etc.)? Could this be part of the Transportation Management Plan?
Origin of Idea	ADA accessibility was not considered in the 1995 CIMP/ 1997 Evaluation Report. Community stewards expressed the need for ADA-accessible transportation options across the canal during listening session 1.
Phase 2 Considerations	The expansion of sidewalks, pedestrian bridges, and wheelchair accessibility was mentioned 26 times during Phase 2 through formal comments in person and online and in-person interactive activities.

Potential Measure	Expanded Walkways and Bicycle Paths
	Provide additional sidewalks and bicycle paths as transportation options
Definition	within the communities, including across the new bridge.
Impacts Addressed	This would help address the lack of bicycle and/or pedestrian-accessible transportation options within the communities.
Ties to the Authorization	Addresses indirect social impacts to community cohesion and economic opportunity.
Environmental Justice Indicator Addressed	 EJScreen: Critical Service Gaps: Transportation Access Health Disparities: Low Life Expectancy, Heart Disease, Asthma, Persons with Disabilities Socioeconomic Indicators: Percent Low Income CEJST: Transportation: Transportation Barriers, Diesel Particulate Matter Exposure, Traffic Proximity and Volume Workforce Development: Low Median Income, Poverty, Unemployment Health: Asthma, Diabetes, Heart Disease, Low Life Expectancy
Potential Operational Considerations	Where are expanded walkways and/or bicycle paths needed most? How could this measure work to support other feedback related to economic opportunity and link job opportunities? What analysis has been done already and what is in the works through the City of New Orleans Planning Department and non-profits? How does this compare to what has been requested from the community?
Origin of Idea	Biking/walking paths were brought up in the 1995 CIMP/ 1997 Evaluation Report. During the Phase 1 listening session, community stewards expressed the need for people without cars to have transportation options.
Phase 2 Considerations	People noted the need for expanded bike paths and protected bike paths 46 times through in-person and virtual formal comments and in-person interactive activities. Participants specified the following locations, grouped by neighborhood: • St. Claude: Along Mississippi River, St. Claude Ave.





 Bywater: Along Mississippi River, St. Claude Ave., Poland Ave., Chartres St., on St. Claude Ave. Bridge, Poland Ave. between N. Claiborne Ave. and N. Robertson St., Bartholomew St. between N. Claiborne Ave. and N. Robertson St., Congress St. between N. Claiborne Ave. and N. Robertson St. Desire, St. between N. Claiborne St. and N. Robertson St., N. Claiborne Ave. along canal, pedestrian bike/bridge connecting Crescent Park and Holy Cross over canal Lower Ninth Ward: Along canal/Mississippi River, St. Claude Ave., on St. Claude Ave. Bridge, along Jourdan Ave., along Florida Ave.
 Holy Cross: Along canal/Mississippi River, St. Claude Ave. Bridge
People noted the need for expanded pedestrian paths, crosswalks, and sidewalks 26 times through in-person and virtual formal comments and inperson interactive activities. Participants specified the following locations, grouped by neighborhood:
St. Claude: St. Claude Ave.
 Bywater: St. Claude Ave., east end of N. Derbigny St., Bartholomew St. and Chartres St.
 Lower Ninth Ward: St. Claude Ave., Jourdan Ave. and N. Derbigny St., Fast Domino Ave. and St. Claude Ave.
 Holy Cross: St. Claude Ave., Sister St. and Dauphine St., Dauphine St. and Deslonde St., Fast Domino Ave. and St. Claude Ave.

New Phase 2 Potential Measure	Improve Traffic/Truck Route Management/Parking
Definition	Traffic improvements could include reducing traffic, reducing delays, truck route management during construction, parking management during construction, and traffic monitoring.
Impacts Addressed	Helps address anticipated traffic impacts.
Ties to the Authorization	Addresses a direct impact; addresses an indirect social impact.
Environmental Justice Indicator Addressed	 EJScreen: Critical Service Gaps: Transportation Access Health Disparities: Low Life Expectancy, Asthma, Persons with Disabilities Socioeconomic Indicators: Percent Low Income CEJST: Transportation: Transportation Barriers, Diesel Particulate Matter Exposure, Traffic Proximity and Volume Workforce Development: Low Median Income, Poverty, Unemployment





Potential Operational Considerations Origin of Idea	Where is traffic reduction needed most? What analysis has been done already and what is in the works? What land is available for additional parking/truck parking? Feedback on improving traffic included formal comments from the open houses and virtual room, interactive mapping activities, and prioritization dot activities.
Phase 2 Considerations	Improving traffic was noted as an idea nine times. Additionally, three comments noted improving truck routes and managing their impact, and three comments suggested enforcing bridge curfews. Other suggestions to improve traffic included: • Moving heavy industrial zoning to back of neighborhoods • Improving transportation corridors • Reconnecting the street grid • Diverting the St. Claude Ave. Bridge traffic because of delays • Improving the traffic light at Poland Ave. and Galvez St. Traffic issues were specifically documented at Poland Ave. toward Galvez St., left turns on St. Claude Ave., and on all bridges. Parking issues were also a noted concern. Increasing parking in the area and ensuring there is a parking plan throughout construction for trucks and the community were comments noted three times.

New Phase 2 Potential Measure	Road Improvements/Paving
Definition	Improve road conditions by repaving and making repairs.
Impacts Addressed	Helps address direct impacts to road condition.
Ties to the Authorization	Helps address direct, social impacts.
Environmental Justice Indicator Addressed	 EJScreen: Critical Service Gaps: Transportation Access Socioeconomic Indicators: Percent Low Income CEJST: Transportation: Transportation Barriers, Diesel Particulate Matter Exposure, Traffic Proximity and Volume Workforce Development: Low Median Income, Poverty, Unemployment
Potential Operational Considerations	Who would be responsible for providing this service? Coordination needed with City of New Orleans, the Port, and LA Department of Transportation and Development.





Origin of Idea	This transportation improvement was identified during the Phase 2 engagements through formal comments from the open houses and online and the in-person interactive activities.
Phase 2 Considerations	Road improvements were cited eight times. Specific locations included Benton St. and repaying all surrounding neighborhood streets. Truck traffic during construction was noted as a concern causing wear and tear on the streets three times.

New Phase 2 Potential Measure	Improve Train Crossings
Definition	Train crossing improvements would create safer connections throughout the neighborhoods and transportation network. Improvements can come in different forms, including grade crossing elimination, rerouting traffic, or upgrading signals, sidewalks, and gates.
Impacts Addressed	Helps address impacts to accessing the transportation network.
Ties to the Authorization	Addresses an indirect, social impact.
Environmental Justice Indicator Addressed	 EJScreen: Critical Service Gaps: Transportation Access Socioeconomic Indicators: Percent Low Income CEJST: Transportation: Transportation Barriers, Diesel Particulate Matter Exposure, Traffic Proximity and Volume Workforce Development: Low Median Income, Poverty, Unemployment
Potential Operational Considerations	Who would be responsible for providing this improvement? Coordination needed with City of New Orleans, railroad(s), and LA Department of Transportation and Development.
Origin of Idea	This transportation improvement was identified during the Phase 2 engagements through formal comments from the open houses and online.
Phase 2 Considerations	Relocating the train crossings in the communities was mentioned as one idea through an in-person formal comment. Additionally, creating a bridge on St. Claude Ave. in Bywater that passes over the railroad tracks was noted once in a virtual room formal comment.





Electric Vehicle Fast Charging Stations
Build fast charging stations for electric vehicles in the community.
Building fast charging stations for electric vehicles promotes sustainable energy sources and helps reduce localized environmental pollution within the neighborhoods. They can also help increase business/foot traffic in the area.
Addresses an indirect, social impact.
EJScreen:
Critical Service Gaps: Transportation Access
 Health Disparities: Low Life Expectancy, Heart Disease, Asthma, Persons with Disabilities
Socioeconomic Indicators: Percent Low Income CEJST:
 Transportation: Transportation Barriers, Diesel Particulate Matter Exposure, Traffic Proximity and Volume
 Workforce Development: Low Median Income, Poverty, Unemployment
 Health: Asthma, Diabetes, Heart Disease, Low Life Expectancy Energy: Energy Cost
Who could be a local sponsor? Would these be public or private? Where
would these be useful? How would these be maintained? Where would be
the most beneficial locations to try and drive economic opportunities with their placement?
This idea was provided by the public via a formal comment from the open houses and feedback from the economic and quality of life interactive activities.
Three comments included the desire for electric vehicle fast charging infrastructure.

Quality-of-Life Improvements

Potential Measure	Urban Community Garden
Definition	Urban community gardens are in public spaces or commonly held land and shared between community members. Community members can share in the responsibility of maintaining or have individual plots to maintain.
Impacts Addressed	Addresses the lack of food access, particularly fresh food and the affordability of such. Residents cited being cut off from the rest of New Orleans as well as ability to afford fresh food.
Ties to the Authorization	Addresses an indirect social impact of economic opportunity.





Environmental Justice Indicator Addressed	 EJScreen: Critical Service Gaps: Food Desert, Transportation Access, Housing Burden Socioeconomic Indicators: Percent Low Income Health Disparities: Low Life Expectancies, Heart Disease, Cancer, Persons with Disabilities CEJST: Health: Diabetes, Low Life Expectancy Transportation: Transportation Barriers Workforce Development: Low Median Income, Poverty, Unemployment Housing: Lack of Green Space
Potential Operational Considerations	Who could be the local sponsor to run and maintain the garden? Where will the garden be located?
Origin of Idea	The 1995 CIMP/ 1997 Evaluation Report under Community Cohesion presents the idea of a community garden as an example of a community facility, but it was not mentioned explicitly for materials for Phase 1. However, the idea was brought up during listening session 1, Breakout B, along with multiple comments regarding the area being a food desert and the communities' need to be more self-sustaining.
Phase 2 Considerations	 19 indicators of desired greenspace, including community gardens, were documented. Specific urban garden locations included: Bywater: Wharf along canal/Mississippi River, end of Poland Ave. Lower Ninth Ward: Wharf along canal Holy Cross: Wharf along canal/Mississippi River, Jourdan Ave. and Dauphine St., Burgundy St. and Reynes St., Fats Domino Ave. and Dauphine St., Douglas St. and Forstall St. along canal, Douglas St. and Egania St. along canal The idea to turn empty lots into gardens and ball fields was noted two times. There may be a partnership opportunity with Garden on Marais (Elan Ministries) who may be impacted by the new St. Claude Bridge. The idea to buy the empty lot on the corner of Japonica St. and Marais St. was noted.

Potential Measure	Parks, Open Space, Playgrounds
Definition	Space dedicated to recreational use and aesthetic value generally characterized by natural landscape and recreation features.
Impacts Addressed	Addresses the desire for an emphasis on children's quality of life, provides space to get outside, and attracts other people across the canal.
Ties to the Authorization	Addresses an indirect social impact to community cohesion and economic opportunity.





Environmental Justice Indicator Addressed	 EJScreen: Socioeconomic Indicators: Percent Low Income, Under Age 5 Pollution and Sources: Traffic Proximity Critical Service Gaps: Transportation Access Health Disparities: Low Life Expectancy, Heart Disease, Persons with Disabilities Climate Change Data: Flood Risk, Sea Level Rise, 100-Year Floodplain CEJST: Housing: Lack of Green Space, Historical Underinvestment Workforce Development: Unemployment, Poverty, Low Median Income Climate Change: Expected Population Loss Rate
Potential Operational Considerations	Who could be the local sponsor to run and maintain the park/open space/playground? Where would the park/open space/playground be located?
Origin of Idea	The 1995 CIMP/ 1997 Evaluation Report presents the idea for parks/open space/playgrounds, and it was brought up as a desire by several community stewards during the Phase 1 listening sessions.
Phase 2 Considerations	 46 community ideas to create and maintain parks were documented. The need for youth areas, ADA accessibility, special needs accommodations, picnic areas, and playgrounds were specifically called out. Specific locations grouped by neighborhood include: Bywater: end of N. Rampart St., Poland and Dauphine St., Poland Ave. and Chartres St., N. Rampart St. along Mississippi River Lower Ninth Ward: Surekote Rd. near Jourdan Ave./N. Dorgenois St., Jourdan Ave. and N. Johnson St., Jourdan Ave. and N. Derbigny St., Florida Ave. and Roffignac St., Florida Ave. and Flood St., Florida Ave. and Tennessee St., Jourdan Ave. and N. Prieur St., Jourdan Ave. and N. Rocheblave St. Holy Cross: N. Peters and Angela St., Delery St. and Alhambra St., Andry St. and N. Peters St., Forstall St. and Douglas St., Deslonde St. and Royal St., Deslonde St. and Dauphine St., Deslonde St. and Burgundy St., Deslonde St. along canal/Mississippi River The desire for a dog park was mentioned two times through formal comments and informal comments at the quality-of-life station. Additional recreation areas for kayaking, ball fields, and fishing were also noted. Adding a black top and baseball field on the levee in Holy Cross was called out specifically, and maintaining access to the levee for recreation was important to two community members.





Potential Measure	Plantings
Definition	Clean out the canal to remove invasive species and encourage more native plantings to create more natural flood barriers.
Impacts Addressed	Improves quality of life in the communities by removing invasive species, encouraging native species, improving aesthetics, and creating more natural flood barriers.
Ties to the Authorization	Addresses an indirect impact.
Environmental Justice Indicator Addressed	 EJScreen: Socioeconomic Indicators: Percent Low Income Climate Change Data: Flood Risk, Sea Level Rise, 100-Year Floodplain CEJST: Climate Change: Projected Flood Risk, Expected Building Loss Rate, Expected Population Loss Rate Housing: Historical Underinvestment
Potential Operational Considerations	Would these plantings require maintenance, and if so, who could be responsible for maintenance of plantings?
Origin of Idea	This idea originated from the Phase 1 listening sessions (Group B). Although one person brought it up, others supported it because they were focused on concerns of climate change and the lack of addressing climate change in the overall study and COPA. Cattails were specifically mentioned as one species to plant.
Phase 2 Considerations	Tree and general plantings were noted as ideas 12 times. All neighborhoods were called out as needing this. Plants that absorb water, native plantings, trees, shrubs, and other plantings for bird and insect habitat were specifically mentioned.

Potential Measure	Schools
Definition	Build schools in the communities so students do not have to bus to and from school or have parents commute across the canal every day to get children to and from school.
Impacts Addressed	Improves quality of life in the communities by removing transportation barriers to access schools and by increasing education opportunities within the communities.
Ties to the Authorization	Addresses an indirect social and cultural impact to economic opportunities and community cohesion.
Environmental Justice Indicator Addressed	EJScreen: • Critical Service Gaps: Transportation Access





	 Socioeconomic Indicators: Percent with Less Than High School Education, Unemployment Rate, Percent Low Income, Under Age 5, Limited English Speaking Health Disparities: Persons with Disabilities CEJST: Transportation: Transportation Barriers Housing: Historical Underinvestment
Potential Operational Considerations	What types of schools are needed in the neighborhood? Who could be the local sponsor to run and maintain the school? Would the school district consider this? What other indirect services are needed to make this a possibility?
Origin of Idea	The idea for building new schools was brought up during listening session 1; however, school crossings is an idea found in the 1995 CIMP/ 1997 Evaluation Report.
Phase 2 Considerations	While this idea was not explicitly listed in any materials during Phase 2 engagements, rebuilding schools in the neighborhoods and increasing funding for educational spaces was documented as an idea three times. Additional ideas included adding a phlebotomy program at MLK Elementary-High School, creating a fine arts school to train students to rebuild and repair historic properties, improving access to schools, and creating a school designed to teach and train needed trades to help with local hiring. These additional considerations came from formal comments and informal comments at the quality-of-life station and economic station.

Potential Measure	Police Substation in the Community
Definition	Establish and operate a police substation within the communities.
Impacts Addressed	Improves quality of life in the communities by increasing safety and removing transportation barriers for emergency personnel.
Ties to the Authorization	Addresses an indirect social impact to community cohesion and economic opportunity.
Environmental Justice Indicator Addressed	 EJScreen: Socioeconomic Indicators: Persons with Disabilities, Over Age 64 Critical Service Gaps: Transportation Access CEJST: Transportation: Transportation Barriers, Traffic Proximity and Volume Housing: Historical Underinvestment
Potential Operational Considerations	Coordination with New Orleans Police Department will be necessary. Where is a substation recommended? What types of services are needed (police, first responders, social work)?
Origin of Idea	The idea for building new police substations was brought up during listening session 1; however, increased police services in the area during construction





	is an idea found in the 1995 CIMP/ 1997 Evaluation Report under Community Cohesion.
Phase 2 Considerations	Increasing safety and police presence in the neighborhoods was noted 12 times. Increased police presence was documented as a way to help increase safety and reduce crime through formal in-person comments, virtual comments, and informal comments at the quality-of-life station. Specific locations were called out for needing a police substation, grouped by neighborhood include: • Lower Ninth Ward: St. Claude Ave. and Tennessee St., St. Claude Ave. and Jourdan Ave., St. Claude Ave. and Egania St., Sister St. and N. Villere St., Jourdan Ave. and N. Derbigny St., Florida Ave. and Andry
	St. between Surekote Rd. and Jourdan Ave./N. Dorgenois St., N. Claiborne Ave. and Reynes St., Urquhart St. and Tupelo St., N. Galvez St. and Fats Domino St. Holy Cross: St. Claude Ave. and Tennessee St.

Potential Measure	Healthcare Facility in the Community
Definition	Build a healthcare facility within the communities.
Impacts Addressed	Improves quality of life in the communities by increasing access to healthcare and reducing the transportation burden of having to cross the canal to get care.
Ties to the Authorization	Addresses a direct social impact created by dividing the communities and isolating them from the rest of New Orleans and the services within.
Environmental Justice Indicator Addressed	 EJScreen: Critical Service Gaps: Lack of Health Insurance, Transportation Access Socioeconomic Indicators: Percent Low Income, Over Age 64, Under Age 5, Unemployment Rate Health Disparities: Low Life Expectancy, Heart Disease, Asthma, Cancer, Persons with Disabilities CEJST: Transportation: Transportation Barriers Health: Asthma, Diabetes, Heart Disease, Low Life Expectancy Workforce Development: Low Median Income, Poverty, Unemployment
Potential Operational Considerations	What kind of healthcare facility is recommended (urgent care, hospital, emergency care center, or something hybrid) and where should it be located? Who could be the local sponsor of the facility?
Origin of Idea	The idea for building a new healthcare facility was brought up during listening session 1; however, increased emergency medical services during





	construction is an idea found in the 1995 CIMP/ 1997 Evaluation Report under Community Cohesion.
Phase 2 Considerations	 Healthcare facilities (including urgent care, pharmacy, mental health, and drug rehab facilities) were mentioned 12 times in general in the Lower Ninth Ward and at these specific locations, grouped by neighborhood: St. Claude: St. Claude Ave. and Lesseps St. Bywater: Poland Ave. and Royal St., St. Claude Ave. and Poland Ave. Lower Ninth Ward: St. Claude Ave. and Fats Domino Ave., N.Claiborne Ave. and Forstall St. Holy Cross: St. Claude Ave. and Fats Domino Ave., Tennessee St. and N. Rampart St., St. Maurice Ave. and Royal St.

Potential Measure	Programming for Youth
Definition	Provide opportunities to youth in the community through educational, recreational, and skill-building programs and activities.
Impacts Addressed	Improves quality of life in the communities by empowering youth and providing youth the opportunity to build skills.
Ties to the Authorization	Addresses an indirect social and cultural impact.
Environmental Justice Indicator Addressed	 EJScreen: Socioeconomic Indicators: Percent Low Income, Under Age 5 Critical Service Gaps: Transportation Access, Broadband Gaps CEJST: Transportation: Transportation Barriers Workforce Development: Unemployment, High School Education, Low Median Income, Poverty
Potential Operational Considerations	What kind of programming is desired? Who could be the local partner to operate the programs?
Origin of Idea	Youth programming was not considered in the 1995/1997 CIMP. Community stewards expressed the desire for youth programming during listening session 1.
Phase 2 Considerations	Additional detail was provided during Phase 2: youth services, spaces, and programs for swimming, music lessons, sports, etc. were noted four times. Ideas to partner with the Music Box Village and New Orleans Career Center were noted.





Potential Measure	Green Infrastructure
Definition	Green infrastructure helps absorb stormwater and flooding and can be incorporated into a community at different scales. Examples could include permeable pavement or surfaces, landscaping or green space to store or infiltrate water, or a wetland or rain garden.
Impacts Addressed	Green infrastructure helps address flooding and climate change concerns. It also can help provide cleaner air and water, diverse habitat, and can increase green space.
Ties to the Authorization	Addresses an indirect impact.
Environmental Justice Indicator Addressed	 EJScreen: Climate Change Data: Flood Risk, Sea Level Rise, 100-Year Floodplain CEJST: Housing: Lack of Green Space, Historical Underinvestment, Housing Cost, Low Income Climate Change: Projected Flood Risk, Expected Building Loss Rate
Potential Operational Considerations	Who could be the local sponsor to manage and maintain the green infrastructure? Where should it be located?
Origin of Idea	Several community stewards expressed the need for green infrastructure during listening session 1 related to concerns about flooding.
Phase 2 Considerations	 Green infrastructure was noted as a need 11 times. These specific locations were mentioned: Bywater: Poland Ave. and Dauphine St., along canal off of N. Rampart St., pedestrian bike/bridge connecting Crescent Park and Holy Cross over canal Lower Ninth Ward: Florida Ave. and Tennessee St., Florida Ave. and Flood St., Florida Ave. and Roffignac St., Jourdan Ave. and N. Rocheblave St., Jourdan Ave. and N. Johnson St., Surekote Rd. near Jourdan Ave./N. Dorgenois St. Holy Cross: Dauphine St. and Sister St., Dauphine St. and Deslonde St., pedestrian bike/bridge connecting Crescent Park and Holy Cross over canal, Dauphine St. and Sister St., Dauphine St. and Deslonde St.

Potential Measure	Climate Change Plan
Definition	A climate action plan is a detailed and strategic framework for measuring, planning, and reducing climate change impacts.
Impacts Addressed	A climate change plan can target addressing a variety of climate change impacts, including greenhouse gas emissions, flooding, severe storms, and more.





Ties to the Authorization	Addresses an indirect impact.
Environmental Justice Indicator Addressed	 EJScreen: Climate Change Data: Flood Risk, Sea Level Rise, 100-Year Floodplain CEJST: Housing: Lack of Green Space, Historical Underinvestment, Housing Cost, Low Income Climate Change: Projected Flood Risk, Expected Building Loss Rate Energy: Energy Cost
Potential Operational Considerations	Who could be a local sponsor to develop and track progress? The City has a Climate Action Plan; is there a need for a localized one?
Origin of Idea	Community stewards expressed the need for a climate change plan during listening session 1 related to concerns about flooding.
Phase 2 Considerations	Concerns about flooding and climate change were documented through 20 formal comments. However, the specific mention of a Climate Change Plan was not brought up during Phase 2.

New Phase 2 Potential Measure	Retail, Restaurants, and Grocery Stores
Definition	Expand retail options, restaurants, cafés, and grocery stores in the communities.
Impacts Addressed	Helps address lack of access to businesses, jobs, food options, and recreation.
Ties to the Authorization	Addresses an indirect social impact.
Environmental Justice Indicator Addressed	 EJScreen: Critical Service Gaps: Transportation Access, Food Desert Health Disparities: Low Life Expectancy, Heart Disease, Asthma, Persons with Disabilities Socioeconomic Indicators: Percent Low Income CEJST: Transportation: Transportation Barriers, Diesel Particulate Matter Exposure, Traffic Proximity and Volume Workforce Development: Low Median Income, Poverty, Unemployment Health: Asthma, Diabetes, Heart Disease, Low Life Expectancy
Potential Operational Considerations	Where are these facilities recommended? Who could be the local sponsor or partner?





Origin of Idea	Feedback included formal comments from the in-person open house and Gather virtual room, and feedback from the interactive activities including the quality-of-life and economic stations.
Phase 2	The need for grocery store options in close proximity was noted nine times.
Considerations	Residents specifically characterized the need for healthy food, affordable options, and local produce. The desire for more restaurants and cafés within the communities was also noted four times. The addition of more retail options was also documented.

New Phase 2	Beautification/Street Cleaning/Streetlights/Wayfinding Signage
Potential Measure	
Definition	Improve the communities through neighborhood clean-up, reduce vacant lots, clean streets, and add streetlights and signage.
Impacts Addressed	Improves quality of life in the communities by beautifying the community and improving aesthetics, safety, and wayfinding in the area.
Ties to the Authorization	Addresses an indirect social and cultural impact.
Environmental Justice Indicator Addressed	 EJScreen: Critical Service Gaps: Transportation Access Health Disparities: Low Life Expectancy, Heart Disease, Asthma, Persons with Disabilities Socioeconomic Indicators: Percent Low Income CEJST: Transportation: Transportation Barriers, Diesel Particulate Matter Exposure, Traffic Proximity and Volume Workforce Development: Low Median Income, Poverty, Unemployment Health: Asthma, Diabetes, Heart Disease, Low Life Expectancy
Potential	Who would be the local sponsor to maintain the street cleaning/
Operational Considerations	beautification program? Who would provide/ maintain streetlights and signage?
Origin of Idea	Feedback included formal comments from the in-person open house and Gather virtual room, and feedback from the interactive activities including the priorities activity and the transportation and cultural resources stations.
Phase 2	Creating a program to keep the streets in the community clean was a new
Considerations	idea in Phase 2. The beautification of St. Claude Ave., including removing
	excess concrete and vacant lots, was mentioned five times. Additional aesthetic improvements included adding street pole banners and
	location signage. Streetlights were also suggested seven times.





New Phase 2 Potential Measure	Adding Fiber-Optic Internet to Communities
Definition	Adding fiber-optic internet connects homes and businesses to faster internet connections.
Impacts Addressed	Adding fiber can help increase property value, attract businesses, add bandwidth, and provide reliability of internet connection, opening up opportunities to work from home.
Ties to the Authorization	Addresses an indirect social impact.
Environmental Justice Indicator Addressed	 EJScreen: Socioeconomic Indicators: Percent Low Income, Unemployment Rate, Less than High School Education Critical Service Gaps: Housing Burden, Broadband Gaps CEJST Housing: Historical Underinvestment, Housing Cost, Low Income Workforce Development: Low Median Income, Poverty, Unemployment, High School Education
Potential Operational Considerations	Who could be a local service provider?
Origin of Idea	Feedback came from the in-person open houses interactive activities including the quality-of-life station and priorities activity.
Phase 2 Considerations	Two comments noted adding fiber-optic internet as an idea.

Economic Opportunities

Potential Measure	Job Skills Training Opportunities; Local Employment Opportunities
Definition	Provide training opportunities that encourage career placement and hire people living in the communities to work on the project construction. This could include welding and other needed crafts/trades.
Impacts Addressed	Training and educating community members to allow them to be a part of the workforce for the new lock, helping address concerns about lack of income and future career growth.
Ties to the Authorization	Water Resources Development Act (WRDA) 1996 Section 844 (b) states, "The Secretary is directed to make a maximum effort to assure the full participation of members of minority groups, living in the affected areas, in the construction of the replacement or additional lock and connecting channels authorized by subsection (a) of this section, including actions to encourage the use, wherever possible, of minority-owned firms."





Environmental Justice Indicator Addressed	 EJScreen: Socioeconomic Indicators: Unemployment, Percent Low Income, Less Than High School Education Critical Service Gaps: Transportation Access CEJST: Transportation: Transportation Barriers Workforce Development: High School Education, Unemployment, Low Median Income, Poverty
Potential Operational Considerations	How will the training be implemented? Who could be the local sponsor to implement it?
Origin of Idea	The 1995 CIMP/ 1997 Evaluation Report, under Economic Opportunity, provides the idea of job skills training. Additionally, the need for economic opportunities was brought up multiple times in the listening sessions, including during the facilitated prioritization exercises and small group discussion.
Phase 2 Considerations	Funding job skills training to prepare youth and other members for the workforce that will be needed was noted as an idea three times. Types of training mentioned include cybersecurity, job placement, programming, welding, engineering, and carpentry. Partnering with schools and trades in the area was noted as a way to do this. Additionally, partnering with Music Box Village was mentioned four times and the New Orleans Career Center at the Sanchez Center was mentioned once. Additional ideas included increasing local employment to allow money to flow back into the neighborhoods. Hiring local contractors and bridge operators were specific ideas mentioned.

Potential Measure	Business Assistance
Definition	This could include seed money for establishing a business assistance/development program, helping businesses with leases, or monetarily compensating businesses affected by construction.
Impacts Addressed	Small business assistance would help address impacts to businesses during construction, including profit loss and staffing shortages.
Ties to the Authorization	Addresses a direct impact; addresses an indirect social and cultural impact.
Environmental Justice Indicator Addressed	 EJScreen: Socioeconomic Indicators: Unemployment, Percent Low Income, Less Than High School Education Critical Service Gaps: Transportation Access, CEJST:





	 Transportation: Transportation Barriers Workforce Development: High School Education, Unemployment, Low Median Income, Poverty, Traffic Proximity and Volume
Potential Operational Considerations	Who could be the local sponsor to run the program? What kind of business assistance is most needed? How and when would businesses be selected? Would we identify impacted businesses in advance and invite them to participate in advance of construction? Is a revolving fund an option for assistance distribution?
Origin of Idea	The 1995 CIMP/ 1997 Evaluation Report, under Economic Opportunity and Community Cohesion, provides the idea of small business assistance. Additionally, the need for economic opportunities, including small business assistance, was brought up multiple times in the listening sessions, including during the facilitated prioritization exercises and small group discussion.
Phase 2 Considerations	Small business development and assistance, including training opportunities, more funding, seed money, grants, and bonding capacity assistance was noted as an idea 13 times. Types of training mentioned include cybersecurity, job placement, programming, welding, engineering and design, and carpentry. Partnering with schools and trades in the area was noted as a way to do this. Additionally, partnering with Music Box Village was mentioned four times and the New Orleans Career Center at the Sanchez Center was mentioned once. Four additional comments noted the importance of increasing local businesses in communities and helping them with incentives. Other ideas included forming a neighborhood board to distribute business grants, subsidizing new construction to attract new businesses, and creating a commercial corridor program.

Potential Measure	Splash Pad/Pool
Definition	Splash pads are outdoor play areas with sprinklers, fountains, nozzles, and other devices or structures that spray water.
Impacts Addressed	Addresses the need for green infrastructure while also providing a reason for people to travel to these communities and support other local businesses.
Ties to Authorization	Addresses an indirect social impact.
Environmental Justice Indicator Addressed	 EJScreen: Socioeconomic Indicators: Unemployment, Percent Low Income, Under Age 5 Critical Service Gaps: Transportation Access CEJST: Transportation: Transportation Barriers Housing: Lack of Green Space





	 Workforce Development: High School Education, Unemployment, Low Median Income, Poverty Climate Change: Expected Population Loss Rate
Potential Operational Considerations	Who could be a local sponsor to run and maintain the facility?
Origin of Idea	The idea for a splash pad was brought up during listening session 1, Breakout B. The discussion was about community facility improvements but pivoted to be about an attraction to draw economic opportunity to the community.
Phase 2 Considerations	This was brought forward as an example in the Phase 2 boards under Economic Opportunities to create an outdoor recreational destination to draw people to the community. Creating a splash pad/pool was noted four times as an idea through two formal in-person comments and two interactive activities. One comment specifically mentioned the desire for a space for youth.

Potential Measure	Homeowner Assistance/Buyouts
Definition	Homeowner assistance could be defined as mortgage assistance for homeowners, financial support for homeowners facing hardships, first-type home buyer programs, or other types of assistance to support and increase homeownership.
Impacts Addressed	Addresses the desire for more homeowners in the community. It also helps mitigate gentrification as improvements are made in the community.
Ties to the Authorization	Addresses a direct impact; addresses an indirect social and cultural impact resulting from the effects of improvements in the community.
Environmental Justice Indicator Addressed	 EJScreen: Socioeconomic Indicators: Percent Low Income, Unemployment Rate, Less than High School Education Critical Service Gaps: Housing Burden CEJST Housing: Historical Underinvestment, Housing Cost, Low Income Workforce Development: Low Median Income, Poverty, Unemployment, High School Education Energy: Energy Cost Climate Change: Expected Building Loss Rate, Expected Population Loss Rate
Potential Operational Considerations	Who could be the local sponsor to maintain the homeowner assistance program? What kind of assistance would be most beneficial?
Origin of Idea	The need for increased homeownership in the community was brought up multiple times in the listening sessions, including during the facilitated prioritization exercises and small group discussion. "Buyouts" was added to





	this item during Phase 2 engagements based on public comments and the similar nature to other ideas within this category.
Phase 2 Considerations	Support for residents facing maintenance issues, home and foundation repairs, and financial challenges to afford them was noted four times. Additionally, purchasing homes from owners who want to sell was mentioned two times. Providing money to households directly and lowering interest rates were two other ideas mentioned. Creating a solar field to subsidize power bills was another idea. One comment noted they would like to see mitigation funds distributed at the beginning of the project.





Potential Measure	Affordable Housing		
Definition	Construct or provide affordable housing options in the community to help residents stay in the communities. Housing options could include single-family houses or multifamily housing for renters or owners.		
Impacts Addressed	Mitigates gentrification as improvements are made in the community, assists home buyers, allows more residents to stay in the community, and mitigates potential relocation impacts.		
Ties to the Authorization	Addresses a direct impact; addresses an indirect social and cultural impact.		
Environmental Justice Indicator Addressed	 EJScreen: Socioeconomic Indicators: Percent Low Income, Unemployment Rate, Less than High School Education Critical Service Gaps: Housing Burden CEJST Housing: Historical Underinvestment, Housing Cost, Low Income Workforce Development: Low Median Income, Poverty, Unemployment, High School Education Energy: Energy Cost Climate Change: Expected Building Loss Rate, Expected Population Loss Rate 		
Potential Operational Considerations	Who could be the local sponsor to run the affordable housing program? What kind of affordable housing is most needed? What resources are most needed surrounding affordable housing to allow people to stay in the neighborhoods ([affordable] housing stock, grants/assistance money for housing, wrap-around services like homebuyer counseling, and financial literacy)?		
Origin of Idea	The need for affordable housing options in the community was brought up multiple times in the listening sessions, including during the facilitated prioritization exercises and small group discussion.		
Phase 2 Considerations	Increasing affordable housing and making homeownership more accessible were noted as formal and informal comments six times. Increasing the number of homes available and increasing Black home ownership were specifically mentioned.		





New Phase 2 Potential Measure	Credit Union		
Definition	Establishing a credit union in the communities could help build stronger and more resilient communities by promoting financial literacy, supporting local, sponsoring community events, and providing loans and grants.		
Impacts Addressed	Credit unions can help address the historic underinvestment and housing burden in these communities by providing lower interest loans and fees.		
Ties to the Authorization	Addresses an indirect social impact.		
Environmental Justice Indicator Addressed	 EJScreen: Socioeconomic Indicators: Percent Low Income, Unemployment Rate, Less than High School Education Critical Service Gaps: Housing Burden CEJST Housing: Historical Underinvestment, Housing Cost, Low Income Workforce Development: Low Median Income, Poverty, Unemployment, High School Education Energy: Energy Cost 		
Potential Operational Considerations	Who could be a local sponsor for establishing the credit union?		
Origin of Idea	Feedback included formal in-person comments from the open houses and interactive activity feedback from the prioritization activity.		
Phase 2 Considerations	Two comments noted establishing credit unions as a favorable community opportunity.		

Cultural Resources

New Phase 2 Potential Measure	Preserve Historical/Cultural Spaces and Neighborhood Character	
Definition	Preserve historically and culturally significant places to maintain neighborhood character.	
Impacts Addressed	Historic preservation promotes education about the past. It helps give a place a sense of identity, builds civic pride, and helps define the character of communities. It can also provide economic opportunity by drawing people to the community.	
Ties to the Authorization	Addresses indirect, social impacts.	
Environmental Justice Indicator Addressed	 EJScreen: Socioeconomic Indicators: Percent Low Income, People of Color CEJST 	





	 Housing: Historical Underinvestment, Housing Cost, Low Income Workforce Development: Low Median Income, Poverty, Unemployment, High School Education
Potential Operational Considerations	Who could be responsible for identifying and preserving the locations?
Origin of Idea	Feedback included formal comments from the open houses and virtual room and in-person interactive activities.
Phase 2 Considerations	14 comments on preserving history were noted. These included preserving historical and cultural spaces, including the Florida Ave. Bridge, Battleground Baptist Church, TEP Center on St. Claude (Old McDonough 19), Bush Park (Fats Domino Ave.), St. Maurice Complex, and using the old lock house as a museum. Comments also included adding historical markers, adding a Hurricane Katrina memorial sculpture walk, and preserving the historic character of the bridge.

New Phase 2 Potential Measure	Oral Histories		
Definition	Preserving resident's stories through oral histories.		
Impacts Addressed	Collecting, preserving, and sharing oral histories transmits knowledge from one generation to the next and enhances our understanding of the past through sharing personal experiences.		
Ties to the Authorization	Addresses indirect, social impacts.		
Environmental Justice Indicator Addressed	 EJScreen: Socioeconomic Indicators: Percent Low Income, People of Color CEJST Housing: Historical Underinvestment, Housing Cost, Low Income Workforce Development: Low Median Income, Poverty, Unemployment, High School Education 		
Potential Operational Considerations	Who could be a local sponsor? How would resident's volunteer or be chosen?		
Origin of Idea	Phase 2 feedback included formal comments from the open houses, interactive activity feedback, and Gather virtual room input.		
Phase 2 Considerations	Two comments noted the desire to preserve history through collecting oral historied from residents. Mentioned topics included faith, art, and music.		





New Phase 2	Public Art		
Potential Measure			
Definition	Displaying public artwork from local artists throughout the communities.		
Impacts Addressed	Public art adds beauty to spaces, educates, and commemorates important events and daily life. It also benefits local artists by providing jobs, exposure, and economic opportunity. It can increase property values and draw people to visit a community.		
Ties to the	Addresses indirect, social impacts.		
Authorization			
Environmental	EJScreen:		
Justice Indicator	Socioeconomic Indicators: Percent Low Income, People of Color		
Addressed	CEJST		
	Housing: Historical Underinvestment, Housing Cost, Low Income		
	 Workforce Development: Low Median Income, Poverty, 		
	Unemployment, High School Education		
Potential Operational Considerations	Who could be a local sponsor or artist? Where is this most desired?		
Origin of Idea	Phase 2 feedback included formal comments from the open houses,		
on Sin on Idea	interactive activity feedback, and Gather virtual room input.		
Phase 2	Two comments noted the desire for public art in the communities, especially		
Considerations	local art. One additional idea was for a Hurricane Katrina memorial sculpture walk.		





Appendix A: Phase 1 Invite and Attendee Lists

August 9, 2023 Listening Session

Attendees

Name	Organization	Neighborhood
Jessica Peterson	Antenna New Orleans	Bywater
Alfredo Perez	Holy Cross Neighborhood	Holy Cross
	Association	
Bette Perez	Holy Cross Neighborhood	Holy Cross
	Association	
Gaynell Brady	L9WHA	Lower Ninth
Keisha Henry	L9EDD	Lower Ninth
Otis Tucker	L9EDD	Lower Ninth
CJ Marbley	New Orleans East Hospital	Lower Ninth
Daneeta Jackson	Marigny Neighborhood	Maringy/Upper Ninth
Fred Goodrich	N/A	St. Claude
Teresa Reiger	Elan Ministries	St Claude
Katherine Prevost	Bunny Friend Neighborhood	Upper Ninth
	Association Incorporated	

RSVPs that did not attend:

Name	Organization	Neighborhood
Michael Hecht	GNO Inc	Citywide
Daniel Green	St. Maria Goretti	Citywide
Lang Le	Viet	City Wide
Elizabeth Soychack	Climate Reality Project	Citywide
Josh Benitez	Common Ground Relief	Lower Ninth
Charlotte Clark	Common Ground Relief	Lower Ninth
Willie Calhoun	Lower Ninth Neighborhood	Lower Ninth
	Association	
Arthur Johnson	Lower Ninth Center for	Lower Ninth / Bywater
	Sustainable Engagement &	
	Development	

Key Staff:

Name	Organization	Role
Lauren Boudreaux	Bright Moments	Hostess
Timolynn Sams	Bright Moments	Facilitator
Morgan Valerie	Bright Moments	Facilitator
Amy Livingston	CDM Smith	Notetaker
Jessica Addison	CDM Smith	Notetaker
Nikolaus Richard	USACE	Subject Matter Expert





Matt Roe	USACE	Subject Matter Expert

August 10, 2023 Listening Session

Attendees

Name	Organization	Neighborhood
Tap Bui	SONG Community Dev. Corp	Citywide
Ronald Coleman	NAACP	Citywide
Kalie Falls	Musicians Clinic	Citywide/Lower Ninth
Marie Farve	Total Community Action	Citywide/Bywater
Scott Howard	NOLA Parks for All	Citywide
John Koeferl	Citizens Against Widening the Industrial Canal (CAWIC)	Citywide
LouAnne White	Louvis Services	Citywide/Lower Ninth
Peter Waggoner	Greater New Orleans Inc	Citywide
Jeff Treffinger	CAWIC	Holy Cross
Rollin Black	Lower 9 Center for Sustainable Engagement & Development	Lower Ninth
Tyrone Jefferson	Abundant Life Tabernacle	St. Claude
Josh Lewis	Situated Ecologies	Other

RSVPs that did not attend

Name	Organization	Neighborhood
Bradon Boutin	Neighborhood Engagement	Citywide
Jessica Dandrige	The Water Collaborative of Greater	Citywide
	New Orleans	
Fred Luter, Jr.	Franklin Avenue Baptist Church	Citywide
Tyronne Walker	Urban League	Citywide
Margurerite Doyle-Johnson	Upper Ninth Ward Florida	Upper Ninth Ward
	Association, INC	

Key Staff

Name	Organization	Role
Lauren Boudreaux	Bright Moments	Hostess
Timolynn Sams	Bright Moments	Facilitator
Morgan Valerie	Bright Moments	Facilitator
Amy Livingston	CDM Smith	Notetaker
Jessica Addison	CDM Smith	Notetaker
Nikolaus Richard	USACE	Subject Matter Expert
Matt Roe	USACE	Subject Matter Expert





Appendix B: Phase 1 Listening Session Materials

Boards available in person, in handout, and online



COMMUNITY OPPORTUNITIES PLAN OF ACTION

LEARN MORE



http://gather.cdmsmith.com/v/YbjN3GAnqA7





AskTheCorps@usace.army.mil



504-862-2201

STAY TUNED! OPPORTUNITIES TO ENGAGE THROUGH FALL 2023



THANK YOU





COMMUNITY VISIONING: LOWER NINTH WARD

As of August 2023

What do you envision for your community in ten years?











COMMUNITY IMPROVEMENT IDEAS OVERVIEW

As of August 2023

Place three dots on your top community improvement ideas









COMMUNITY OPPORTUNITIES PLAN OF ACTION

As of August 2023

Mississippi



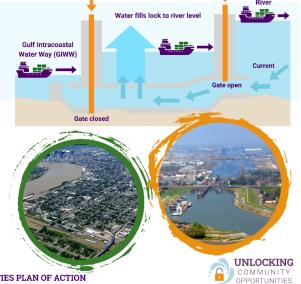
A lock is like a water elevator for boats, ships, and other vessels to travel between water bodies with different water levels. The lock has a chamber with gates on both sides. The sealed chamber can be filled with water or emptied to raise or lower vessels to match the water level on either side of the lock. This allows the vessel to either climb or descend as it travels upstream or downstream. Locks allow boats, ships and other vessels to travel between waterways.

What is the Inner Harbor Navigation Canal (IHNC) Lock Replacement Project?

The IHNC Lock allows for passage between the Gulf Intracoastal Waterway and the Mississippi River. The lock was constructed in 1923. To better handle today's needs, this project would:

- Replace the existing lock within the Industrial Canal to create a modern, reliable, and more efficient water passage
- · Re-align flood walls and other flood risk management infrastructure in the project area as necessary
- · Replace the St. Claude Avenue Bridge over the existing canal

The U.S. Congress has authorized the U.S. Army Corps of Engineers (Corps) to complete this project.



H

COMMUNITY OPPORTUNITIES PLAN OF ACTION

COMMUNITY OPPORTUNITIES PLAN OF ACTION

As of August 2023

What is the Community Opportunities Plan of Action?

As part of the lock replacement project, funds will be available to build new features or implement other measures to address community needs and bolster community resiliency and quality of life in the surrounding neighborhoods to help offset impacts caused by the lock replacement.

The Community Opportunities Plan of Action will include a series of community listening sessions, meetings, and outreach to share accurate information about the lock replacement project with the adjacent neighborhoods and to gather community input and ideas about what projects and programs these neighborhoods would like to see implemented to increase community well-being, resiliency, and quality of life. The Corps wants your input to better understand your community's needs to help shape these special quality-of-life investments.



How will community improvements be selected?

The Corps will consider the following factors when developing the Plan and selecting community improvements:

- Would the community improvement address an impact (direct or indirect) of the lock replacement?
- How long would the community benefit?
- · How many community members would benefit from the community investment?
- Would the community improvement be a better fit as part of the Traffic Mitigation Program that is also authorized as part of the lock replacement?
- Could the project be technically or physically constructed? How would it be managed?



Your input will help us better understand how the proposed community improvements meet these criteria. Please provide your initial input by August 23, 2023!





H





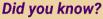
COMMUNITY OPPORTUNITIES PLAN OF ACTION

As of August 2023

Why is the Inner Harbor Navigation Canal (IHNC) Important?

- Provides critical water passage for shipping in the U.S.
- Joins some of the busiest and most important waterways for the U.S. economy
- Provides economic benefit for New Orleans, Louisiana and the U.S.
- Allows boats, ships, and other vessels, assisted by tug boats, to pass from the Gulf Intracoastal Waterway (GIWW) to the Mississippi River





It would take an additional 17 days of transit time without the ability to pass through the IHNC



COMMUNITY OPPORTUNITIES PLAN OF ACTION



COMMUNITY IMPROVEMENT IDEAS OVERVIEW

As of August 2023

Improvement Ideas

Are these ideas for community improvements relevant? Which are most important for your community? Other suggestions?



Noise Reduction

Monitoring noise, soundproofing houses, optional temporary relocations for residents



Transportation and Traffic Improvements

Signal improvements, message boards, incident management, road resurfacing, school crossing guards, traffic control officers, increasing local/regional community transportation options



Quality of Life Improvements

Greenspace/parks/recreational areas, lighting, landscaping, aesthetic treatments, walking/biking paths, observation decks, community farms



Economic Opportunities

Skills training, tuition grants, hiring locally, compensation for businesses



Cultural Resources Documentation

Historic documentation, brochures, commemorative markers, recordings of oral histories, historic displays



UNLOCKING COMMUNITY OPPORTUNITIES







QUALITY OF LIFE

As of August 2023

Quality of Life Ideas

Are these ideas for community improvements relevant? Which are most important for your community? Other suggestions?



Greenspace & Recreational Areas

Open fields, ball fields, bike/walking paths, playground facilities, tot lots, community gardens, etc. What kind of recreational areas would you like to see?



Landscaping/Tree Planting

Where would you like to see landscaping in your community?



Observation Decks

Located on floodwalls with displays and benches



Neighborhood Revitalization/ **Clearing Vacant Lots**



Lighting

Where would you like to see additional lighting?



Multi-Use Path

Walking and biking path Where would this be most beneficial?



Aesthetic Treatments to Structures

Use of textured surfaces on exteriors of floodwalls, bridge approaches, and piers



Enhancing Youth Engagement

After-school/summer programs



COMMUNITY OPPORTUNITIES PLAN OF ACTION



THE PROPERTY HAS LEEN PLACED ON THE

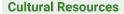
NATIONAL REGISTER OF HISTORIC PLACES DY THE PRITTED STATES

department of the interio



CULTURAL RESOURCE DOCUMENTATION IDEAS

As of August 2023



Are these ideas for community improvements relevant? Which Cultural Resources are most important for your community? Other suggestions?



Historic Documentation

Document structures with historical significance How would this history be best documented? Would online documentation, such as a storymap, be of interest?



Historic Displays and Brochure

Display components of the old lock/bridge and maritime history; brochure on the lock and communities Where would you like to see this type of display?



Oral Histories

Document structures with historical significance Would you like to participate in this? Do you know someone who should participate? Where and how should these be documented?



Commemorative Markers

Commemorate the old lock and bridge with historic markers and illustrate important history Where would you like to see this type of display?











CONSTRUCTION NOISE REDUCTION

As of August 2023

Noise Reduction

Are these ideas for community improvements relevant? Which are most important for your community? Other suggestions?



Monitor Noise Levels

Monitor and limit noise from construction site



Soundproofing

Residential or commercial structures may be provided soundproofing through added insulation or air conditioning to avoid being open during construction



Use of Noise Suppressors

Quieter equipment, remote deployment or isolation of equipment, and placement of baffle walls or sound absorption



Optional Temporary Relocations

Residents could be voluntarily temporarily relocated during periods of high noise



Construction-Specific Routes

Construction vehicles may be routed along specific roadways to help manage noise



COMMUNITY OPPORTUNITIES PLAN OF ACTION





TRANSPORTATION AND TRAFFIC

As of August 2023

Transportation and Traffic Ideas

Are these ideas for community improvements relevant? Which are most important for your community? Other suggestions?

Opportunities will be reflected in the Transportation Mitigation Plan



Synchronization of Signals

Improve signal timing for better traffic flow Which signals could benefit from this?



Resurfacing and Drainage Improvements

Resurface local streets that will serve construction traffic and improve drainage on each side of the canal



Message Boards

Help inform commuters of problem areas before they encounter them

Are there other more useful methods to inform the community?



School Crossings

Provide additional school crossing guards on each side of the canal during bridge construction



Incident Management Plan

Have police and trucks on standby during peak traffic hours for accident reporting and response



Traffic Control Officers

Provide officers to facilitate traffic flow through bridge construction areas











EMPLOYMENT, BUSINESS, AND INDUSTRY

As of August 2023

UNLOCKING COMMUNITY

Economic Ideas

Are these ideas for community improvements relevant? Which are most important for your community? Other suggestions?



Skills Training and Grants

Program to expand the skilled labor workforce Are you interested or do you know someone who may be interested in training? What kind?



(§) Monetary Compensation

For commercial establishments who can demonstrate a decline in sales, tuitions, rents (Includes businesses, schools, and landlords)



8 Business Assistance Program

Seed money to establish a program to be implemented with a local sponsor like a city or university



Local Hiring

Give preference to hire residents from within the surrounding

Are you interested or do you know someone who may be interested in a job?











Appendix C: Phase 1 Feedback

Formal In-person Comments



NAME:	CERED	Goodrich	di .
NAME.	First Name	Last Name	
ORGANIZATION:	1		
ADDRESS:	1875 BARTHOLONEW Street/Route	SA. NEW ORLEANS LA City State	₹ Zip Code
NEIGHBORHOOD:	Bywater Holy Cross	Lower Ninth Ward 🛭 S	t. Claude UPPER 971
PHONE NUMBER:	504-810-3239		
EMAIL ADDRESS:	NOLAGOT @gmail.		
	Please check box if you wish to r	eceive project updates via ema	iil 🗵
1. SAFETY	community policing		
T 12.13	STREET LIGHTING		
3. TN1800E0	STREET CIGHT		
Additional Comments			
CONSIDERAT	ION FOR THE HEAL	TH AND WELL BE	INC)
OF THOSE	MOST IMPACTED B	y THE PROJECT	
MUST BE	THE NUMBER OF	UE PRIORITY	
		9 Dec	
	_		





NAME:	Gay nell First Name	Brady	me	
ORGANIZATION:	Lower of War	d Honeou	enership A	SOCE
ADDRESS:	Street/Route	City	State Zip Code	
NEIGHBORHOOD:	Bywater Holy Cross	Lower Ninth Ward	St. Claude	
PHONE NUMBER:	504 943-600	0		
EMAIL ADDRESS:	director 01	9Wha.on	9	
	Please check box if you wish to I	eceive project updates	s via email 🔲	
What are Three Priorit 1. 2. 3. Additional Comments	ties for Improvements Needed I	n Your Neighborhoo	od?	





NAME:	Keisha Henry
	First Name Last Name
ORGANIZATION:	Lower nineth ward Economic development Dist
ADDRESS:	914 Flood St New Orleans LA 7011 7 Street/Route City State Zip Code
NEIGHBORHOOD:	Bywater Holy Cross Lower Ninth Ward St. Claude
PHONE NUMBER:	504 430-8158
EMAIL ADDRESS:	Please check box if you wish to receive project updates via email
What are Three Priori	ities for Improvements Needed In Your Neighborhood?
	mic Development
	portation
Additional Comments	August 29th
DHOW do you would no lon	y increase confidence that the neighborhood
3 Transpante	ort small business to service, survive.
^	substaining the neighborhood.
	×





NAME:	First Name Last Name
ORGANIZATION:	New Orleans East Hospital
ADDRESS:	56 D ROAD Blue Non Orders LA 7012 Street/Route City State Zip Code
NEIGHBORHOOD:	☐ Bywater ☐ Holy Cross ☐ Lower Ninth Ward ☐ St. Claude
PHONE NUMBER:	504592-6620
EMAIL ADDRESS:	Courtney. Marbley & LCMC Health. Ong
	Please check box if you wish to receive project updates via email
What are Three Prioriti	es for Improvements Needed In Your Neighborhood? NE Support Sas
2. Christin	Smoonly And housen Scality
Additional Comments	
	<u>'</u>





NAME:	Jessica First Name	Last	Name
ORGANIZATION:	Antenna/P	aper Mac	line
ADDRESS:	Street/Route	and Are City	NOLA 7017 State Zip Code
NEIGHBORHOOD:	Bywater Holy Cross	Lower Ninth W	ard St. Claude
PHONE NUMBER:	504-255-		
EMAIL ADDRESS:	publications Go	antenna-u	lovks
	Please check box if you wish	to receive project upd	ates via email
1. Transpor 2. investment 3. Hrusingt Additional Comments Plans be -	ies for Improvements Needer teation: billy / wall to business as to business as to business as to business as to business and parent of the roll of th	11. 1000	pliance cccss already exsist
	-		





NAME:	But Perez
ORGANIZATION:	Hog Crap Heyhords
ADDRESS:	Street/Route City State Zip Code
NEIGHBORHOOD:	Bywater Holy Cross Lower Ninth Ward St. Claude
PHONE NUMBER:	707-696-5310
EMAIL ADDRESS:	peter peveza contents net Please check box if you wish to receive project updates via email
What are Three Priorit	ies for Improvements Needed In Your Neighborhood?
1. Zin	and Since the former dues
2. <u>CCC</u> 3. In	nip start
- 1	Polin Supstit.
Additional Comments	
Mininge	Attal dosen.
	
	·







NAME:	First Name	Falls Last Name
ORGANIZATION:	1.11	Musicians Chinic
ADDRESS:	Street/Route	City State Zip Code
NEIGHBORHOOD:	Bywater Holy Cross L	ower Ninth Ward St. Claude
PHONE NUMBER:	504-444-2309	
EMAIL ADDRESS:	communityoutream	1 2
	Please check box if you wish to receive	e project updates via email 🔟
What are Three Priorit	ies for Improvements Needed In Yo	ur Neighborhood?
1. impao	t, how will the budge	As be determined
2. INVES	thent in communiti	es, local businesses
Additional Comments	acless to other	lones.
	we have more of	
1 3099684	ld be be great	The state of the s
	comprehensive	
techno	I side of the pr	1
1.0.11	The to hear abo	
	ons to the problem	





NAME:	Lou Anne	White	
	First Name	Last Name	
ORGANIZATION:	Louvis Services		
ADDRESS:	4035 Washington a	City State Zip Co	26101
	Street/Route !	City State Zip G	Jue
NEIGHBORHOOD:	Bywater Holy Cross L	ower Ninth Ward St. Claude	
PHONE NUMBER:	504-605-4055		
EMAIL ADDRESS:			
	Please check box if you wish to receive	ve project updates via email	
What are Three Drievit	ies for Improvements Needed In Yo	ur Noighborhood?	
	1	di Neighborhood:	
	housing + # residents	in de dessa toma	intented
laiv I	businesses + econom	1 11	210 0 0
all & 3. Impure	infrastructure streets,	garsage pickup Ti	Thouse
Additional Comments			
We are deve	loping howsing in H	he lower 9 +	
concened as	int the impact of	this project.	
Will Devole	unt to more in L	1; will	
companies h	out to invest.		
The message	out in the country	is that New Orl	eans
will to des	sapear, be under wa	ter eventually. Is	, the
the best use	y resmuces.		
1 1 . 6 (DO 0.0 4/1/1	1-1-0/10/ #	





NAME:	JEFFREY	TREFFINARA
IVAIVIE.	First Name	Last Name
ORGANIZATION:		
ADDRESS:	2617 ARAND ROWTE Street/Route	ST. Jolfel H.O., LA 70119 City State Zip Code
NEIGHBORHOOD:	Bywater Holy Cross	Lower Ninth Ward St. Claude
PHONE NUMBER:		
EMAIL ADDRESS:	jtreffinger@c	receive project updates via email
	ies for Improvements Needed	
	BUDRETS FOR TAR	
The state of the s	A FUNDE FOR BUD	
Additional Comments	notes is being off	
		TION EFFORTS DETERMINED
AND BY W		
- netar HAP	PERS WITH BREAK	BUDGET SHORTFALLS
ARE THE	ER PABLIC/LOR PA	etherships ?
	APE TH	ESE POSSIBLE.
- BEST SCR		OJECT OUT OF URBAN
1	0	- A-WALL ATED + EVELIEUE





NAME:	Jo 14N First Name	KOET 形成し Last Name	_
ORGANIZATION:	CAWIC		_
ADDRESS:	Street/Route	City State Zip Code	_
NEIGHBORHOOD:	Bywater Holy Cross	Lower Ninth Ward St. Claude	
PHONE NUMBER:	0.1		
EMAIL ADDRESS:	John Koefer 1	gmail com.	
	Please check box if you wish to red	ceive project updates via email	
1. RISK	J-ABILITY	Your Neighborhood? SMBNT OF LOCK PO	
Additional Comments DANGBRO	US UNDBATAKING	(LOCK PROJECT) WAR	EAR.
11.11.11	11 11 11 CT (USIOECI	FIED BY DRATBOY	1R
ITS MITT	GATION THAT IS A	OT BASED ON TRUE	
MAYBE BE	3CAUSE TOO COS	TLY FOR PROJEC	, T.
THAT 15	PROJECTS FEAT	RX R PROJECT THI	97
AVOIDS TI	415 AND 15 A	ABSORBED IN ITS	OWN
150 LATED C	ONSIDBRATION,	YET A HISTORY O	F SD
MRGO +	PROBLEMS FOR	POOR DISADVANTAG	10 1





NAME:	First Name	Last Name
ORGANIZATION:	NAACP	
ADDRESS:	Street/Route	City State Zip Code
NEIGHBORHOOD:	Bywater Holy Cross Low	er Ninth Ward 🔲 St. Claude
PHONE NUMBER:	504-975-4901	
EMAIL ADDRESS:	Coleman 7 Colem	
	Please check box if you wish to receive p	project updatės via email
What are Three Priorit 1. Solar 2. Comp	ies for Improvements Needed In Your IND REIN VEST MEN - INVESTMENT AND MUNITY INVOLEMENT	Stornee
Additional Comments	60-110-41:	
UKGENT	Orre Heath	
UKBAN	Sustriumle tarm	MINS
		-





NAME:	A	FRODO	PERFOR	
		First Name	Last Nar	ne
ORGANIZATION:		Holy Cross,	Noghbonhood &	4 SOC
ADDRESS:	4910	Dauphine ST	NOLA	70117
	S	treet/Route	City	State Zip Code
NEIGHBORHOOD:	Bywater	Holy Cross	Lower Ninth Ward	St. Claude
PHONE NUMBER:		207-480-	4418	
EMAIL ADDRESS:	ad	hpeneze cox	INET	/
			eceive project updates	via email 🔟
What are Three Prioriti	ies for Improv	ements Needed Ir	Your Neighborhoo	od?
1. Economic	DEVELOPN	NONT		
2. VACANT LOT ABATEMENT				
3. BETTER Adopcing or behalf of RESIDENTS OF LOWOR NINE				
		()		VIIIC
Additional Comments				
Not Fraing the whole consmuction it is hard to envision what mitigation would look like				
to Envision what mitigation would look like				
and not knowing how much monty is being dedicated to this effort.				
dedicated.	to Ilis	effort.	0	8
		- (lort		Н





NAME:	Tyrane Jefforson
	First Name Last Name
ORGANIZATION:	About life Tabernacle
ADDRESS:	1701 Frankling Avo. New Orleans, La. 70109 Street/Route City State Zip Code
	Street/Route City State Zip Code
NEIGHBORHOOD:	Bywater Holy Cross Lower Ninth Ward St. Claude
PHONE NUMBER:	5041 421-4124
EMAIL ADDRESS:	Deffministries 20 nd. com
	Please check box if you wish to receive project updates via email
	ies for Improvements Needed In Your Neighborhood?
1. Stree	ets
2.	FF:+:
3.	
Additional Comments	
47	
	*







NAME:	MARIE FARVE First Name Last Name				
ORGANIZATION:	TCA (For Thelma French)				
ADDRESS:	1829 MAZAN 1 St NO LA JOILZ Street/Route City State Zip Code				
NEIGHBORHOOD: PHONE NUMBER:	Bywater Holy Cross Lower Ninth Ward St. Claude Uper 9th Word 504-957-244/				
EMAIL ADDRESS:	Mbfarve@yahov.com for				
	Please check box if you wish to receive project updates via email				
Name and the C	tFrench 11@ COD, Net				
1. Upon ingromentisthe bock plan; With home be moved 2. It fant emporary relicated; Where?? 3.					
Additional Comments					
	*				





NAME:	First Name Last Name	
ORGANIZATION:	Song Community Revelopment Corporation	
ADDRESS:	Street/Route / City State Zip Code	
NEIGHBORHOOD:	Bywater Holy Cross Lower Ninth Ward St. Claude	Jew Means
PHONE NUMBER:	(504) 233-2313	UNIF
EMAIL ADDRESS:	tap @ songclc.org	
	Please check box if you wish to receive project updates via email	
What are Three Prioriti 1. MMMUMIN 2	ies for Improvements Needed In Your Neighborhood? 4 Sund for Ima-Rom Wyacts (changing of fels, toils,	etr.)
Additional Comments		



Gather Virtual Room Comments

ID	Entry Date	Neighborhood	Comment
----	-------------------	--------------	---------

W1	8/15/2023	Bywater	Are these ideas for community improvements relevant? Yes. But they have nothing to do with the lock replacement. Documents state that the two most important issues are
			navigation and the U.S. economy. Neither of these things are of interest to our communities. If we cannot withstand the 10+ years of this project with no consideration to climate change, then we won't be around to appreciate these benefits.
			Here are some things we'd like to know before we even get into the mitigation grab:
			* assurances that there will be no flooding risks due to poor planning and engineering (cf. MR-GO)
			* is there a real plan for hurricanes and flooding during all parts of this project? What is it? * Transparency: what is the project? As it stands now, it's a
			complete environmental disaster. * CLIMATE CHANGE is not even mentioned in these documents
			nor any other document I've read about this project. It's almost as if the Corps is not aware of Climate Change. How are you adapting to the reality of climate change? How will the plan change if climate change escalates, which it is already doing at the moment.
			* I would like to see this plan follow the 17 UN sustainable goals for economic development:
			https://www.un.org/sustainabledevelopment/climate-change/
			Really, the most important thing is adaptation to climate change and sustainability. There is simply nothing about that in the Corps plan. And the fact that it is not mentioned means that the Corps does not have the community's best interest at heart. The documentation provided talks about the US economy and navigation.
			Which are most important for your community?
			Sustainability. Not to flood. People before profits.





Do you have other suggestions?

Leave the lock alone. If barges can't fit, go around. If it takes an additional 17 days, too bad. Surely, the loss of 17 days is less cost than continuous flooding and environmental damage that U.S. tax payers will endure.

Stop this project. It's absolutely ridiculous. It's not necessary. Instead of serving a for profit industry, start serving the neighborhoods that have borne the brunt of failed corps projects.

It's all hands on deck now. Stop trying to bribe us with a future that may or may not come, and deal with the problems this whole system has created.



W2	8/15/2023	Bywater	In their video, the corps literally said that the reason to do this was because it takes 17 days longer for barges to go around when the old lock is closed for repair. The benefits the video cited were "US economy" and "navigation." I really don't see the necessity of this project except for profit. The Corps would be putting lives in danger so that the navigation industry can make more money. In my opinion, literally everyone can go around, and we don't have to spend this billion. We could spend it instead on shoring up our flood protection and all of the cool things promised in these sessions. But, we simply do not need to replace this lock. Plus, that 17 days? It's going to shorten as climate change turns more of our land into water. Has anyone done research into how climate change will inevitably affect this project? In this meeting we were continuously assaulted with the mantra to "think long term." I would argue that is the Corps that is not thinking long term. How can you completely ignore climate change? "The impact of rising seas is already creating new sources of instability and conflict," said UN Secretary-General António Guterres, who opened the meeting. Noting that some nations' coastlines have already seen triple the average rate of sea level rise, he warned that, in the coming decades, low-lying communities — and entire countries — could disappear forever."
W3	8/15/2023	Lower Ninth, Bywater	My business is directly next to the lock. I am very concerned about potential noise. Noise levels during previous lock construction projects has been unbearable, and this current project is much larger in scope. I highly recommend they build their bigger lock elsewhere.





W4	9/11/2023 12:17	Lower Ninth Ward, Bywater	Nice try with your fancy PR spin for this project. I have all the information I need posted on the USACE. This project is not viable. People have serious concerns you are not addressing. It's all a pr stunt. Keep spending all this money on fancy looking presentations but we know this project only satisfied waterways industry and will do nothing for the communities affected. Why aren't you having public meetings anymore? Is it because you think public meetings create a mob mentality as found in the User Board minutes? Do you not like pushback and real community input that will disrupt your fantasy of a new lock?
W5	9/11/2023 12:18		This project only benefits industry. An industry that will be affected by drought and will shrivel up.
W6	9/11/2023 12:36	Lower Ninth Ward	None of these questions pertain to how most of the neighborhood feels: WE DO NOT WANT THIS PROJECT. IT ONLY BENEFITS INDUSTRY. WE WILL FIND WAYS TO RESIST.
W7	9/11/2023 12:49		There has been authorization but no funding of the actual construction since 1956. The only funding this project has received are these wasteful studies and PR campaigns. Can you explain why this project has not been funded other than these studies done every 10 years?





Appendix D: Phase 2 Materials



COMMUNITY OPPORTUNITIES PLAN OF ACTION

LEARN MORE



http://gather.cdmsmith.com/v/YbjN3GAnqA7



AskTheCorps@usace.army.mil







504-862-2201

LEARN UPDATES AND SHARE YOUR INPUT HERE!



THANK YOU



COMMUNITY OPPORTUNITIES PLAN OF ACTION

As of August 2023

What is a lock?

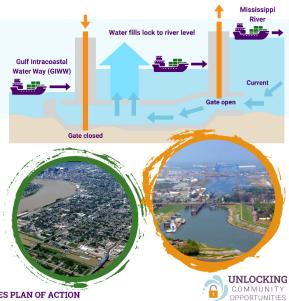
A lock is like a water elevator for boats, ships, and other vessels to travel between water bodies with different water levels. The lock has a chamber with gates on both sides. The sealed chamber can be filled with water or emptied to raise or lower vessels to match the water level on either side of the lock. This allows the vessel to either climb or descend as it travels upstream or downstream. Locks allow boats, ships and other vessels to travel between waterways.

What is the Inner Harbor Navigation Canal (IHNC) Lock Replacement Project?

The IHNC Lock allows for passage between the Gulf Intracoastal Waterway and the Mississippi River. The lock was constructed in 1923. To better handle today's needs, this project would:

- · Replace the existing lock within the Industrial Canal to create a modern, reliable, and more efficient water passage
- Re-align flood walls and other flood risk management infrastructure in the project area as necessary
- · Replace the St. Claude Avenue Bridge over the existing canal

The U.S. Congress has authorized the U.S. Army Corps of Engineers (Corps) to complete this project.











COMMUNITY OPPORTUNITIES PLAN OF ACTION

As of August 2023

What is the Community Opportunities Plan of Action?

As part of the lock replacement project, funds will be available to build new features or implement other measures to address community needs and bolster community resiliency and quality of life in the surrounding neighborhoods to help offset impacts caused by the lock replacement.

The Community Opportunities Plan of Action will include a series of community listening sessions, meetings, and outreach to share accurate information about the lock replacement project with the adjacent neighborhoods and to gather community input and ideas about what projects and programs these neighborhoods would like to see implemented to increase community well-being, resiliency, and quality of life. The Corps wants your input to better understand your community's needs to help shape these special quality-of-life investments.



How will community improvements be selected?

The Corps will consider the following factors when developing the Plan and selecting community improvements:

- Would the community improvement address an impact (direct or indirect) of the lock replacement?
- · How long would the community benefit?
- · How many community members would benefit from the community investment?
- · Would the community improvement be a better fit as part of the Traffic Mitigation Program that is also authorized as part of the lock replacement?
- Could the project be technically or physically constructed? How would it be managed?



Your input will help us better understand how the proposed community improvements meet these criteria.





COMMUNITY OPPORTUNITIES PLAN OF ACTION

As of August 2023

Why is the Inner Harbor Navigation Canal (IHNC) Important?

- Provides critical water passage for shipping in the U.S.
- · Joins some of the busiest and most important waterways for the U.S. economy
- · Provides economic benefit for New Orleans, Louisiana and the U.S.
- Allows boats, ships, and other vessels, assisted by tug boats, to pass from the Gulf Intracoastal Waterway (GIWW) to the Mississippi River

Did you know?

It would take an additional 17 days of transit time without the ability to pass through the IHNC





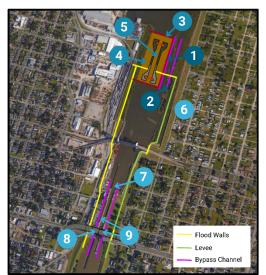






IHNC LOCK REPLACEMENT CONSTRUCTION PHASING

As of December 2023



Construction Phasing Minimizes Impacts

1. Install Outer Wall of Cofferdam at New Lock Site

2. Dredge Bypass Channel*

3. Install Remainder of Cofferdam

4. Unwater New Lock Site

5. Construct New Lock

6. Remove Cofferdam and Backfill

7. Construct Flood Walls and Levee

8. Construct New St. Claude Avenue Bridge**

9. Demolish Existing Lock and Bridge**

 $^{\pm} \text{USACE}$ will address any dredge material that is unfit to cast back into the existing waterways.

**The new St. Claude Avenue Bridge will be built before demolishing the existing bridge. The St. Claude Avenue Bridge will remain open during construction.



SCHEDULE IS SUBJECT TO CHANGE

COMMUNITY OPPORTUNITIES PLAN OF ACTION





CONSTRUCTION NOISE AND VIBRATION IMPACTS

As of December 2023

WHAT IS A DECIBEL?

A decibel (dB) is the unit of measurement for how loud a sound is.



Normal Conversation 50-65 dB



Vacuum 75 dB



Garbage Truck 100 dB

Existing neighborhood noise levels range from 50 to 99 dB depending on time of day

NOISE MODELING INCLUDED:

A noise model was constructed to forecast the level of noise in the surrounding areas during construction.











Construction Activities

NOISE IMPACTS

The noise model estimated the number of noise receptors that may experience noise levels over 75 dB, which is considered unacceptable for residential areas by the U.S. Department of Housing and Urban Development.











How the Corps Minimizes Construction Noise



Monitors Noise Levels and Vibrations

Monitors vibrations associated with pile driving, earthwork operations, and other construction activities likely to cause high vibration levels



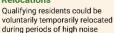
Limits Construction to 7:00 a.m. and 7:00 p.m.



Uses Construction-Specific Routes



Provides Temporary Relocations





Soundproofs Soundproofing through insulation or temporary acoustic sound walls



Based on March 2019 assessment









TRANSPORTATION AND TRAFFIC IMPACTS

As of December 2023



TRAFFIC IMPACTS WITH NEW LOCK ARE LIMITED

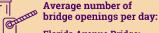


Existing curfews for bridge openings will be maintained with the new lock:
6:30 a.m. - 8:30 a.m.
3:30 p.m. - 5:45 p.m.



The new St. Claude Avenue
Bridge will be built before
demolishing the existing bridge.
The St. Claude Avenue Bridge
will remain open during
construction with short-term
closures that would be
messaged to the public.





Florida Avenue Bridge: Current: 23.2 openings With New Lock: 17 openings

Claiborne Avenue Bridge: Current: 4.5 openings With New Lock: 8.6 openings Openings are seasonal and dependent on river level changes

St. Claude Avenue Bridge: Current: 23.2 openings With New Lock: 17 openings



Maximum wait time sitting in traffic is currently 7-10 minutes for all bridges and would remain the same with the new lock.

Results are preliminary and the final data is under review



COMMUNITY OPPORTUNITIES PLAN OF ACTION





TRANSPORTATION AND TRAFFIC IMPROVEMENTS

As of December 2023



The Corps uses the following traffic procedures with any construction project:



Message Boards

Help inform commuters of problem areas before they encounter them



Traffic Control Officers

Provide officers to facilitate traffic flow through bridge construction areas

Note: The St. Claude Avenue Bridge will remain open during construction. The new bridge will be built before demolishing the existing bridge.

Potential Community Opportunities

We heard the community wants easier access across the canal and safer transportation within the communities. What could this look like?*



Expanded Walkways and Bicycle Paths

Provide additional sidewalks and bicycle paths as transportation options within the communities, including across the new bridge



Additional Public Transit

Coordinate with the Regional Transit Authority (RTA) to provide additional services, bus shelters, etc.



ADA-Compliant Transportation

ADA-accessible transportation options or accommodations, such as sidewalks, paratransit, accessible van/bus service line, etc.



Traffic Control Cameras

Install traffic control cameras at lights to monitor real-time traffic information at problematic intersections



*The Corps heard many ideas from the community. These are some ideas the Corps is exploring to move forwar









RESIDENTIAL RIGHT-OF-WAY IMPACTS

As of December 2023



WHY IS RIGHT-OF-WAY NEEDED?

The St. Claude Avenue Bridge is part of the existing lock structure, so it would also be demolished. When replaced, it would need to meet U.S. Coast Guard requirements.

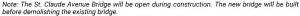
ANTICIPATED RESIDENTIAL IMPACTS

The current bridge and ramp design would impact three homes. The number and location of anticipated residential impacts have not changed since the last design proposed in 2019.



Potentially Impacted Residential Properties









COMMUNITY OPPORTUNITIES PLAN OF ACTION



QUALITY-OF-LIFE IMPROVEMENTS

As of December 2023



We heard the following ideas from community stewards. Which are most important for your community? Other suggestions? Who could be a local sponsor? Describe how you think these could be most successful.*



Urban Community Garden

Create community gardens in public spaces shared between community members



Parks, Open Space, Playgrounds

Dedicate space to recreational use and the natural landscape



Plantings

Remove invasive species in the Central Wetlands and encourage more native plantings to create more natural flood barriers



Climate Change/Green Infrastructure

Enhance local climate change efforts by adding green infrastructure



Healthcare Access

Promote healthcare opportunities (urgent care, emergency care center, or something similar) within the communities



Programming for Youth

Provide opportunities to youth in the community through educational, recreational, and skill-building programs and activities



Police Presence

Encourage the establishment of a police substation within the communities



*The Corps heard many ideas from the community. These are some ideas the Corps is exploring to move forward.

COMMUNITY OPPORTUNITIES PLAN OF ACTION









ECONOMIC OPPORTUNITIES

As of December 2023

Help us understand how these potential opportunities could best benefit your community

We heard the following ideas from community stewards. Which are most important for your community? Other suggestions?*



Job Skills Training

Create a program to expand the skilled labor workforce and increase job opportunities and income potential for neighborhood residents



Small Business Assistance

Use seed money to establish a program to be implemented with a local sponsor like a city or university



Recreational Destination

Create an outdoor play area, such as a splash pad, to draw people to the community and enhance economic opportunity



Homeowner Assistance/ Affordable Housing

Provide financial support for homeowners, first-time home-buyer programs, or affordable housing options to help residents stay in the communities

What kind of training is desired?

What kind of business assistance is most needed?

> Who could be a local sponsor?



The Corps heard many ideas from the community. These are some ideas the Corps is exploring to move forward:

COMMUNITY OPPORTUNITIES PLAN OF ACTION





CULTURAL RESOURCE DOCUMENTATION IDEAS

As of August 2023



Are these ideas for community improvements relevant? Which are most important for your community? Other suggestions?





Historic Documentation

Document structures with historical significance How would this history be best documented? Would online documentation, such as a storymap, be of interest?



Historic Displays and Brochure

Display components of the old lock/bridge and maritime history; brochure on the lock and communities Where would you like to see this type of display?



Oral Histories

Document structures with historical significance Would you like to participate in this? Do you know someone who should participate? Where and how should these be documented?



Commemorative Markers

Commemorate the old lock and bridge with historic markers and illustrate important history Where would you like to see this type of display?





COMMUNITY OPPORTUNITIES PLAN OF ACTION











TRANSPORTATION AND TRAFFIC IMPROVEMENTS

As of December 2023

We want to know which transportation improvements you feel are needed and where.

Place the corresponding sticker dot to show us which improvements you would like and where.

Bus Stop

Sidewalk

Traffic Camera at Light

Bicycle Path

Other













QUALITY-OF-LIFE IMPROVEMENTS

As of December 2023

We want to know which quality of life improvements you feel are needed and where.

Place the corresponding sticker dot to show us which improvements you would like and where.

Urban Community Garden

Green Infrastructure

Healthcare Facility

Police Substation

Park, Open Space, Playground





COMMUNITY OPPORTUNITIES PLAN OF ACTION







NAME (please print)	NEIGHBORHOOD (please print)	EMAIL (if interested in being added to our contact list)
Danielle Brutschie	Holy Cross	
belevere	- Italy Cross	Detephnezament. mit
MARY RICKARD	- fory Cross	Dette purez amost. mit
Pep. Candace N Nevell	Dist. 99	h8e099@ffgis.la.gov.









NAME (please print)	NEIGHBORHOOD (please print)	EMAIL (if interested in being added to our contact list)
Sarenee Gpc)	Louis gus	Reiredeern @ homed an
(Asyll Darazone	LOWER QY WARD	CBARRIERE @ HOTMATI
(Asall Barazone	262 4	60134177960
MICHAEL THEARS	69 WARD	THEARDMIR GMAIL. COM
Mank Heimann	L9 wand	markheimann @ live.com
Sara Jacobelli	L9 Ward	Sarajacokelli77@gmail, com
Andrea Reese	L9 Ward	rattyreese 25 Egmail. com
Tong Schultz	La Word	Tony . Schollz QEMR group. com
15	La	is@slomediagroup.com
Tiffang Rockwell	L9	Isuknitwit@gnailicom
	·	()









NAME (please print)	NEIGHBORHOOD (please print)	EMAIL (if interested in being added to our contact list)
Corliss Thuehill	Lower9thward	CORliss ANN 8@ gmail.com
Rollin Black	Lower	
St-phane Gaskill	Lower 9 (Holy Cross)	Rollin RENDIa Egmail.com srgaskila gmail.com
ROBERT RICHBIPDSG		J
Roycotyn Ti Metoyer	Lower 9thward	remetoyeragnail.com
Adam J IRvin SR	Lower 94 ward	Adam J Truin Eyahoo . Com
Freddie Lisle Dr.	Lower 9th Ward	5 POKENWERDPOETRY C8-G. NHAIL
David Young	LGN	Young, david 2 @gmail. Com
ADel Turner	L 9 20	
Ylseph Koliertson	L9W	Joseph. Robertson 67@ Yahoo.com









NAME (please print)	NEIGHBORHOOD (please print)	EMAIL (if interested in being added to our contact list)
Windak hades	49	16thodes 550 yarko.
Ronald Russell	19	
VANESSA GUERIAILIERZ	19	VANOESA GUERINGER QYAHOO COW
THOMAS WELSON	He	13 thomas conilson@ amail. con
Down Dasuen	L9	do dusuale @ gmail. com
Dan Krall	Chalmette	DTKvall 400) gmail-com
Marco Apostolico	۷9	Marco apossolico (2 @ gnal.com
Brooke Randolph	19	
DAVID GREGER	Ugpel 9	gbrandolph 2@ gmail.com davidgiegor @ earth link.net
WELDON ANTONINE	19	Welder anso-









NAME (please print)	NEIGHBORHOOD (please print)	EMAIL (if interested in being added to our contact list)
Marks M Gosszdez	Us juiter	markomoukgorealez vola.com
Dahira El-Shafei	<u>L9</u>	dahlia elearnelass.org
(K. Clema)	NARET	Jamie Lora Unite Small
Jamie White	Lower Ninth	Jamie Lora White Simal
Marshall Gochenour	Lower Ninth	risa mars@gmail.com
ROBERT WALKER	HULY CRUSS/L9	
Lindsay Edwards	Lower Ninth	undsaylinda @ bollsadh net
Dovern P.	HC	doleen prano & gmail. Co
Melissa Milm	H C	Melmil8@ gmail- com
LEAN LIKINS	tc	leahlykins @ gmail .com









NAME (please print)	i i	NEIGHBORHOOD (please print)	EMAIL (if interested in being ad	ded to our contact list)
William PW	lains	HC	William Waita 2.	27 Jahos. Com
WilliE L	. CA/ hour	1 19		69C CMAIT
Cyallia M.	anille met	49		eta yahoo com
SAM BOLLE	R	L9 / HC	Samuel bowl	ex (or general. Com
Ebons Bule	21	(over 9	ebonyjaza	balen Cyahov.con
Maegue K	arser	L9/HC	Laiser. ma	ggie @gmail.com
JENGA MU	VENDO	lower 9		
Jana +	Jorne	196	laure @ low	ernine, org
Stefanie	Schlatter	Lower 9	Stefpears	on 13 @ gua. 1. con
C/Addis	Beisco	9 WARD PET 17	YAIMOR DCO	, NET









NAME (please print)	NEIGHBORHOOD (please print)	EMAIL (if interested in being added to our contact list)
Malcolm Robinson	Lower 9th Ward	malcoln kvobinson @hotmail.com
Poll Edwards (Fulects)	lower 9th Wand	billedwards 10 nac.com
Lacy Allen	Lower ah	Lacymaller @ gmail.com
Amity Fountain	10WERZ 9	Lacymaller @ gmail.com CAF 2036@GMail.com
John Koefer		
KEN HONER		
JOCK LYKINS	HOLY CRUSS/L9	SRLYKINS @ GMAIL. COM
Joe Brown	By water	ibroune paverhouse 1-com
GALENGETIRidge Bran	N LOWER9	gbranon @COX.net
MARCUS BROKSON		marcusbronson70@ Gunil.com
	l	·









NAME (please print)	NEIGHBORHOOD (please print)	EMAIL (if interested in being added to our contact list)
SARAH DEBARHER	29	3debacher annail 20
Nicolle Pasache	19	nicollec pasache agmail com
Ser Joseph Bourt	0,43	Some @ lags. 1 12 900.
Arkene Madino	<u>L9</u>	atance pictord.com
Jenn Par Viritor	gammagaman	
Mary ErANS	29	
RIOMAR CASIMIRE	L9H WARD	ashaom 55 egmail.com









NAME (please print)	NEIGHBORHOOD (please print)	EMAIL (if interested in being added to our contact list)
RENHUSEM	LS	CWWPRINT @ CYMAL. GON
MS. D. Herchush	49	Queennessa 704@gmail.a
Shannon Faulstide	wpper 9	Queennessa 704@gmail.a
Dany Sutton	Bywater	VSUHon 2221 acourcestinet
Khunda Ford	Tipper 9/ Musicians Will	age Rhondamford 54eg mail.com
<u> </u>		·









NAME (please print)	NEIGHBORHOOD (please print)	EMAIL (if interested in being added to our contact list)
Eve Abrams MARK MALOUR	Holy Cross Bywater	eve abrams orgnoi! COPACMALOUSE. NET





OPERA HOUSE



Community Opportunities Plan of Action SIGN-IN SHEET December : 2023



NAME (please print)	NEIGHBORHOOD (please print)	EMAIL (if interested in being added to our contact list)
CHRISTON RIGIES	7th (NAM)	christian je hodes@gmail.com
Julie Jones	Bymater	julie notal quail. can
Grendan Turrill	Holy Cross	Obtacrilleholmail.com
BRIAN SMITH	BYW'	briansmith stagmail
DISA FAATLAND	MARIGNY	15A. TAATLANT @ grail. com Itreffinger @ gmail. com-
JEFF TREFFINGER	5T. JOHN	Streffinger @ gmail. com -
Dana Silla		
Alas Segr	Brunter	Seppifa GMAIL.com
Joseph From	Byweta	Throwne Downhave 1 . COM
Dwy Mr	19	RACERX9475@GM MIL.COM









NAME (please print)	NEIGHBORHOOD (please print)	EMAIL (if interested in being added to our contact list)
ClamPotter Gisele K. LeBeauA	Holy Cross Holy Cross	Cjp2135@gmail.com lebeaufgisele@yahoo,com
Toylor Wells	ST ROCH	TAIRER, WELLS RHOTMAILM
Calvin A. Lope's Cyndhia hamatchandia	Endali vie ne Holy (ross	Enela Civic Q g Mail.com
Lindsay Edwards	Bywater/Laver9	Inday linda & bollsouth not
Kellie Froher Dec Walker	Holy Cross	Kellerst 23 @ gmail. com
RHONDA Gndley	Dywater	popatynola e gnail com
Roll. 28/2010	Holly C205	Tin Renda Dgmail.com





Office Harse



Community Opportunities Plan of Action SIGN-IN SHEET December 12, 2023



NAME (please print)	NEIGHBORHOOD (please print)	EMAIL (if interested in being added to our contact list)
Danceta Hatrick ?	Jadian MARIGNY	dancetajackson@gma/l.com
Source Gpe)	Love gu	Reinedecores @ homel, con
In bockely	Holy (ron	ianlockedy @ gmail.com
Mark Gonzalez		marke e mark ger zakz rola com
Sasha Birman	merign holy crass	dsashar Ogmail om
Shelby Wike	on Holy (ross	Shelby 16 a vahoo, com
BOB TING	- How Clar	
Hlan M. D	un Holy Cross	
Matthew Greig	Bywater	mattheugreiz @ gmail.com
Sarry alexander	taly was at w	







OpenA House



NAME (please print)	NEIGHBORHOOD (please print)	EMAIL (if interested in being added to our contact list)
Susan Aften	Holy Cross	SUSAn. allen 540 Gulail. Com
LAVER Koch	Bywater	Koch DECX. NET
Lyle Remente	Bynne_	Monerdo & Mendona
MARK BRINI	K HOLT CROSS	ONTHEBRINK_DOYEMSN.
STEPHEN NUTING	BYWATER	STEPHENNUTTING EGMTL. COM
DANHARRIS & DIANE	LE LEASE MARIENY	harrixeast & yaloo, com
Gary Gerdes	Bywaden	ggerdes 0605 egnal con
Chary Nicks	Lower 9	tirala @ Ach. com
GAM GR, FFA	2125 DAUPHINE	(NA)
Shaven Hay	po 2526 N Book	. 01 shaynesagmail.com









NEIGHBORHOOD (please print)	EMAIL (if interested in being added to our contact list)
Hoycross STOPfhelock	billedwards Jouac. com
Hely Cross Stop-the Lock	goodnewslauren@gmal.com
19	Ob. Susuana a gmant. com
19	scholacher agnail son
Marigaz	agordin 122@ gmail.com
DHLATER	Selficrent e Egneil.com
	Holycross STOP the lade





12/13/23



Community Opportunities Plan of Action SIGN-IN SHEET December <u>43</u>, 2023



NAME (please print)	NEIGHBORHOOD (please print)	EMAIL (if interested in being added to our contact list)
Plus 6 without signatures Doron Pusuace	L9	do-dusvay@gmail.com





12/18/23



Community Opportunities Plan of Action SIGN-IN SHEET December 3, 2023



NAME (please print)	÷	NEIGHBORHOOD (please print)	EMAIL (if interested in being added to our contact list)
Darren Ma	HIN	DistE	darren martino pola gov
Ava de Mou	topie	Holy Gross, lower nine	V
Tamalyn D	olle)-Hous	Holy cross	avapost@festmail.fun tomalyndallaleyahou.com
Willie Pa	lhun	Lower 9	CCTC 983460 YALOO, COM
Bitte		Has Cross	
GAMERICA H	•	2 WHO	christing thetse greater
Valentina Luc	cardi	Upper 9th ward	
HENRY D. C	APROLL	JAPER Off word MERAUX LA	Valentina. aka. firefly @gnail See FACE BOOK
Johannah Wh	He	Holy Cross	jo hannah. white a gmai). com
Mari W	N	Holy Crops	Mancimeville @ yaha. Com
		0	









NAME (please print)	NEIGHBORHOOD (please print)	EMAIL (if interested in being added to our contact list)
Martha Knight	Holy Cross	voodomknight@ yehoo.com
Mike PriEBE	1220 St. Maurice Nola	PRIEBEMARINABRE SMAIL CON
Moore Moore	troly Cross	Ymoroxannemoure og mailion
Beth Bulley	grz vod	bothbutters south agmost, com
JAMES STRAM	9th Word	jamstran@gmal.com
Math Morrin	Dymater	mattmorring hotmail. con
Lindsay Edwards	Holy Cross/Bywater/L9	lindsaylinda @ pollsonth.net
Bill Edwards	u (1	billedward 10 mec. com
Nancy Galloway	By Water	nanynomad & comcast het
ELITABETH LEWIS	HULY CROSS	email emlewist Qunu, edu





12/13/23



Community Opportunities Plan of Action SIGN-IN SHEET December 3, 2023



NAME (please print)	NEIGHBORHOOD (please print)	EMAIL (if interested in being added to our contact list)
Tracy Nelson	Holy Cross	thelsonnola@yahoo.com
La Sorija Washing		
Ol's Tucker	Lower 9	Otuckere lowernine nola. com
Tribble Condor	Lower 9	+ CON1126 3 gmail. com
LORI & GEORGE HUTTON	VIOLET	
JULIE FRENCY	Holy Cross	if rench 79 @ notmail.com
JOSEPH LAVIGUE	Hay cross	JLAVIGUEARCHITECT@GMAIL.com
Maurice Laglas	Holly Cross	reesec mauricedouglas, com
Alton Coleman	Holycron	altoncoleman & Cop, NET
Doby Naghan		





12-13-2023



Community Opportunities Plan of Action SIGN-IN SHEET December <u>∫</u>, 2023



NAME (please print)	NEIGHBORHOOD (please print)	EMAIL (if interested in being added to our contact list)
Clara Webb	Holy Cross	clara @ agent clara : com
Jeremy Outis	Holy Cross	
Freddie Longo	Holy Cross	jeremyo@gmail.com Sneddie longo @ gmail.Com
MARY RICKARD	HOLY (NUSS	Maca 4410 c comaio Com
Clayton Evans	_9	Mary 4410 c smail . Com dodayah 52@yahoo.com
John DePriest	Italy Cross	- Courtain on a democrate
	,	
,		









NAME (please print)	NEIGHBORHOOD (please print)	EMAIL (if interested in being added to our contact list)
Lynne (Etcg/fe DAVID MARTIN	Bywater. Bywater	thereal david kmartin@ gmail.co
Lucinda Broussard	Both	
Haller Pathe	Contilly	catch patter @ gnail. com
N. Eleanor GRAHAM	BYWATER	NANCY EG57@ Imail com
Shannon Lover	Bywater	Shiroitora 13@gmal.com
Buc Mobley	Se Claude	svemobley Egnal, com
Penelope UZohman		
*		





12/14/23



Community Opportunities Plan of Action SIGN-IN SHEET December 4, 2023



NAME (please print)	NEIGHBORHOOD (please print)	EMAIL (if interested in being added to our contact list)
FRANK LAPLACA	4511 SAINI CLAUDE	FISHMANIA OCOX, NET
PAULINE LAPLAC	A 4511 SAINT CLAUDE	FISHMANIA DOOX. NET
Jenel Hazlett	Holy Cross	jerethartettogmail.com
Mancy Julis	Bywater	Manay Tullis & hotmail. com
Jahr Benoit	Holy Cross	
Shirley Carley		
Charlie : Heather Stephn	sa bjurre	John liestephenson gmail
Wesley Harris	4506 St Bywates	<u> </u>
Vaierie Skinkus	3877 Dauphine St Byuster	Mere skinkus e mac. Com
Caroline William	s St. Claude	





12/14/23



Community Opportunities Plan of Action SIGN-IN SHEET December 4, 2023



NAME (please print)	NEIGHBORHOOD (please print)	EMAIL (if interested in being added to our contact list)
Make M Goradez	By wither	markemangarelez vola.com
Kathryo Huff	Bywater	Kut huff @ cox net
Susan Brady		Sbbrady@ outlook.com
ANNE TIMMONE-HORRES	Byw.ATER.	ANNETHMONISHARRIS @ GHOIL . CON
Glemis Waterman	Bywater	Sleanis W 250 Ogmail.com
Cara Stewart	Holy Cress	Cars by mail (gmail. Com
Grace Treffiger	Fairgrounds	
Jeanne Marquez	Marigny	g treffinger @ gmail.com jeanne, marquez@gmail.co
JOHN ANDREWS	BYWATER	Jwandrews 1949@gmail.com
Anwyn Darrow	Bywater / holy cross	anwyn grace@gmail.com









NAME (please print)	NEIGHBORHOOD (please print)	EMAIL (if interested in being added to our contact list)
Carin Baas	Bywater	Chaas 504@gmail.com
Beverly Andrews	Bywater	wehate computers @ cox. net.
OLIVIA KLEIN	- hywater	the state of the s
LindA Smith	By water	
KEVIN BLAND	9 Ith WARD	bland Kevin 9116 gmail. com
Thaddas Francis	9th ward	pole 195850@ gmail-com
Shirl Francis	9th ward	shirl9@gmeilecom
Jupius S. Nixon Jr	9th word	-
Bob Nordhues	Bywato	3571guy@6man (000
Wagne Corbit	St. Claude	3571guy@6 mad (ono Wonnecorbit@gno: 1, com









NAME (please print)	NEIGHBORHOOD (please print)	EMAIL (if interested in being added to our contact list)
Jan Rosenberg	SaintClaude	janvosenberg 200@yahoo.com
Russell J. Sparrow Tr	st cloude Ave	Hussellopamoujn (a) Grail, con
Lore thawoods	st Claude avea	Loretha Woods 12 @gmaxl. Com
Joy Ettling	N. Renapart	
Jepu Dannan	Burgundy	
courem florn	Bywater)	laven beatrice jensen agmail. Com
MAXWELL GHEDULLO	By WATER	MAXWELL. CLARBULLO & BANKEL. Com
Denise Turbinta	Lywoter	NOLASAVESCO GMAIL.COM
Stoplien May	By water	Steven may day. La
BETTINA RELITER	· -	









NAME (please print)	NEIGHBORHOOD (please print)	EMAIL (if interested in being added to our contact list)
MARGIE PEREZ	UPPER 97H WARD	OOHBABYZAZA @ GMAIL.COM
Lindsay Edwards	bywater/L9/Holy Cross	Indsay linda @bellsouth not
Marie Broyssand Nutter	upper 9th Ward	
BECCANUGGAN	BYWARCZ	
Evan Obella	Bywater	
Piter Murphy	By with	Peter mughy 4.53 Ofmal Com
Bill Edwards	19- Holy Cross Bywath	billedwares Donac. com
Linpa Bothwell-Mugh	900 Bardholomew ST	murphsalspearthink, nel
Andrew Stephens	Bywaler	atsteph Ogmail.com
Jorathan Hurrison	Holy Cross	bunperciols@gma, lilon









NAME (please print)	NEIGHBORHOOD (please print)	EMAIL (if interested in being added to our contact list)
Mary Mullins Brian Luckett	Bywater	spragoo53@gmail.com bluckett@cox.net
	Dywater	DINCHETTE COX, NET
Shannon Faulstick	to work a	faulstick Egmail. com
Kourawey Keller	Bywater (Upper 9)	KourtneyKeller @ gmail.com
SAMUEL MEHARG	DO CONER RIGHT	
MIA MILLER	BYWATER	MIANMILLER @gmail
Shauntel Cooly	By water	Shaynydanna gmail. com
	<i>J</i>	





Appendix E: Phase 2 Feedback

Formal In-person Comments

December 11, 2023

UNLOCKING		
The Community Opportunities Plan of Action Comment Sheet		
NAME: December, 2023 First Name Last Name		
ORGANIZATION: ADDRESS: ZO30 Destande Menchaurs, la 7017 Street/Route City State Zip Code		
NEIGHBORHOOD:		
PHONE NUMBER: EMAIL ADDRESS: Please check box if you wish to receive project updates via email		
What are Three Priorities for Improvements Needed In Your Neighborhood?		
2. 3.		
Additional Comments		
Lam 100% against this project. Once again the US government transecting a historistic Black community for power, money and control where was this project jobber Humane Katrina ? That's my		
avestin. The presentation nace Tacking tood consultants standing By poster Uninformative		
Note: Information provided, including name, phone number, and address, may be published and may be subject to release and public disclosure under the Freedom of Information Act.		





project wi	munity ?	LATOTARANO 2- AMI	this
Eam tot	al agains	7,0	<u> </u>
-			
81	11 1 1 1 1 1 1 1 1 1 1 1 1 1 1 1 1 1 1	13	
	1		
,	a'	3	
		South St.	
	* 5		
	e		10
R			
	n 2	*	
	12		
*			
	-		
		H T	









The Community Opportunities Plan of Action **Comment Sheet** December __, 2023

NAME:	Mark Grander First Name Last Name
ORGANIZATION:	Neighbour Birst for By water
ADDRESS:	3106 Bauphine St. NORW 20112 Street/Route City State Zip Code
NEIGHBORHOOD:	Bywater Holy Cross Lower Ninth Ward St. Claude
	Neighborhood if not listed: by water
PHONE NUMBER:	504-236-5898
EMAIL ADDRESS:	Please check box if you wish to receive project updates via email
What are Three Priorition	es for Improvements Needed In Your Neighborhood?
1. Move	the train constitution
2. Drev	ent stel o / D Wi
3. Allow	Avorage for every
Additional Comments	the train crossings ent St Clarde bridge Heleys I through for emergency crossing of the St-Clard wridge
wi	
Army Corps ngineers. Orleans District	rovided, including name, phone number, and address, may be published and to release and public disclosure under the Freedom of Information Act.

US Army Corps of Engineers® New Orleans District







The Community Opportunities Plan of Action Comment Sheet December __, 2023

NAME:	Rugara	WALKER	
	First Name	Last Name	
ORGANIZATION:			
ADDRESS:	6329 DANGENE Street/Route		
	•	City State Zip Code	
NEIGHBORHOOD:	Bywater Holy Cros	s 🔲 Lower Ninth Ward 🔲 St. Claude	
	Neighborhood if not listed:		
PHONE NUMBER:	504-914-3676	· · · · · · · · · · · · · · · · · · ·	
EMAIL ADDRESS:	RNE RUSLANCE. NO		
	Please check box if you wish	to receive project updates via email	
What are Three Priorit	ies for Improvements Need	ed In Your Neighborhood?	
1. FENOR T	DISRUTURS of THA	JIC OVER CANTL	
2. MURE LUC	m Busines		
3. WELLE PRETERE			
Additional Comments			
THIS make A DISSEMENT BOOK! I EXPECTED TO HOME WIN			
tals NEGERS TO MANEN, HOW LONG it will take and all me			
this Nosas so Marson, that Long it will take and all free consequences. And prove Angular charges This is This			
A VALUE FRANKY. CUMMWAY WAST IS THE CHAM WAY CLOSES AND			
MATTING AT ALL!			
	-		











The Community Opportunities Plan of Action Comment Sheet December __, 2023

NAME:	A D e J First Name	Last Name
ORGANIZATION:	19 W	
ADDRESS:	5909NDerd Street/Route	City State Zip Code
NEIGHBORHOOD:	Bywater Holy Cross	Lower Ninth Ward St. Claude
	Neighborhood if not listed:	
PHONE NUMBER:	504-446-8	582
EMAIL ADDRESS:	Please check hov if you wish	to receive project updates via email
		_
What are Three Priorit	ies for Improvements Neede	d In Your Neighborhood?
1. PUTLIGHT	STreeTS	ight pole
3. Fixed	Alot of po	Thole
Additional Comments		
They need	TOTELLUS	About if Any people
1590103	TO LOSE TI	here House









Comment Sheet December __, 2023

NAME:	Corliss	SANders
	First Name	Last Name
ORGANIZATION:	SANDERS	
ADDRESS:	P. D. B D P. Street/Route	6/4 ST, Rose LA City State Zip Code
NEIGHBORHOOD:		Lower Ninth Ward St. Claude
	Neighborhood if not listed:	
PHONE NUMBER:	504-319	-4257
EMAIL ADDRESS:	COR liss A	-4257 NN 8@ amail. Con
		receive project updates via email
1. OP 2. Substitute of the second of the sec	en The Florida or Kon the S us for in The	BRidge Street/Bity Light
	. 17	
	W.:	



US Army Corps of Engineers. New Orleans District





12/11

The Community Opportunities Plan of Action Comment Sheet

December __, 2023 NAME: **First Name** Last Name **ORGANIZATION:** ADDRESS: Street/Route City State **NEIGHBORHOOD:** Bywater Holy Cross B Lower Ninth Ward St. Claude Neighborhood if not listed: PHONE NUMBER: **EMAIL ADDRESS:** Please check box if you wish to receive project updates via email What are Three Priorities for Improvements Needed In Your Neighborhood? 2. **Additional Comments**











Comment Sheet December __, 2023

NAME:	First Name Last Name
ORGANIZATION:	
ADDRESS:	
	Street/Route City State Zip Code
NEIGHBORHOOD:	Bywater Holy Cross Lower Ninth Ward St. Claude
	Neighborhood if not listed:
PHONE NUMBER:	707-480-4418
EMAIL ADDRESS:	
	Please check box if you wish to receive project updates via email
What are Three Priorit 1 2	ies for Improvements Needed In Your Neighborhood?
3.	
Additional Comments	
Please pro	vided all comments, especially notive
Comments è ce	muents Not in support of this project with
any Regarts,	otherwise you will not represent the voices
fluit do no	otherwise you will not represent the voices twill not parkaipte is this format that is not
allowing for	these types of commosts to be included











Comment Sheet December __, 2023

NAME:	Andrea Sanchez-Reese First Name Last Name	
ORGANIZATION:		
ADDRESS:	Street/Route City State Zip Code	
NEIGHBORHOOD:	Bywater Holy Cross Lower Ninth Ward St. Claude	
	Neighborhood if not listed:	
PHONE NUMBER:	(504) 419-1333	
EMAIL ADDRESS:	rattyreese 25 @ gmail. com	
	Please check box if you wish to receive project updates via email	
What are Three Priorit 1. 2. 3. Additional Comments	ies for Improvements Needed In Your Neighborhood? Ince the lever for Deautification carea, walking path on level	
Additional Comments		
	*	
** #		











NAME:	LOYE	RUC	CKMAN	
		First Name	Last Name	
ORGANIZATION:				
ADDRESS:	6318	ROYAL ST	NOLA	70117
	St	reet/Route	City Sta	te Zip Code
NEIGHBORHOOD:	Bywater	Holy Cross L	ower Ninth Ward	St. Claude
	Neighborhood	d if not listed:		
PHONE NUMBER:	504 450	.0328		
EMAIL ADDRESS:	LOYERY	CKMAN @COX.NE	T	
		k box if you wish to receiv		nail 🔲
What are Three Priori	tion for Improv	omante Noodad In Va	ur Noighborhood?	
1.	iles for improv	ements Needed III 10	ur Neigribornoou:	
** A **********************************				
3.				10
Additional Comments				
WE LIVE DOWN	I HERE, WEE	SWE SEE THAT TH	ERE IS NOWHER	E NEAR
ENOUGH TRAFF	IC IN THE IN	DUSTRIAL CANAL	TO JUSTIFY TH	HE
		LOCK, THIS IS A		
OF CONTRACTO				
		41	9	
,			1	
9				











NAME:		Micule First Name	Pasac Last Nan	he ne	i.
ORGAN	NIZATION:	Holy Cross Neigh	INBORHOOD ASSO	ciation	
ADDRE	SS:	Street/Route	New orleans	LA 701F1 State Zip Code	
NEIGH	BORHOOD:	☐ Bywater ☐ Holy Cros			
		Neighborhood if not listed: _			
PHONE	NUMBER:	985-258-7241			
EMAIL	ADDRESS:	Dicollecpasach	, , , , , , , , , , , , , , , , , , , ,	Υ\ s via email □	i.
What a 1. 2. 3.	~	ities for Improvements Need			*
Additio	nal Comments	3			
O Will	it Still	p toxic waste in	(100,000		e.
@ HOW	WII) H	affect our make.	3 Noise report	tion?-	ŧ
what	about the		steution!		1
3 <u>dojano</u>	i bionts	see any compne	gative impacts	Awknowledge	ed or sented
91 PO	ster was	4 years old + N	SOT UP TO PAT		4
US Army Corps of Engineers. New Orleans District	Note: Information may be subj	ensychent, this proposed including name, phone iect to release and public disclosure.	e number, and address, may	v be published and V	the the







Comment Sheet December __, 2023

NAME:	Gale M. Gettr, de Branon First Name Last Name
ORGANIZATION:	Home owner
ADDRESS:	1430 FA+5 Dom: NO PUR NO, L9 70117 Street/Route City State Zip Code
NEIGHBORHOOD:	Bywater Holy Cross Lower Ninth Ward St. Claude
	Neighborhood if not listed:
PHONE NUMBER:	504-267-0847
EMAIL ADDRESS:	g branon @ Cox. net
	Please check box if you wish to receive project updates via email
1. Rebui	ities for Improvements Needed In Your Neighborhood? 12 (2) Elementary Schools the community have in put in the plan
Additional Comments	
Have ar	neeting + Notify the entire
Lower 9th	WARD VIG emaily VIA WBOK
IN PERSON	meeting that will in Form
home own	sers + Business owners in
	er (9) AROM (ENTIPE)
INIS LOW	



2









NAME:	JENGA MWENDO
	First Name Last Name
ORGANIZATION:	421 SAINT MAURICE AVE
ADDRESS:	421 SAINT MAURICE AVE N.O. LA 70117 Street/Route City State Zip Code
NEIGHBORHOOD:	Bywater Holy Cross Lower Ninth Ward St. Claude
	Neighborhood if not listed:
PHONE NUMBER:	(504) 994-7745
EMAIL ADDRESS:	
	Please check box if you wish to receive project updates via email
What are Three Priorit	ies for Improvements Needed In Your Neighborhood?
1. There are	no improvements that could justify the destruction
2. and dispup	tion of this project to the neighborhood.
3.	
Additional Comments	
Please do not n	were forward unth expanding the luck. My 70 yr old
nother lives on	Sourdan, two blocks from the canal. This project
in may cause her	to have to move. The And the disruption to the
community will b	e negotive - destruction of homes, devaluing of homes
traffic disruption	s, noise, environmental concerns, etc.
WE DO NOT WAN	IT THE LOCK AT ALL
Note: Information may be subject to the subject tof	n provided, including name, phone number, and address, may be published and act to release and public disclosure under the Freedom of Information Act.







Comment Sheet December __, 2023

NAME:	Scott Moersen
ORGANIZATION:	Resident of the lower 9 word
ADDRESS:	1/29 Jourdan Ave. New Orleans, LA Street/Route City State Zip Code 70117
NEIGHBORHOOD:	Bywater Holy Cross Lower Ninth Ward St. Claude
	Neighborhood if not listed:
PHONE NUMBER:	504-380-2937
EMAIL ADDRESS:	Scott, Moersen@amail.com
	Please check box if you wish to receive project updates via email
What are Three Prioriti	es for Improvements Needed In Your Neighborhood?
	in the canal and
1. Fill	nect the lower and upper ninth wards
4	seate economic opportunity.
	The state of the s
Additional Comments	yourself, or don't, would
/ BN	
40	anily into the lower of
	if Jyou knew this project
	was apina forward?
	33
TI-KIT	











NAME: **Last Name ORGANIZATION:** ADDRESS: Street/Route City State Zip Code **NEIGHBORHOOD:** Bywater Holy Cross Lower Ninth Ward St. Claude Neighborhood if not listed: _ PHONE NUMBER: **EMAIL ADDRESS:** Please check box if you wish to receive project updates via email What are Three Priorities for Improvements Needed In Your Neighborhood? **Additional Comments**











Comment Sheet December __, 2023

NAME:	Amity Fountain First Name Last Name
ORGANIZATION:	tomeowner
ADDRESS:	Street/Route City State Zip Code
NEIGHBORHOOD:	Bywater Holy Cross Lower Ninth Ward St. Claude
	Neighborhood if not listed:
PHONE NUMBER:	
EMAIL ADDRESS:	Please check box if you wish to receive project updates via email
1. Literall 2. A 50 3. do Cun Additional Comments I Wish the Velted dot my con data to 1 Will not this project	ties for Improvements Needed In Your Neighborhood? Y any guar Anteed Improvement Jong as adequate supporting That what been any animod and The had been any animod and The how this will "Improve" The glasorhood Any supporting The dicate that my property value take a hit as a direct result of The mould be greatly appreciated In provided, including name, phone number, and address, may be published and
	ect to release and public disclosure under the Freedom of Information Act.







NAME:	Maggil	Kaist	
	First Name	L'ast Name	e
ORGANIZATION:	Homeowner Business	Owner .	
ADDRESS:	5429 N Rampart	St NU	State Zip Code
NEIGHBORHOOD:	☐ Bywater ☐ Holy Cross ☐	Lower Ninth Ward	
	Neighborhood if not listed:		
PHONE NUMBER:	-		
EMAIL ADDRESS:	Kaiser, mugge ogn	nail.com	
	Please check box if you wish to re	ceive project updates v	via email 👿
What are Three Prioriti	es for Improvements Needed In	Your Neighborhood	d?
10000	ter intrusion - qui de hourine - inves	t dredging	brokened not the shippin
3. City intras	ructure - Fix cry f	ailing infrast	borhood, not the shippin ructure before companies that NO ONE WANTS
Additional Comments	a brand ne	w Indeaver	that NO ONGWANTS
The bridges (St	. Clarde + Clarbane) ar	e not fully	functional as
. //	are of the Clarbonne		Λ Λ
menths up no 1	progress. Water pools	terribly a	n the St. Claude
	estrian walkway is	- (/) .)
	inchen. Why do y'	c . 0	v can make
a whole new !	oriday that would	whichen	better
	provided, including name, phone num	ber, and address, may h	be published and
Army Corps may be subject	ct to release and public disclosure und	er the Freedom of Infor	rmation Act.



the first state of the state of
when the two aren't even working? And who is
the new lock for? Sure as helt will not serve
anyone in our community no matter from
many commity projects you implement. And
this meeting is a poke - y'all are putting
many commonly projects you implement. And Mis meeting is a joke - y'all are putting all the work on the community nather than
showing up and being up front about the project
and receiving our guestions and comment's
in a community meeting while I sat writing
this comment a neighbor asked the room
who was OPPOSED to the project and EVERTONE
RAISED their hands. And to have this during
they holidays is irresponsible and speaks to
yours desire to fide this "neeting"
I oppose the lock, I do not trust the
Army Corps of greineers and I think the
Army Corps of Engineers and I think the menery could be much better spent on.
education, healthcare, literally any thing
llse.
· · · · · · · · · · · · · · · · · · ·











NAME:	First Name Last Name
ORGANIZATION:	Holy Choss Wighborhard Assoc.
ADDRESS:	Street/Route City State Zip Code
NEIGHBORHOOD:	Bywater Holy Cross Lower Ninth Ward St. Claude
	Neighborhood if not listed:
PHONE NUMBER:	707-480-4418
EMAIL ADDRESS:	adhpenys Cox. NET
	Please check box if you wish to receive project updates via email
	Duction Mapping by aB - Radius map S - incomporating Now wet loads - the levges and the bridge berelopment - attracting businesses of Now Residents - subside 3ing, New controlletto.











Comment Sheet December __, 2023

NAME:	First Name Last Name
ORGANIZATION:	lower toly Cross Home owner
ADDRESS:	
	Street/Route City State Zip Code
NEIGHBORHOOD:	Bywater Holy Cross Lower Ninth Ward St. Claude
	Neighborhood if not listed:
PHONE NUMBER:	
EMAIL ADDRESS:	Reinede aren @ hormail, com.
	Please check box if you wish to receive project updates via email
What are Three Priorit	ies for Improvements Needed In Your Neighborhood?
1. for the	asmy cosp to stay out of it
2.	
3.	
Additional Comments	1 1 -
The apmy	cop has consistently praton
their 6	Her lack of care go this
ammonita	and keeps on doing so
The new	leuce is dangenar.









NAME:	First Name Edwards Last Name
ORGANIZATION:	
ADDRESS:	Chroat/Durts Chroa
NEIGHBORHOOD:	Street/Route City State Zip Code Bywater Holy Cross Lower Ninth Ward St. Claude
	Neighborhood if not listed:
PHONE NUMBER:	303-393-5887
EMAIL ADDRESS:	Please check box if you wish to receive project updates via email
1. Close 2. 3. What was Additional Comments Summar	the bridge and never open again, an insult to the neighborhood te of our tex dollars, y of 1st meeting and list of pants what results in 17 days my lock
Note: Information	provided, including name, phone number, and address, may be published and



may be subject to release and public disclosure under the Freedom of Information Act.







NAME:	Brooke First Name	Randoph Last Name	
ORGANIZATION:	HCNA 49 Hz	A	
ADDRESS:	6600 Daug Street/Route	City State Zip Coo	de
NEIGHBORHOOD:	Bywater Holy Cros	ss Lower Ninth Ward St. Claude	
PHONE NUMBER: EMAIL ADDRESS:	Neighborhood if not listed:	16 2 C gmail, com h to receive project updates via email	_
What are Three Priorit	ies for Improvements Need	ded In Your Neighborhood?	
1	are fine-	- won't take a	_
3.	buy	All Insulting to u	△./
Additional Comments	· · · · · · · · · · · · · · · · · · ·	hiporhood is had nee	100
NOO LEVER CO	wastes from b	midge/lock dissmictur	シルー
NO Toxic T	toffic for 15	Syears is not okay	
		overs	
		ne number, and address, may be published and are under the Freedom of Information Act.	

US Army Corps of Engineers



fleax stop this, our community clearly	_
does not want this. According the ACE'S most recent ET	_
According the ACE'S most recent ETT report- you should not be targeting a Black poor neighborhood!	- K
- oute, poor raginary.	_
	_
	_
	_
	_
	_
	_









Comment Sheet December 2023



Note: Information provided, including name, phone number, and address, may be published and may be subject to release and public disclosure under the Freedom of Information Act. US Army Corps of Engineers. New Orleans District









NAME:	VANESH GUELAVER
	First Name Last Name
ORGANIZATION:	LOWER NINE NIEGHBORHOOD ASSOCIATION
ADDRESS:	1720 CHARBONNET ST NO LA 70117
	Street/Route City State Zip Code
NEIGHBORHOOD:	Bywater Holy Cross Lower Ninth Ward St. Claude
	Neighborhood if not listed:
PHONE NUMBER:	(304) 504-0864
EMAIL ADDRESS:	VANESSA O WERLINGER COM
	Please check box if you wish to receive project updates via email
What are Three Brieri	ities for Improvements Needed In Your Neighborhood?
- 110	NC LOCIL EXPANSION
2. THE CORL	P NEEDS TO INVEST IN OUR COMMUNITY BECAUSE OF
3. THETIZ VI	ANDT IN LEVEE PAILLINES IN 29
Additional Comments	S
FOR THE CORP	OF ENGINEERS TO COME TO THIS COMMUNITY
WITH MITIGATION	IN MONIES 18 YEARS AFTER KATTUNA IS A
SLAP IN THE FA	ACE. NOW THE CORP WANTS OUR PERMISSION
TO FINISH US	OFF AFTER IGULING NETTRLY 500 PEOPLE IN
49 POLLDWING	14TUNA. THIS COMMUNITY WILL BE FURTHER
,	2106ES PROM THE REST OF THE CITY. THIS PROJECT
Warw	THE LAST MAIL IN OUR CONTINS, WE WILL DIE ON
S Allity Colps may be clibi	on provided, including name, phone number, and address, may be published and VINE cleet to release and public disclosure under the Freedom of Information Act.
f Engineers.	
COMMUNI	THES OF COLDR SHOULD NOT HAVE TO WORRY THRY





The Community Opportunities Plan of Action Comment Sheet

December 12,2023

NAME:	Scenian Tull First Name Last Name
ORGANIZATION:	
ADDRESS:	Street/Route City State Zip Code
NEIGHBORHOOD:	Bywater Holy Cross Lower Ninth Ward St. Claude
	Neighborhood if not listed:
PHONE NUMBER: EMAIL ADDRESS:	Please check box if you wish to receive project updates via email
What are Three Priorit	ies for Improvements Needed In Your Neighborhood?
2 3	
Additional Comments	nant this project.
Use an	alternative rule that does not
impact of	Commun ties of
Close Ti	to Canal and keep the St. Cland
bilge de	un permanenty-
The ha	ms outwerth the benefits
Note: Information	n provided, including name, phone number, and address, may be published and





NAME:	Juli & Jones
ORGANIZATION:	Neyhors Fut Lw Banatur
	912 /2017
ADDRESS:	Street/Route City State Zip Code
NEIGHBORHOOD:	Bywater Holy Cross Lower Ninth Ward St. Claude
	Neighborhood if not listed:
PHONE NUMBER:	
EMAIL ADDRESS:	Lalie nota e gorailo com
	Please check box if you wish to receive project updates via email
1. Sec 2. 3.	orities for Improvements Needed In Your Neighborhood?
Additional Commer	nemed about the lace A detail
le project	non . Pende men be 4 temporaril despla
in loto years?	Twhee to ? Sound pile driving,
A~ () 1.	all obrion by le huge problems,
halbe "	

Note: Information provided, including name, phone number, and address, may be published and

may be subject to release and public disclosure under the Freedom of Information Act.



US Army Corps of Engineers. New Orleans District





The Community Opportunities Plan of Action Comment Sheet December \(\frac{1}{2} \), 2023

NAME:				
	First N	lame	Last Nam	e
ORGANIZATION:				
ADDRESS:				
	Street/R	oute	City	State Zip Code
NEIGHBORHOOD:	☐ Bywater ☐	Holy Cross	Lower Ninth Ward	St. Claude
	Neighborhood if not	listed:		
PHONE NUMBER:				~
EMAIL ADDRESS:				
	Please check box it	you wish to rece	ive project updates v	via email 🔲
What are Three Drieviti		ta Naadad la W	· No. ! L L	lo.
What are Three Prioriti				a?
	n e			
	*			
3.				
Additional Comments		1		
- die mo	t hear at	sut th	1 negrati	ne impact.
· Better his	hi sidnit	10/02+	lus ton	
isour ve	,			
	*			
		· ·	•	









NAME:	MARK	MALOUSE	
	First Name	Last Name	_
ORGANIZATION:	- FMIA		_
ADDRESS:	27/6 DAVPHING ST Street/Route	New Author 15 Toll 7 City State Zip Code	-
NEIGHBORHOOD:	Bywater Holy Cross	Lower Ninth Ward St. Claude	
	Neighborhood if not listed:	RIGNY	_
PHONE NUMBER:	504-944-1114		_
EMAIL ADDRESS:	COPA @ MALOUSE.	KT,	
	Please check box if you wish to rece	eive project updates via email	_
1. HAUTINO 2. RELOC		EPLACEMENT PROJEC MENT LOCK FURTHER P.	/
Additional Comments			
I Port	WANT AM MITI	GATION FUNDS.	_
I WANT	THIS PROJECT	TO GO AWAY.	_
I WILL,	ASK ALL POLITICA	HUS WITH ANY SA	~
TO OF	EFUM IT.		
u.u			
	provided, including name, phone number to release and public disclosure under		



US Army Corps of Engineers New Orleans District





The Community Opportunities Plan of Action Comment Sheet December \(\frac{1}{2} \), 2023

NAME:	Eve	Abrams	
	First Name	Last Name	
ORGANIZATION:	U.S. atizev	7	
ADDRESS:	1028 Montegut	87. NO LA	7011/
	Street/Route	City State	Zip Code
NEIGHBORHOOD:	Bywater Holy Cross	Lower Ninth Ward 🔲 St.	Claude
	Neighborhood if not listed:		
PHONE NUMBER:	78-490-9577		
EMAIL ADDRESS:	evea brams@q	mailocom	
	Please check box if you wish to re	eceive project updates via email	
What are Three Priorit	ties for Improvements Needed In	Your Neighborhood?	to for drainage
1. Green in	trastructure: bioswal	Your Neighborhood? les, rain gardens rubs, bird+insec	+ habitat
2. Nanve p	Maistry 1000 Sh	vons, wird insec	<u> </u>
3. 1/10/10/al	he sinces		
Additional Comments		, ,	,
New Orleans	and my neighbo	orhood need.	70
accomodate	e water, the	ough offeen	intrastracture.
native plan	tings, and The	like. We no	aed to
learn trop	n past mista	Kes our tr	1se
belief Th	at we can in	pose our eno	ineering
onto this	landscape wit	hout catastr	ophic
Note: Informatio	n provided, including name, phone num	nber, and address, may be publis	hed and
US Army Corps of Engineers. New Orleans District	ect to release and public disclosure und	der the Freedom of Information	Act.





failure massive flooding, death, wasted
COSOUNCES, A Wider, modernized Capal 13
nowhere near a priority or the people
who inhabit this landscape, juis
lock widening plan is an outdated,
unnecessard expendeture of money, time,
and vosaurchs that will be ruinous
to my community and the city at
lavas This project is a clear
large. This project is a clear of manifestation of greed and hubris.
Why are We STIII Talleng about fulls 450 (150)
day? In 2011, the community clearly
and lawally some out alount ITUD
ridiculous plan a project from another century and a bygone economy, yet here we have again. When won't how listen! New Oxleans the people and communities neither need not here destructive
another century and a bygone economy.
yet here we lare again. When won't
long listen! New O'Pleans Ing pegle
and communities neither need not
WING THE MINISTRATION OF THE WILL THE GREET WITH
wasteful costly, and fointless. Please
Stop, Go away, lock widening!
wasteful costly and pointless. Please Stop. Go away, lock videning! Can we please look at the realities of
climate Charia and Iving with water rainer man
climate chang and living with water rather than the profits of a handful of corporations?
V









NAME:	Dan Sasha Birman First Name Last Name	
ORGANIZATION:		
ADDRESS:	703 Reynes St MUA 78 Street/Route City State Zip Code	117
NEIGHBORHOOD:	☐ Bywater ☐ Holy Cross ☐ Lower Ninth Ward ☐ St. Claude	
	Neighborhood if not listed:	
PHONE NUMBER:	504-782-6978	,
EMAIL ADDRESS:	DS AS HAB @ gmail. com	
	Please check box if you wish to receive project updates via email	
4. More x	Expanding The lock & potection the St Claude & cted Bike lanes on St Claude Ave a his was Claude Ave and draw bridge connecting Est Claude raidge and draw bridge Connecting Exercise Park & H. C. level Ball Field & HC the developers & make them into parks	lots
5. Place	t trees !	
		1001
	provided, including name, phone number, and address, may be published and at to release and public disclosure under the Freedom of Information Act.	







December (3), 2023			
NAME:	Cynthia Cyntemet Fiyst Name Last Name		
ORGANIZATION:	19 Neighborhood Association		
ADDRESS:	Street/Route City State Zip Code		
NEIGHBORHOOD:	Bywater Holy Cross Lower Ninth Ward St. Claude		
	Neighborhood if not listed:		
PHONE NUMBER:	504-451-6387		
EMAIL ADDRESS:	CMALLI EMETA JA NOV. COM Please check box if you wish to receive project updates via email		
What are Three Priori	ties for Improvements Needed In Your Neighborhood? A a top, no ton a robert store Love that a coomidates that maked On 10 M		
Additional Comments	1- drugs		
L want to	pring back to our community		
De should	homeownership and businesses.		
nout, no	eighborhood - Economic		
Wevelop	Ment		

Note: Information provided, including name, phone number, and address, may be published and may be subject to release and public disclosure under the Freedom of Information Act.



US Army Corps of Engineerse New Orleans District





NAME:	MANC' First Name	McVi UE Last Name	
ORGANIZATION:	HOLY CRO	ISS NEIGHBORHOU	<u>D</u>
ADDRESS:	4804 DAUPHIN Street/Route	City State Zip Co	S. LA 7011
NEIGHBORHOOD:	Bywater Holy Cross	Lower Ninth Ward St. Claude	
	Neighborhood if not listed:		
PHONE NUMBER:	(504) 722 -1	727	
EMAIL ADDRESS:	NANG MUVILLA	E	
	Please check box if you wish to re	ceive project updates via email	
What are Three Prioriti 1. 2. 3.		THE RIVER BETTE STREET	
Additional Comments	11	-1:	
eas i e	Home Owner	ship made x neighborhoo	d
		8	
		9	









NAME:	Matther First Name	Morr. Last Nam	ne .
ORGANIZATION:	None		
ADDRESS:	\$38 Lessens Street/Route	St. New Orlean	State Zip Code
NEIGHBORHOOD:	Bywater Holy Cross	Lower Ninth Ward	St. Claude
	Neighborhood if not listed:		
PHONE NUMBER:	415 846 8936	-	
EMAIL ADDRESS:	matt morrize hoten	ail.com	
	Please check box if you wish t	o receive project updates	via email 🔯
What are Three Prioriti	es for Improvements Needed	d In Your Neighborhoo	od?
1.			
2.			
3.			
Additional Comments			
#3 Why w	rould it not be s	sufficient to	repain the
existing look in its current location of configuration			
if that approach would minimize the potential for floodist,			
neighborhood impacts and potental environmental impacts from dredy's, etc.			
I don't believe that the economic to other impacts of the new			
lock plan are clear or that they just by that projectionists			
Note: Information provided, including name, phone number, and address, may be published and			

may be subject to release and public disclosure under the Freedom of Information Act.

US Army Corps of Engineers. New Orleans District





NAME:	Tri bble First Name	Condor Last Name
ORGANIZATION:		
ADDRESS:	5427 N. Villere Street/Route	City State Zip Code
NEIGHBORHOOD:	Bywater Holy Cross	Lower Ninth Ward St. Claude
	Neighborhood if not listed:	
PHONE NUMBER:	504 235-6648	8
EMAIL ADDRESS:	+ CON1126,00	gmail. Com
	Please check box if you wish to rece	,
What are Three Priorit 1. Walking for the entire of the e	ies for Improvements Needed In Y Paths / Connecting Ho re L9 Neighborhood (Also for Itids that a es W/ benches / tra	Your Neighborhood & Cross Neighborhood & CADA Accomodations) we autistic/dog parks, ash cans.









Mauniu First Name	Last Nam	a S ne
¥		
812 Delay Street/Route	City	State Zip Code
Bywater Holy Cross	Lower Ninth Ward	St. Claude
Neighborhood if not listed:		
rese@mayned	ouglas.com	
Please check box if you wish to	receive project updates	via email 🔲
ith on levee		
		*
Te.		
	First Name 812 Deley Street/Route Bywater Holy Cross Neighborhood if not listed: Please check box if you wish to the seef or Improvements Needed HON EVE	Street/Route City Street/Route City Bywater Holy Cross Lower Ninth Ward Neighborhood if not listed: Please check box if you wish to receive project updates tes for Improvements Needed In Your Neighborhood









NAME:	ROX3NVL MOUVE First Name Last Name		
ORGANIZATION:	NA		
ADDRESS:	812 Delevy St. New Orleans UA 70117 Street/Route City State Zip Code		
NEIGHBORHOOD:	Bywater Holy Cross Lower Ninth Ward St. Claude		
	Neighborhood if not listed:		
PHONE NUMBER:	360.483.9027		
EMAIL ADDRESS:	MNOX3NNEMOORE @9M311 com		
	Please check box if you wish to receive project updates via email 🏻 🖾		
What are Three Prioriti	ties for Improvements Needed In Your Neighborhood?		
1. Plant tr		1001	
2. Program	to heep streets clean Duration @ song	NIS, etc.)	
3. <u>Covered</u>	5 0MS 240DS		
Additional Comments	1. 01 (1.11 1.11		
1 support ref	plaing the St. Claude bridge. I partie	1	
Support hee	eping the bridge open during consta	action	
5 building	the how one to include a safe		
bilhe patri	9. pedestrian sidewalk. MSO, if yo	m	
could clearly	y post the curfew for opening the	,	
bridge that	- would be super helpful. Thank	you!	
Note: Information provided, including name, phone number, and address, may be published and may be subject to release and public disclosure under the Freedom of Information Act. New Orleans District			





NAME:	First Name Last Name
ORGANIZATION:	SCLF /
ADDRESS:	Street/Route City State Zip Code
NEIGHBORHOOD:	Bywater Holy Cross Lower Ninth Ward St. Claude
	Neighborhood if not listed:
PHONE NUMBER:	49 960 9189
EMAIL ADDRESS:	POSERGANARA AZ CO GOMANI - COMO
EMAIL ADDRESS.	Please check box if you wish to receive project updates via email
	_
What are Three Prior	ities for Improvements Needed In Your Neighborhood?
1. Police	2 SW3SAFON
2. Urb	M GARDEN & PATES
3. Shr	20 WC
Additional Comments	
We Nee	d More Small Biz-Food Storges
	on provided, including name, phone number, and address, may be published and
S Army Corps may be sub	ject to release and public disclosure under the Freedom of Information Act.



US Army Corps of Engineers. New Orleans District





Comment Sheet December 13, 2023

NAME:	FREDDIE 10NZO	
	First Name Last Name	
ORGANIZATION:	HOLY CRUSS Neighborhood	arroc
ADDRESS:	4804 Dauphine ST Street/Route City State 2	Zip Code
NEIGHBORHOOD:	☐ Bywater ☐ Holy Cross ☐ Lower Ninth Ward ☐ St. Cl	*
	Neighborhood if not listed:	
PHONE NUMBER:		7 - 4
EMAIL ADDRESS:	predhe e grail. don	
	Please check box if you wish to receive project updates via email	
What are Three Priorit	ities for Improvements Needed In Your Neighborhood?	,
1/	no widening of the levy	
2.	Dase the Meighborhood "as	ay Vo
3.	page the wergresor noon as	<u> </u>
Additional Comments		
1	more trees and less	
bligh	I and pot holes.	
	/	
	*	
Note: Information	on provided, including name, phone number, and address, may be published	d and

may be subject to release and public disclosure under the Freedom of Information Act.



US Army Corps of Engineers. New Orleans District





The Community Opportunities Plan of Action

Comment Sheet December <u>B</u>, 2023

NAME:	Pall Edwards
	First Name Last Name
ORGANIZATION:	Holy Cross NA, HA LA Neighburhoad Resc
ADDRESS:	Street/Route City State Zip Code
NEIGHBORHOOD: 🎪	Bywater Holy Cross Lower Ninth Ward St. Claude
7 Jun	Neighborhood if not listed:
PHONE NUMBER:	323,640-0795
EMAIL ADDRESS:	miledwards 1. @ mae, con
	Please check box if you wish to receive project updates via email
	-
What are Three Prioriti	es for Improvements Needed In Your Neighborhood?
1. Offerdable	Unung with lease to own programs
Similar of	home Buyer program & Fawling
2. 1197 1 mu	Mond wingers Woltens & Sunger
3.	
Additional Comments	
Tun project is	yet another example of Emmountal
Racisim	The nitegation ideas presented
are nostly o	The Corp was
responsible	for the provly muit levels, they
failed duri	ing Katma & now fre corp wante to
decimate &	hie neighbor hood even more -
Find anoth	er soute for another Canal y Mily provided, including name, phone number, and address, may be published and
S Army Corps Fengineers, may be subject	ct to release and public disclosure under the Freedom of Information Act.
ew Orleans District Medded.	I was told by a long Reyonsestive



That most of The shipping going throughthe
Juagest about this information of that, "will
Inought about this information is that, "WILD
TUAST FUTURE?"
With the nurve forward Electric Cars, Solar, &
word - me way and maybe sooner than
later we will deplete the available oil &
coal in the earth.
A CIANA
Overall This project is just so whome on
mayy levels - the Total deignbur hood against
it formions at everymeeting of attend, and
being retired ago to a lot of meeting of
Nave get in 4 years net a reignbor mad
- y in favor of my project-
The applicable best idea is to close the fine
whe fin is such in recorded the neighborhood
to New orleans, Extend the 37 Claude
greet can to the Baraachs. That would
improve the neighbor hood.
- The same of the









The Community Opportunities Plan of Action Comment Sheet December 13, 2023

NAME:	Valentina First Name	Last Name	
ORGANIZATION:	No. 100		
ADDRESS:	3155 N Rocheblave Street/Route	St NO LA 10117 City State Zip Code	
NEIGHBORHOOD:		ower Ninth Ward St. Claude	
	Neighborhood if not listed:	ath	
PHONE NUMBER:	3.7	10	
EMAIL ADDRESS:	MAIL ADDRESS: Valentina aka firefy @ gmail.com		
	Please check box if you wish to receiv	e project updates via email 🔼	
What are Three Prior	ities for Improvements Needed In Yo	ur Neighborhood?	
1. Better	mads @	Level reinforcement	
2. Community park / play ground			
3. Increase	d Jusinesses		
Additional Comments	₹2.00 m i i i i i i i i i i i i i i i i i i		
· How does esse	intially fearing up + re more beneficial	ebuilding the lock	
one to be	more beneficial	than building a new	
toch further	downriver)	3	
	this project comper which are lessered	sate homeowners	
whose proper	otics are lessered	in value can't sell	
1	ongoing construction		
US Army Corps of Engineers. When Orleans District	on provided, including name, phone number ject to release and public disclosure under t	, and address, may be published and the Freedom of Information Act.	



0

	construction vibrations etc.? Our horricane
	insurance + property wasterness are
	increasingly high, how can one hope to
	sell a home for its pre-construction value
0	How does the constriction impact residents!
	ability to evacuate from humicanes?
	100000000000000000000000000000000000000
(The community has spoken against this
	project reprotedly for many years What
	egal filing does it take to cease
	this project??
	. *









The Community Opportunities Plan of Action Comment Sheet December 13, 2023

NAME:	First Name Cast Name	
ORGANIZATION:		
ADDRESS:	Street/Route City State Zip Code	
NEIGHBORHOOD:	☐ Bywater ☑ Holy Cross ☐ Lower Ninth Ward ☐ St. Claude	
	Neighborhood if not listed:	
PHONE NUMBER:	504-810-910=	
EMAIL ADDRESS:	cameron oatis	
	Please check box if you wish to receive project updates via email	
What are Three Priorities for Improvements Needed In Your Neighborhood? 1. Morehomes. 2. Splash pod. 3. pool. Additional Comments		
(46)		
	*	









The Community Opportunities Plan of Action **Comment Sheet** December 13, 2023

NAME:	Jeremy	Oatis	
ORGANIZATION: ADDRESS:	First Name 735 Flood Street/Route	SH NOLA	70117 State Zip Code
NEIGHBORHOOD:		Lower Ninth Ward	
W/V	Neighborhood if not listed:	170 a 170 a	
PHONE NUMBER: EMAIL ADDRESS:	jeremyoatis(@yahoo.con	
What are Three Prioriti	Please check box if you wish		
1. Better. 2. Get C	es for Improvements Neede Roads		
3. More	green space	properties + + Police Car	mera's
Additional Comments	Λ î		
the comm	()	1	nd keep









The Community Opportunities Plan of Action Comment Sheet December 13, 2023

NAME:	J D M n First Name	De Priest Last Name
ORGANIZATION:		
ADDRESS:	Bienvenne St. Street/Route	N.O. LA 70117 City State Zip Code
NEIGHBORHOOD:	Bywater Holy Cross Lo	wer Ninth Ward St. Claude
	Neighborhood if not listed:	
PHONE NUMBER:		
EMAIL ADDRESS:	Please check box if you wish to receive	e project updates via email
What are Three Prioriti	es for Improvements Needed In You	ır Neighborhood?
1. Close +	he canal!	
2. Impron	e transportation	ж
3. Encour	age businesses	toopen
Additional Comments	Zero. il	
There is	O Community	support for
this proje	ct! The only sup	port for this is from
big busines	s interests who a	port for this is from do not care about
the health,	safety organit	Ly of life in this
		do not move forward
with this	project! The	information
Note: Information	provided, including name, phone number.	and address, may be published and



may be subject to release and public disclosure under the Freedom of Information Act.





presented on the slides at this meeting
is false. It said wait times on the
St. Claude bridge are 7-10 minutes max.
This is false! I waited longer than this,
this morning. We don't need a new bridge
wented no bridge. The canal cat off
transportation opportunities to this reighborhood
including street car lines and streets.
Reconnect the grid! The IHNC is a
man-made disaster that has already
killed many people and will do so again!
Protect people! You are the government.
Your job is to protect people not put them
in danger! This canal increases flood
risk, and it cuts off neighborhoods from
economic and medical opportunities elsewhere
in the city this canal leads to segregation
and should be filled in and closed in order
to close a negative chapter in the history of
USACE,









The Community Opportunities Plan of Action **Comment Sheet** December 13, 2023

	1001	11.000	
NAME:	LOK/ First Name	HUT/ON Last Nan	ne
ORGANIZATION:	KONE		
ADDRESS:	P.O. Box 1245 Street/Route	Braithwaite,	State Zip Code
NEIGHBORHOOD:	Bywater Holy Cros	s Lower Ninth Ward	St. Claude
	Neighborhood if not listed:	St. Bernard	
PHONE NUMBER:	586-909-	9082	
EMAIL ADDRESS:	lorighutton	aol. com	
	Please check box if you wish	to receive project updates	s via email 🔟 🦳
1. Graffic	les for Improvements Need Parking nability c Opportanities	ed In Your Neighborho	od?
Additional Comments			
Parking Plan for	Construction Worker	Parking Areas	during Various
stages to avoice	1 on-street over a	rowding_	· ·
3) Install EV lev	Level 3 charging cel 2 slow chargers	at parking lots	for walking/biking
1) Business Off	ortunity: Kayak.	tours of finish	ed lock
Note: Information	provided including name phone	number and address may	he published and



may be subject to release and public disclosure under the Freedom of Information Act.







The Community Opportunities Plan of Action

Comment Sheet December <u>3</u>, 2023

NAME:	First Name Last Name
ORGANIZATION:	Sky he lock
ADDRESS:	Street/Route City State Zip Code
NEIGHBORHOOD:	Bywater Holy Cross Lower Ninth Ward St. Claude
	Neighborhood if not listed:
PHONE NUMBER: EMAIL ADDRESS:	Please check box if you wish to receive project updates via email
What are Three Prior 1. 2. 3.	ties for Improvements Needed In Your Neighborhood? Ses Borons Wald world Sicane Processing FROM Hie My affine
Additional Comment	S
Peax	Bay away 1
US Army Corps of Engineers or New Orleans District	ion provided, including name, phone number, and address, may be published and bject to release and public disclosure under the Freedom of Information Act.





The Community Opportunities Plan of Action Comment Sheet

December <u>13</u>, 2023

MANAG	JUCKE FRENCH
NAME:	First Name Last Name
ORGANIZATION:	sy
ADDRESS:	are Tricon St.
	Street/Route City State Zip Code
NEIGHBORHOOD:	Bywater Holy Cross Lower Ninth Ward St. Claude
	Neighborhood if not listed:
PHONE NUMBER:	
EMAIL ADDRESS:	
	Please check box if you wish to receive project updates via email
What are Three Prioriti	es for Improvements Needed In Your Neighborhood?
1. Close	The Lock
2. USe	11 1
3.	
Additional Comments	
The out	ice ments are Lovely but
you can	mat guarantee that
fuiswal	2 will not couse flooding
or increa	are the rick of justife flooding.
To would	as in the gorden district, we not be having this convergets
	provided, including name, phone number, and address, may be published and
may be subject	ct to release and public disclosure under the Freedom of Information Act.





The Community Opportunities Plan of Action Comment Sheet December 4, 2023

NAME:	NANCY CRAHAM First Name Last Name	
ORGANIZATION:	NEIGHBORS FIRS, FOR BY WATER	
ADDRESS:	900 BARTHOLOMENS, CONDO 900, N.O. CA FOIT Street/Route City State Zip Code	
NEIGHBORHOOD:	Bywater Holy Cross Lower Ninth Ward St. Claude	
	Neighborhood if not listed:	
PHONE NUMBER:	504-810-5918	
EMAIL ADDRESS:	NANCY EG SKO EMAK. COM	
	Please check box if you wish to receive project updates via email	
What are Three Priorities for Improvements Needed In Your Neighborhood? 1. PRESERVATION OF HISTORIC CHARACTER 2. RETENTION & INCREASE OF TREE CANOPY 3. REMONAL OF EXCESS CONCRETE FOR CINTROVMENTH - FLIENDLY WHIER FLOW; & 4. IMPROVED IRANSPORTATION CORTZIDERS - STREETS F FLOW 5. AFFORD ASJLE HOWSING		
	in provided, including name, phone number, and address, may be published and	





The Community Opportunities Plan of Action Comment Sheet December 4, 2023

NAME:	Walter Keith First Name	Last Name
ORGANIZATION:		
ADDRESS:	741 Lessefs ST Street/Route	City State Zip Code
NEIGHBORHOOD:	Bywater Holy Cross Lower	Ninth Ward St. Claude
	Neighborhood if not listed:	
PHONE NUMBER:		
EMAIL ADDRESS:	wkeith hursto and	il, von
	Please check box if you wish to receive pro	oject updates via email
1. Preservat 2. of our s	es for Improvements Needed In Your N	eighborhood?
Additional Comments		0
to gronoto	healthouse one not	adequate to
luf our	ocquesience to this to good infor the Corp	s of Engineers bud
for this are	a was the misisypi	River Gulf Orther
Plane	just liave us dem	









The Community Opportunities Plan of Action Comment Sheet December 14, 2023

NAME:	First Name	Last Name			
ORGANIZATION:					
ADDRESS:	M623 Madei 112 Street/Route	City State Zip Code			
NEIGHBORHOOD:	Bywater Holy Cross Lov	wer Ninth Ward St. Claude			
	Neighborhood if not listed:	tily			
PHONE NUMBER:	504-762-18	33			
EMAIL ADDRESS:	Calenzyfu (2)	gn zil			
	Please check box of you wish to receive	project updates via email			
What are Three Priorition	What are Three Priorities for Improvements Needed In Your Neighborhood?				
2. 100	dC	,			
3. No 10	odC				
Additional Comments					
- A Hlagh	I dan't live	- in this			
neighbar	hood new my	family does.			
Mrs proje	ect will dosts	of their way			
of like	a home value	. It is unnecessary			
The Carys	' Shavia in th	Urli cone Katruiz			
broke in	my trust you 1	wight have built			
WHI Note Information	manifed including pages where the con-	1			
US Army Corps of Engineers. New Orleans District	provided, including name, phone number, a et to release and public disclosure under the	Freedom of Information Act.			





The Community Opportunities Plan of Action Comment Sheet December 4, 2023

NAME:	OUVIA First Name	KLE/N/ Last Name	i .	
ORGANIZATION:		,		
ADDRESS:	1218 Kentucky Street/Route	New Orlans CA	70117	
NEIGHBORHOOD:	Bywater Holy Cross	•	Zip Code . Claude	
	Neighborhood if not listed:			
PHONE NUMBER:	504 617 0086			
EMAIL ADDRESS:	oklemen Shormail.			
	Please check box if you wish to rece	ive project updates via emai	I 🔲	
What are Three Priorities for Improvements Needed In Your Neighborhood? 1. Safer Pedestrian Bike Crossing @ Paleinel & St. Claude 2. 3.				
Additional Comments	h		0 10	
	edone about the vibra	1		
years construction	on. Will the army	CORPS be resp	onsible	
about for dan	rage incurred, and w	hat Sort of pro	cess is	
in place for that. Will ittor property values be affected?				
Will funding for insulation be provided for sound				
impact.		1		
Note: Information	n provided, including name, phone numbe	er, and address, may be publis	shed and	

may be subject to release and public disclosure under the Freedom of Information Act.



US Army Corps of Engineers. New Orleans District





The Community Opportunities Plan of Action Comment Sheet December △, 2023

NAME:	First Name	Bland Last Nam	ne - ,
ORGANIZATION:			
ADDRESS:	1228 TENNESSEE Street/Route	St. NEWOR	State Zip Code
NEIGHBORHOOD:	Bywater Holy Cross	Lower Ninth Ward	St. Claude
	Neighborhood if not listed:	2	
PHONE NUMBER:	504-236-40	12	
EMAIL ADDRESS:	blandkevinglidg	mail. Low	
	Please check box if you wish t		via email 🔲
1. RECREC 2. POLICE 3. SUPERM Additional Comments		=MEN7	
10 to 13 y	Enns 15 A VERY	LONG TIME	6
EDURE AN	CONSTRUTION PR	10 JECT AS 1	316 AS
THIS. 77 SO	SUNDS LIKE GO	OD IMPROVMO	INT TO THE
AREA BUT 1	WHEN YOU HAVE	ELDERLY PAI	2ANTS
TO GET BAC	K + FORTH TO 7	UE DOCTORS	6 N A
TIMELY MAN	INEN THIS WILL	BE A DISAST	En For THAT.
4 111			







IN	MY	OPVI	V ILON	I	Poi	VOT	WA	VÍ	7141	5	
Loc	16	PROJ	ELT	Fe	on.	PER	SON A	L	Rea	50N,	۶.
No.							Mr.	KEV	12	BLA.	D
-											
							,				
								N.			
		-74									
_		-									
											, ,
	II .										
3											
					_						
-									157		









The Community Opportunities Plan of Action Comment Sheet December 1, 2023

NAME:	<u>Cavoline</u> First Name	W://:	aus
ORGANIZATION:			<u> </u>
ADDRESS:	1325 Ker Street/Route	ntucky St. W. b.	La 7011- State Zip Code
NEIGHBORHOOD:	Bywater Holy Cross	Lower Ninth Ward	St. Claude
	Neighborhood if not listed:		
PHONE NUMBER:	504-237-	3714	
EMAIL ADDRESS:	Caroline swi	11iam 5320 a) gmail
		to receive project updates via	
1. Walk	es for Improvements Neede Trail Park Station Better Bu		
Additional Comments Frank f	o Know is i ouses being e more it	+ really 0	aly
Three ha	uses being	taken or a	could
there b	e more it	this Proj	ect
fro cae de	bwhen w	" M People	Know.
		9	









The Community Opportunities Plan of Action Comment Sheet December <u>火</u>, 2023

NAME:	JOHN	ANDREWS	
	First Name	Last Name	
ORGANIZATION:	NEIGHBORS F	IRST FOR BYW	ATER
ADDRESS:	819 LESSEPS		70117
	Street/Route	City Stat	e Zip Code
NEIGHBORHOOD:	Bywater Holy Cross	Lower Ninth Ward	St. Claude
	Neighborhood if not listed:		
PHONE NUMBER:	504-813-6675	•	
EMAIL ADDRESS:	wehatecompu	ters @ cox. M	ET
	Please check box if you wish to re	ceive project updates via em	ail 🔟
What are Three Prioriti	ies for Improvements Needed In	Your Neighborhood?	
	AVED STREETS		
-	IN COMPLETELY	THE MRGO AN	IN RETURNS
3. TH			
3.		11 -210 1101	a serone
Additional Comments			
THIS SEEN	OS LIKE A TREME	NDOUS AMOUN	TOFTAX
PAYER D	OLLARS THAT BE	ENEFITS ONLY	BARGE
Com PAN	Y FLEET OWNERS	IF THEY ARE	EPUSHING
	AIN AND IF THE		
THE BARG	E COMPANY'S BOT	TOM LINE M	AKE THEM
	IT WITH LOCK-	1	
TAX DO	LARS TO IMPROL	DE THE BOTTO	MI LINE
	n provided, including name, phone num ect to release and public disclosure und	ler the Freedom of Informatio	n Act.
lew Orleans District	A FEW WEALTH	Y BARGE PL	EX OWNERS!





The Community Opportunities Plan of Action **Comment Sheet** December 1/2, 2023

NAME:	Beverly Andrews First Name Last Name
ORGANIZATION:	N.FB
ADDRESS:	819 Lesseps St., N.C., La. 70117 Street/Route City State Zip Code
NEIGHBORHOOD:	Bywater Holy Cross Lower Ninth Ward St. Claude
	Neighborhood if not listed:
PHONE NUMBER:	(504) 232 -0432
EMAIL ADDRESS:	wehate computers o cax not
	Please check box if you wish to receive project updates via email
	ies for Improvements Needed In Your Neighborhood?
2.	Y EPGIT S
3.	
Additional Comments	
Widening	the lock does not benefit the
	s along the canal.
I persona	My like our old historie bridge-
Maybe some	of this money could be put into its
	ind make it a tourist attraction.









The Community Opportunities Plan of Action **Comment Sheet** December <u>4</u>, 2023

NAME:	MR MRS FRANK First Name	LAPLACA Last Name
ORGANIZATION:	HOME OWNER RESIDE	
ADDRESS:	4511 SAINT CLAUDE Street/Route	N.O, LA. 70117 City State Zip Code
NEIGHBORHOOD:	Bywater Holy Cross	Lower Ninth Ward St. Claude
	SANGE JAUNE LOWER STA	POLAND AVE.
PHONE NUMBER:	504-292-7831	CELL POLAND AVE.
EMAIL ADDRESS:	FISHMANIZOCOX,	NET
	Please check box if you wish to rece	ive project updates via email
1. THE S	riorities for Improvements Needed In Y TREET IN FRONT OF MY H	HOME NEEDS TO
	LEVATED A COUPLE OF A	EET, BECAUSE ITS
3. <u>LOW</u>	AND FLOODS	
Additional Comm	ents	WETAL DOLF
ALSO-ON	THE OLD ELIVATED ROADW	LY RAPIPS, THE POLL
LIGHTS ON	THE BRIDGE RAMPS, NEED	AND DIGHTEN AFTER
SAND BL	ASTED OR REPLACED BECAUSE ALL POLE L	I'CHE ADE PUCTY VEDY
CLEANED	BECAUSE ALL TOLE 2	CHID PAUDITION
BAD, AND	HAVE BEEN IN THIS	BAD CONDITION
	959 WHEN WE MON	EV TEKE
US Army Corps of Engineers may be	mation provided, including name, phone numb e subject to release and public disclosure unde	er, and address, may be published and or the Freedom of Information Act.

US Army Corps of Engineers. New Orleans District





The Community Opportunities Plan of Action

5500		Comment Sheet December <u>14</u> , 2023
+ 90	NAME:	Cara Stewart
+ismout	ORGANIZATION:	First Name Last Name
Public 1	ADDRESS:	907 Grandi St New Orleans CA 70117 Street/Route City State Zip Code
	NEIGHBORHOOD:	Bywater Holy Cross Lower Ninth Ward St. Claude
mprieued		Neighborhood if not listed:
d m	PHONE NUMBER:	(917) 923 - 3982
2	EMAIL ADDRESS:	Please check box if you wish to receive project updates via email
Funds	1. Ability	
Some		ing additional flood risk due to dredging etc.
3	Additional Comments	to live at due to hoise + traffic + construction
please	to improve	"efficiency" for oil ges / suppling industries
- Smt		e of he upper + lower 9th ward. As a
do 1		in Holy Cross I do not support this and
N.	Warry that	f will vegetively truck me truly neighbors of years of coustry than traffic, damage to house reprovided, including name, phone number, and address, may be published and ect to release and public disclosure under the Freedom of Information Act.
3	and dema	





The Community Opportunities Plan of Action Comment Sheet December ⊈, 2023

NAME:	MAXWELL	Claredvin	
	First Name	Last Name	
ORGANIZATION:			
ADDRESS:	3702 55 CV Street/Route	City State	Zip Code
NEIGHBORHOOD:	Bywater Holy Cross	Lower Ninth Ward 🔲 St	. Claude
	Neighborhood if not listed:		
PHONE NUMBER:			
EMAIL ADDRESS:			
	Please check box if you wish to re	eceive project updates via emai	
What are Three Priorition	es for Improvements Needed In	Your Neighborhood?	
1.			
2.			*
3.			
Additional Comments			
THE PORT HAS	PULLED OUT + THE B	AVEGE TRAFFIC LSI	JT BNOUBH
	I'm Frey No		
Throught with	IT, YOU BETIER BUI	UD A TON OF (LIMATE -
RESILIENT AFFORDA	OSIE LIGURING + BUS &	PEDESTRUM INTER	STOW UTURE









The Community Opportunities Plan of Action Comment Sheet December 14, 2023

NAME:	MARGIE PEREZ
	First Name Last Name
ORGANIZATION:	
ADDRESS:	1801 ALVAR ST. NO. LA 70117 Street/Route City State Zip Code
	Street/Route City State Zip Code
NEIGHBORHOOD:	☐ Bywater ☐ Holy Cross ☐ Lower Ninth Ward ☐ St. Claude
	Neighborhood if not listed:
PHONE NUMBER:	
EMAIL ADDRESS:	
	Please check box if you wish to receive project updates via email
What are Three Prioritie	es for Improvements Needed In Your Neighborhood?
1. SAFETY	
2. HEALTHIG	ER + AFFORDABLE FOOD
3. BETTER	54REE45
Additional Comments	
AND SOUTH	SOMED THE BILLIONS OF TAX DOLLARS
SPENT ON T	HIS WILL NEVER EQUAL THE BENEFIT
to TH€ COM	MUNITY. IT WILL ONLY MAKE
RICH CORPOR	TIONS RICHER. IF THE PORT OF NEW ORLEANS
DOEST SEE THE	E BENEFIT OF IT, THEN HOW CAN THIS BE
JUSTIFICOPTHIS	WILL MOST LIKELY MOVE FORWARD. IF IT DOES, THEN I HE COMMUNITY WILL MOVE AND NOT BE FORGOTTEN.
Army Corps Engineers may be subject	provided, including name, phone number, and address, may be published and to release and public disclosure under the Freedom of Information Act.





The Community Opportunities Plan of Action **Comment Sheet** December 4, 2023

NAME:	Lucinda Broussand First Name Last Name	
ORGANIZATION:		
ADDRESS:	403 7 N. Villere St., NO La 70117-523 Street/Route City State Zip Code	1
NEIGHBORHOOD:	Bywater Holy Cross Lower Ninth Ward St. Claude	
	Neighborhood if not listed:	
PHONE NUMBER:	(504) 435-1152	
EMAIL ADDRESS:	None	
	Please check box if you wish to receive project updates via email	
1. SOUNCE	ties for Improvements Needed In Your Neighborhood?	









The Community Opportunities Plan of Action Comment Sheet December 14, 2023

NAME:	Marie Broussard-Nutter First Name Last Name
ORGANIZATION:	Myself
ADDRESS:	4037 N. VIII CREST, NOIH 70117 Street/Route City State Zip Code/
NEIGHBORHOOD:	Bywater Holy Cross Lower Ninth Ward St. Claude
	Neighborhood if not listed: Upper 9Th Ward
PHONE NUMBER:	504-205-4263
EMAIL ADDRESS:	nanutshell 442@ yahoo com
	Please check box if you wish to receive project updates via email
What are Three Prior 1. CV W 2. COO C 3. TV at Additional Commen	fic and Train delays,
Additional Commen	is a second seco









The Community Opportunities Plan of Action Comment Sheet December 4, 2023

	NAME:	Shannon	Faulsted		
		First Name	Last Name	8	
	ORGANIZATION:				
	ADDRESS:	1720 Kentucky	7 NOVA	70117	
		Street/Route()	City	State Zip Code	
	NEIGHBORHOOD:	☐ Bywater ☐ Holy Cross	Lower Ninth Ward	St. Claude	
	,	Neighborhood if not listed:			
	PHONE NUMBER:	504 399 1000			
	EMAIL ADDRESS:	faulstick@gmai	.com		
		Please check box if you wish t	o receive project updates vi	a email 🔟	
	What are Three Prioriti	ies for Improvements Neede	d In Your Neighborhood	?	
	1.				
	2.	/			
	3.	*			
	Additional Comments			,	
	- property va	lue disruption o	lue to const	uncturn	
	- flood vist	c during constr	nction		
	- public heal	th concerns du	e to growd	I water con	tamination
	- dust in a	ir - work know	out Utun w	late	
	- this project	+ will go on -	for an entire	e generatur	n ·
	ir starte	a for No radu	d value other	er than a	- 1
ſ	blip of br	ofits for commerce	ce which will	a never mak	ed
US	Army Corps Engineers may be subject	provided, including name, phone rect to release and public disclosure	under the Freedom of Inform	e published and nation Act.	
Ne	w Orleans District DWCF - wto	ally community			



- worry about how many "wavers" will be applied for if materials such as sediment contain M not meet safe criteria for Aspersal	inarts
M not meet safe criteria for Aspersal - no amount of public "sprucing" up is worth the potential health rick and asset devaluate that will result from this project	vrs
	ī
	ž.









The Community Opportunities Plan of Action Comment Sheet December 4, 2023

NAME:	Sousse	Deponent	
	First Name	Last Nan	ne
ORGANIZATION:	701 DESLON	DE ST.	
ADDRESS:	197 LA	2017	
,,,,,,,,,,,,,,,,,,,,,,,,,,,,,,,,,,,,,,,	Street/Route	City	State Zip Code
NEIGHBORHOOD:	☐ Bywater ☐ Holy Cross	Lower Ninth Ward	St. Claude
	Neighborhood if not listed:	[4]	
PHONE NUMBER:	364/945	-8133	
EMAIL ADDRESS:			
	Please check box if you wish to	receive project updates	via email
What are Three Priorit	ies for Improvements Needed	In Your Neighborhoo	od?
1.			
-			
J	97		
Additional Comments			1
The 51	neefings "	leave,	kera
Inda	11/1 956	1271.3	/
- Veran	is a array	pointing	1 can't
pellier &	my fal	o dollar	s are
0072 T	6 a. PR	film -	and how
Om man	Amie	la ber	a del D
h/ dmo	+ knows	in vero	mes to
www.wi	, -ven	11 128/	10
Marie Information	and the desiration are a series of	maken and address man	the modellaboration of







LEAI questions about mitisating	
harm to property value a How, Will. Jan Make. Whole	,
- How, Will. Jan Make. Whole	/
- Jue. Communities. you. Are-	
Almet. Jo- Diegoroy. M. H	U o
have of - " DM MERCE"	?
This project that NO bene	47
to the communities of noil	
Mayn.	
FILL & M. IN.	
. *	









The Community Opportunities Plan of Action Comment Sheet December ←, 2023

NAME:	Anwun	Darron	J
	First Name	Last Nam	е
ORGANIZATION:			1
ADDRESS:	4500 St claude	& 4726 St	claude 701/7
	Street/Route	City	State Zip Code
NEIGHBORHOOD:	Bywater Holy Cross	Lower Ninth Ward	St. Claude
	Neighborhood if not listed:		
PHONE NUMBER:	802 275 9	3915	
EMAIL ADDRESS:	anwyngra	ce@ gmai	1.com
	Please check box if you wish t	o receive project updates	via email 🔟
	ies for Improvements Needed		
1. Better	access to affor	dable heal	thy food
2. more	reliable public	c transpor-	tation
	infrastructure for		
Additional Comments			
1 do not war	nt this project +	to come to	frition, we do
not need an	iew lock that	ts main pu	rpose is to
Support more	oil & gas we	need to r	nove away from
fossil fuels T	his project wil	Il nove a	waste +
		1	
			ntucky & St claude
and i have	land on the	holy cross	side of st.
Note: Information	provided, including name, phone i	number, and address, may	be published and
	ct to release and public disclosure		



clarde between Jordan St & sister st. trees project knows you do Vnne Cec Som orlean Improve NO benefit. whose Their are 10 home Makine force Shame bn this Shame on Note: Information provided, including name, phone number, and address, may be published and Those who are US Army Corps of Engineers. New Orleans District may be subject to release and public disclosure under the Freedom of Information Act. do not want it



Email Comments



The Community Opportunities Plan of Action **Comment Sheet** December 13, 2023

NAME:	Tamalya First Name	Last Name	
ORGANIZATION:			
ADDRESS:	6017 Chartre Street/Route	City State Zi	701(7 p Code
NEIGHBORHOOD:	Bywater Holy Cross	Lower Ninth Ward 🔲 St. Clau	ıde
	Neighborhood if not listed:		
PHONE NUMBER:	206)226-388=	2	
EMAIL ADDRESS:	_ tamalyadallala	Oyahoo, com	
	Please check box if you wish to recei	ive project updates via email	
What are Three Priorition	es for Improvements Needed In Yo	our Neighborhood?	
1. Blight	pusinesses in Comm	ercially Zoned Are	as_
			theus
	Detween Holy (POSS	AND BYWATER	
Additional Comments		1	
	FINA, St. CLAUde A		
State of bli	ght, Even when	people, like Sou	Kosa
try to deve	lope they get st	opped by perr	not issues.
Property Own	vers Along St. Cla	ude leave old	buildngs
to rot And	don't fake care	of upheep or	development,
LAWS Should 1	a Enforced to Sto	of the blight,	
Note: Information	provided including name phone number	and address may be nublished a	and
Army Corps may be subject	provided, including name, phone number It to release and public disclosure under t	the Freedom of Information Act.	ina ,



US Army Corps of Engineers. New Orleans District



St. MAUCICE

US Army Corps of Engineers. New Orleans District





Gather Virtual Room Comments

ID	Comment Date	First Name	Last Name	Neighborhood	What improvements are most important to you?	Comment
V1	12/7/2023			Holy Cross	Noise Reduction, Economic Opportunities, Transportation and Traffic Improvements, A permanent bridge on St Claude would be dreamy	Insulation and sound proof windows would be very welcome. Maintained parks would be amazing. Economic incentives for businesses to open (like a real grocery store on the lower ninth ward side of st. claude would be big boon to the neighborhood). A permanent walking/biking bridge would make the lower nine a real part of the city and less cut off. In Bywater, a bridge on St Claude that passes over the railroad tracks would also be nice. The Lower Nine just feels separated from the city by the canal, and this project in the short term would make that worse, but if in the long term, investment were made to solve the separation of the area from the rest of the city and also beautify the area, there would be a case for popular support.



ID	Comment Date	First Name	Last Name	Neighborhood	What improvements are most important to you?	Comment
						Please purchase all the homes most affected by this project. The city has not made any attempts to restore our neighborhood or foster new development. This project will absolutely tank home values, leaving people trapped in the devalued assets. No amount of sound proofing or re routing traffic will mitigate the loss of equity/value and stop the destruction of generational wealth through homeownership.
						This project does not benefit the public and there is no evidence that this will directly benefit the communities most affected. Do the corporations driving barges pay money to the port to pass? A toll system should be implemented to repay the community for the inconvenience and devastating disruption.
						Will the construction companies be providing jobs to people in the community?
						Sound and vibration is addressed in the virtual boards but what about airborne hazards such as dust and contaminants? What is the plan to reduce the air pollution?
		Marc	Apost	Lower Ninth	Quality-of-Life Improvements, Economic Opportunities,	Whether there is a temporary bridge or not this project will ultimately cause massive automobile emissions from traffic backups. How will this affect air quality over the 10+ years?
V2	12/10/2023	0	olico	Ward	Home values	



ID	Comment Date	First Name	Last Name	Neighborhood	What improvements are most important to you?	Comment
						I am against this project.
						The 13-year, \$1 billion project would only benefit shipping companies. By moving the lock 12 blocks further into the neighborhood, the higher water table from the Mississippi River would put tremendous pressure on the levee walls beside private homes.
						The historic bridge will be destroyed and its massive concrete base dynamited. Constant pounding to install pilings will shatter the foundations of nearby Victorian-era shotgun homes. New bridge ramps will extend further into the neighborhood, homes will be seized and torn down through eminent domain.
						Toxic sediment lying at the bottom of the Industrial Canal will be unearthed, not far from a brand new public high school. A 1997 McKnight study proved there are carcinogenic materials remaining from World War I era that would be disturbed without a safe disposal plan, raising public health risks.
						Needless to say, commercial investment in our neighborhood will come to a complete stop. Property values will plunge and traffic to and from New Orleans will be permanently stalled. Both bridges will be up for longer periods, simultaneously. Fifty thousand people who live east of the canal who need to travel over the bridges will require at least an extra 20-30 minutes each direction. Traffic will be backed up for blocks.
						All this dislocation so that two barges can travel through the canal at the same time! The Corps refuses to consider other sites in more rural areas where there is less traffic and human habitation. To add insult to injury, if the walls were to burst again, the government would not be liable for damages; homeowners bear all the risk.
V3	12/11/2023	Zac	Wilso n	Bywater		A billion dollars is a lot of money, especially in Louisiana, where we could use those badly needed funds to rebuild our eroding coast. Residents of the Lower Ninth Ward and Bywater want Congress to defund the lock expansion project in the Lower Ninth Ward to save our lives and community.





ID	Comment Date	First Name	Last Name	Neighborhood	What improvements are most important to you?	Comment
V4	12/12/2023	Dan	Lang	Holy Cross	Noise Reduction, Quality-of-Life Improvements, Cultural Resources Documentation	Stop the Locks! This is a residential neighborhood that will be inaccessible and unlivable if 10-15 years of industrial construction occur. It will only enrich Donald Trump's billionaire buddy Boysie Bollinger and it will not benefit New Orleans or its residents. Save the Ninth Ward as a place where people live!
V5	12/12/2023	Alexis	Erkert	Holy Cross	Noise Reduction, Quality-of-Life Improvements, Economic Opportunities, Transportation and Traffic Improvements, Cultural Resources Documentation	As a homeowner in and resident of Holy Cross, I am vehemently opposed to the replacement of the lock at the holy cross bridge. Taking into account all of the above factors related to our quality of life (noise, ease of transportation, access to economic opportunities, preservation of cultural resources, etc), this waste of taxpayer dollars will be hazardous to our community's health, put homeowners at risk of increased flooding, disrupt traffic and access to local businesses, and will diminish our property values during prolonged construction. If the Corps is actually taking community input into account, it will not proceed with this project.
V6	12/12/2023	Micha el	Thear d	Lower Ninth Ward, Holy Cross, St. Claude	Noise Reduction, Quality-of-Life Improvements, Economic Opportunities, Transportation and Traffic Improvements, Cultural Resources Documentation	Police Presence / Neighborhood Security; Supermarket; Urgent Care Center; Staffed Study Groups; Counseling services; Mentorship relationship programs similar to Big Brothers/Sisters, Four-H; Vocational School





ID	Comment Date	First Name	Last Name	Neighborhood	What improvements are most important to you?	Comment
V7	12/13/2023	Leah	Henn essy	Bywater	Noise Reduction, Quality-of-Life Improvements, Economic Opportunities, Transportation and Traffic Improvements	How can the Music Box Village located adjacent to this project survive and thrive during this expansion? We need to be considered in quality of life projects that could benefit residents and keep bringing people to the area to the benefit of local business. This project stands to take some of our space and hinder our business which is heavily impacted by noise and construction.
V8	12/13/2023	Leah	Henn essy	Bywater	Noise Reduction, Quality-of-Life Improvements, Economic Opportunities	Please advise as to whether Music Box Village and our new offices are considered subject to impact. 4557 N Rampart St
V 9	12/13/2023	Leah	Henn essy	Bywater	Noise Reduction, Quality-of-Life Improvements, Economic Opportunities	How could an impacted business like Music Box Village at 4557 N Rampart benefit from this kind of work. Could our business be supported to launch new internships and programming for youth and to develop parts of our property with green space? Other than noise, which will be intense, how will our property be affected?
V1 0	12/13/2023	Leah	Henn essy	Bywater	Noise Reduction, Quality-of-Life Improvements, Economic Opportunities	Fund job skills training at Music Box Village in welding, engineering and design, carpentry. An infusion of funds could turn our warehouse into a maker space providing a wealth of education opportunities. Supoirt the site financially so that it can be open for respite and play on weekends.





ID	Comment Date	First Name	Last Name	Neighborhood	What improvements are most important to you?	Comment
V7 1	12/13/2023	Colin	Myer s	Bywater	Noise Reduction, Quality-of-Life Improvements	The biggest problem with this project is that it makes us more vulnerable to damage from hurricanes. Did we learn nothing from MRGO during Katrina? The second biggest problem is that this will benefit a small number of transportation companies at the expense of those who live in the area. Traffic will be worse, noise will be worse, commuting across the St Claude bridge will be worse than it already is. The next biggest problem is that it is a waste of resources. The timeframe to break even on this project is far too long. And 13 years is much too long for anyone to endure for any construction project. Moreover, nothing in this city is ever completed on schedule, and this will turn out to be a giant waste of money all involved, one that makes everyone's lives worse. The city needs to focus on the one thing people need and are asking for across the board, which is affordable housing.



I have so many concerns about this proposed lock expansion project, but I'll start with the ones that effect me personally the most. I live on Jourdan ave, next to the canal, in a house I spent years building myself. I would never want to leave the little paradise I've made for myself here in this neighborhood I love, but I refuse to live in a massive construction zone for decades of my life. It's not just the noise and vibration, it's also the heavy traffic that would undoubtedly be added to my street, and the general look and feel of the neighborhood. I walk my dog every morning on the levee, like lots of my neighbors. Lots of people fish on the banks of the canal on both sides of the existing lock, and these quiet peaceful spaces to catch fish or go on a walk are going to be turned into as close to the opposite as I could imagine.

I imagine if the project gets approved for funding I'll want to sell my house, but what will it be worth? The property and everything I've built on it is everything I own; will the Army Corps compensate me for the loss in value? For the lost time? My house is relatively modest in size, but I've poured my heart into every little detail, countless hours to make my house really mine. Of course I think it's only fair that if the project goes forward homeowners are compensated for their losses, but even if that check is written, and I won't be holding my breath, there are so many things that would be impossible to put a dollar value on.

The fact that the neighborhoods that are slated to be destroyed by this project are the same neighborhoods that were already destroyed as a direct result of another poorly planned army corps project, the MRGO canal, makes it even worse. This neighborhood has fought an uphill battle since Katrina, and it feels like it is finally making some real progress. There are lots of things we're excited to keep fighting for, like the extension of the streetcar line down st. Claude all the way to Arabi, which is in the city's master plan. But if this project is approved our tenuous progress will undoubtedly be all lost, and forget about the streetcar, since the proposed new bridge doesn't allow for it.

I will likely move, as will many others, but many others will have no choice but to stay. We all know construction projects always take longer than expected in general, but here in New Orleans that difference between estimates and reality is almost comical if it wasn't so tragic. Think about how long the Florida ave drainage project has been going on, or how long it took to repaint the Claiborne bridge 10ish years ago. Hell, they've had one lane of the bridge closed for what feels like 6 months now and there has been literally no work completed. This means given the 13 year estimate we have no idea how long this project will take, but it is completely reasonable that it could last for an entire

Noise Reduction, Quality-of-Life Improvements, **Transportation** and Traffic Improvements

٧1 2

12/15/2023 | James | Stram

Ward

Lower Ninth

generation or longer.

The impacts described so far are assuming everything goes according to plan. The risks a project like this poses if things go wrong are hard to even imagine, except for the people that were here when the MRGO brought Katrina's floodwaters into our streets and homes, for those people it is unfortunately not hard to imagine at all. The deconstruction of the existing lock is especially concerning to me, due to the scale of the structure, it's integration into flood control systems, and the fact that there isn't a wealth of knowledge from similar projects to inform the engineers tasked with this monumental project. Even the theoretically simpler task of extending the river levees into the neighborhood still poses a risk just due to the critical nature of those structures.

The environmental impacts are also troubling, and bring up similar concerns about environmental justice. The sheer scale of contaminated material which will need to be dredged makes any kind of testing inherently difficult, and unreliable. The impact of hurricanes during construction is extremely hard to plan for, but is a very real possibility. The area of wetlands between Claiborne and Florida, while not an old growth Cypress swamp are still very valuable habitat which will be destroyed, and deserves careful evaluation for the presence of any endangered species.

These local impacts, and the related issues of justice, should be factored into the cost side of the cost benefit analysis. Equally, on the benefit side of the equation, who actually stands to benefit must be properly and independently studied, because if the calculated "return on investment," which isn't all that high to begin with, isn't actually going to enrich the American people, but rather a few key players in a specific industry, then the project can no longer be justified. Since it's the math that is really going to make the biggest impact in the fate of the project, I think it's critical that unbiased independent entities are brought in to analyze the economics, and other data. As someone who walks along the canal every day, the numbers that have been presented as fact regarding average wait times for barges, and other important information, seem to be based in a completely different reality.

Finally, as emerging technology like AI continue to disrupt the status quo of many industries I think it's critical to think about what changes might be coming to the way the industrial canal is used in the next 30 - 100 years. I think it's entirely possible that by the time the project is finished, or maybe sometime shortly after there could be changes that are hard to imagine today; perhaps self propelled and self piloting barges controlled by a centralized system, making the need for tugs pushing large numbers of barges

		together much less common.



ID	Comment Date	First Name	Last Name	Neighborhood	What improvements are most important to you?	Comment
V1	42/40/2022			Lower Ninth Ward, Holy	Economic	Job Skills Training: My NOLA-based company evaluates the outcomes of over 100 job training programs throughout the city region. I'd like to caution you against reinventing the wheel and expending resources on low feasibility, low desirability, and low viability avenues of job training that so often capture the enthusiasm of donors. It is my opinion that your best avenue for providing job skills training would be to partner with New Orleans Career Center to form a satellite training credential out of the Sanchez Community Center, for a number of reasons. Regardless, it would be a pleasure to help advise in your job skills training approach as I have spent the last 5 years measuring and evaluating their quality and partner with GNO Inc's CareerGuide.
3	12/18/2023	Leah	Lykins	Cross	Opportunities	



ID	Comment Date	First Name	Last Name	Neighborhood	What improvements are most important to you?	Comment
						Quality of Life Improvements Recommendation to Establish a Commercial Corridor Program. Please me and my neighbors gain the commercial establishments we so deserve. While the ACE project has unprecedented potential, it raises concerns about our neighborhoods' long-term integration with the city and their attractiveness as places to
						live and invest. As you can see, this perception is already harming our neighborhoods. Without significant efforts to build vibrant commercial corridors in the Lower Ninth Ward and Holy Cross, the project risks solidifying a sense of isolation and undermining the potential of these neighborhoods for decades.
						ACE should set aside \$5 Million or more for the sole purpose of distributing grants to advance 2 commercial corridors in accordance with the following thesis: "Grants are made to prospective or existing local business owners of establishments that meet unmet commercial needs of the Holy Cross and Lower Ninth Ward neighborhoods." Needs that are already met that would not qualify are convenience stores, gas stations, community gardens, and green spaces. We have more of these than necessary. Our neighborhoods unmet needs are: restaurants, coffee shops, bars, grocery stores, and healthcare facilities. Of these types of establishments, we have virtually none.
						To distribute these funds, I suggest a board formed by vetted neighborhood volunteers with experience in business development and representatives from Lowernine.org and Holy Cross Neighborhood Association. An ambitious and attainable goal would be to contribute to 1 or 2 new commercial establishments per year. Imagine the opportunity. Investing \$5 million is minimally significant and its potential return is unparalleled. Compared to other projects of similar cost, this initiative offers a unique opportunity to deliver lasting economic benefits, enhance neighborhood perception, and directly improve residents' quality of life in months, not decades.
V1 4	12/18/2023	Leah	Lykins	Lower Ninth Ward, Holy Cross	Quality-of-Life Improvements	I offer two quotes from experts on quality of life to bolster my request! Jane Jacobs, urban theorist, writer, and activist who revolutionized our understanding of cities, said: "A city is most alive and well-balanced when it provides all of its own needs in close proximity to where people live." Charles Montgomery, an urbanist known for his





ID	Comment Date	First Name	Last Name	Neighborhood	What improvements are most important to you?	Comment
						insightful writing on cities, happiness, and social connection said: "The small change of walking to the store instead of driving, for example, brings with it a cascade of benefits: health, social connection, environmental sustainability, and even economic vitality." Indeed, the clinking of groceries in a reusable bag, the friendly chat with the barista, the shared sidewalk dance with a neighbor – these everyday errands are the threads that weave a vibrant tapestry of community, essential for a high quality of life and they are most at risk in the neighborhoods downriver of your decades long canal project. Thank you for considering my response. Please may we discuss this line of thinking together? For example, I would greatly appreciate an opportunity to help establish the thesis behind the distribution of grant funds to ensure awards are highly desirable endeavors. With a background in human-centered design thinking and entrepreneurship and as a local resident for 13 years, it would be a delight to help in any way I can, including gathering local support and conducting discovery research.
V1 5	12/18/2023	Leah	Lykins	Lower Ninth Ward, Holy Cross	Noise Reduction	Please will you provide more information about vibration damage and how the transportation of supplies will or will not harm residential structures? I was very concerned about that upon entering the community meeting, but did hear that most materials will NOT be entering the project from the east (I live in Holy Cross). I'd greatly appreciate solid details on what types of damage we should or should not expect to the foundations of our homes, as my house already shakes when a truck drives by on Fats Domino Ave. Thank you for reading.





ID	Comment Date	First Name	Last Name	Neighborhood	What improvements are most important to you?	Comment
V1 6	12/18/2023	Leah	Lykins	Lower Ninth Ward, Holy Cross		Please do not build community gardens and green spaces in lieu of other suggested improvements. We actually have more green space than any other part of the city and the community gardens we do have are plentiful, unloved, and poorly managed. They simply are not an unmet need within our community.
V1 7	12/18/2023	Leah	Lykins	Lower Ninth Ward, Holy Cross	Transportation and Traffic Improvements	The temporary St Claude Bridge and replacement St Claude Bridge could be a huge opportunity for us. The current bridge is unwelcoming and dangerous for pedestrians and bicyclists. I would be so delighted to see a new bridge built with the goal of increasing pedestrian and bike traffic between the two sides of the canal. Truly, creating greater connectivity with the other side of the city will one of the most economically advantageous parts of the project. There would be positive effects like more commercialization of st claude ave. I would recommend collaborating with the folks at bikeasynola during the design phase of both bridges, so that you make bake some local support into those projects.



ID	Comment Date	First Name	Last Name	Neighborhood	What improvements are most important to you?	Comment
						Please allocate \$1 Million specifically to the beautification of St. Claude Avenue. The Lower Ninth Ward and Holy Cross are neighborhoods that have survived one of the largest and deadliest engineering disasters in history, the failure of the levees. I recommend the ACE acknowledges the resilience of this area by elevating what has made them so very special.
						Here are some examples of cost efficient ways to dramatically improve the appearance of St. Claude Avenue and environs, which are the areas with the most potential for a thriving commercial corridor:
						1) Historical markers. There are many areas in the neighborhood that warrant a historical marker sign such as the steamboat houses, the former site of the largest slave plantation in all of New Orleans, the old streetcar line, and the street of music legend Fats Domino. I would recommend 5 to 10 historical markers to place within the Holy Cross and Lower Ninth Ward neighborhoods. 2) Street pole banners. Street pole banners can quickly add to the beautification of a neighborhood. Already, electrical boxes are wonderfully painted along parts of St Claude Ave throughout Marigny, Bywater, and Holy Cross. The artists behind these electrical box designs would be great sources of street pole banner designs! 3) A Katrina Memorial Sculpture walk. Place 10 sculptures within the lower 9 and holy
						cross neighborhoods and connect them by a recommended walking route. 4) A collaboration with Ninth Ward artist Brandan Bmike Odums. You can find some of Bmike's amazing murals throughout the Bywater neighborhood, especially along Press St. They are truly remarkable and highly respected throughout the city. 5 Murals in collaboration with Bmike on St. Claude Ave could transform an area of blight into an area of cherished beauty. He works with local students as well. It's possible some collaboration with the students of MLK Jr High School on Claiborne Ave could work.
V1 8	12/18/2023	Leah	Lykins	Holy Cross	Quality-of-Life Improvements, Cultural Resources Documentation	Please can we discuss this line of thinking further? There are other folks in town with some previous experience in beautifying through murals that you may be interested in connect with too. Thank you so much for reading. I am excited about the potential of the Lock Replacement Project for neighborhoods east of the canal.





ID	Comment Date	First Name	Last Name	Neighborhood	What improvements are most important to you?	Comment
V1 9	12/20/2023	Peter	Cook	Holy Cross	Quality-of-Life Improvements, Economic Opportunities	Please do not waste your time and taxpayers' money replacing the IHNC lock. I say this because it isn't worth the effort. The economic benefits promised more than a century ago by the original boosters of the Industrial Canal never materialized. It never became a major conduit of shipping traffic. It didn't spur the growth of major industries along its banks. Instead, the Industrial Canal has had an enormously detrimental impact in many respects. It further isolated the Lower Ninth Ward from the rest of New Orleans; it contributed to the destruction of the city's precious wetlands (see: Bayou Bienvenue); and, along with the equally ill-advised and economically-disappointing MR-GO, it funneled a massive storm surge right into the middle of the city that devastated the Lower Ninth Ward and killed hundreds of our fellow citizens. In a perfect world, the Industrial Canal would be filled-in to create a large public park stretching from the river to the lake. Yet now comes the US Army Corps of Engineers seeking to win over residents to its newest plan to replace the INHC locks? No thank you. Unlike other opponents, I have no doubt you can replace the locks safely with minimal environmental damage. I am not worried that the floodwalls and levees that the Corps would build for this project will somehow fail. No, I oppose the lock replacement project because it is impossible to justify the project's \$1.2 billion price tag and the massive inconveniences it will create for those of us who live in the Lower Ninth Ward and St. Bernard Parish. The Industrial Canal just isn't a vital economic artery. I know that barges currently stack up and wait for 12 to 18 hours to pass through the current locks. However, those costs - both in time and money - were long ago factored into the business models of the companies along the canal that depend on those shipments. Otherwise, the INHC sees very little traffic. I know the Corps says the lack of traffic is due to the canal's outdated and inadequate locks, but that's just circular reaso





IC) Cor Dat	omment ate	First Name	Last Name	Neighborhood	What improvements are most important to you?	Comment
V		12/21/2023	jonat han	harris on		Noise Reduction, Economic Opportunities, r	THE IHNC LOCK REPLACEMENT PROJECT: A LEAKY PROPOSITION BUILDING A BIGGER LOCK: THE LAST REMAINS OF MR-GO The US Army Corps of Engineers has revived an archaic \$1.4 billion plan to demolish and replace the lock in New Orleans' Inner Harbor Navigation Canal (IHNC), known as the Industrial Canal. The Corps began pushing for a larger lock in the 1950s as part of the Mississippi River Gulf Outlet (MR-GO) project, when shipping interests envisioned the river harbor becoming a global maritime hub. Replacing the lock to promote deep-water transit was authorized during this mid-20th century "seaway era", along with the construction of MR-GO and the Gulf Intracoastal Waterway. MR-GO was an economic failure and environmental disaster from the start, ultimately causing the catastrophic flooding of New Orleans and St. Bernard Parish during Hurricane Katrina. MR-GO funneled storm surge into the canal, where the levees broke, inundating the Lower Ninth Ward with ten to 15 feet of water. The Corp's flawed design, neglect of geologic considerations, persistent pattern of "cost savings" at the expense of safety, and overly optimistic engineering assessments were found to have led to the levees' collapse and devastation of the neighborhood. The Corps has continued to advocate for a larger, shallow-draft lock on behalf of the barge industry, though use of the canal, and overall reliance on the inland waterways, have been in long-term decline. Building funds have never been Congressionally appropriated and the project has been widely opposed by the community and environmental and social justice groups. Decades of independent analysis have contested its rationale and it has been halted three times in US District Court. If this massive project moves ahead, it will bring more than a decade of heavy construction into four residential neighborhoods, dismantle levees and floodwalls, excavate the canal and unearth toxic sediment from its floor, destroy the historic St. Claude bridge and replace it with one roughly six times higher, and al





ID	Comment Date	First Name	Last Name	Neighborhood	What improvements are most important to you?	Comment
						actual use of the lock and exaggerate the impact of delays due to capacity. More importantly, the Corps' justification doesn't account for: • The distribution of economic benefits, costs, and risks among stakeholders inside and outside of New Orleans including industry and public interests • Consideration of alternatives to lock replacement other than a baseline "do nothing" approach. Significant factors affecting future market dynamics in the freight industry and major cargo sectors. The growing impact of climate change on the navigability of waterways. • The project's short- and long-term harms to public health and safety, housing and neighborhood redevelopment, racial equity and justice, and the environmental and economic and environmental revitalization of New Orleans and southeast Louisiana. MIRED IN MR-GO OR CHARTING A NEW COURSE? The plan to expand the IHNC lock is an obsolete political relic. It's the last vestige of the misguided MR-GO era and the costliest civil engineering mistake in US history. This mistake has wasted millions of public dollars, increased the region's poverty and inequality, and ravaged our coast. Experts agree that 21st-century water management will hinge not on behemoth civil works but on ecosystem restoration and adaptation for a changing climate. That shift means reshaping our water-based industries and economies as well as our landscapes. The nation is looking to Louisiana as we pioneer this complex and challenging work: o Do we restore and protect our natural assets or sacrifice them to costly hydroengineering projects with unproven benefits and enormous public risks? o Do we boost profits for a few companies while wreaking havoc on vulnerable neighborhoods and choking off opportunities for residents? o Do we open another grisly chapter of the MR-GO story, or do we close the book on this backward boondoggle once and for all? THIS PROJECT MUST BE STOPPED. WE MUST ACT NOW. The Corps is currently repackaging the project, hoping to remove the current legal injunction and sec A dra



ID	Comment Date	First Name	Last Name	Neighborhood	What improvements are most important to you?	Comment
						that lifts many more boats than this relic of a reckless past. Jonathan Harrison, Resident and homeowner, Holy Cross Neighborhood



ID	Comment Date	First Name	Last Name	Neighborhood	What improvements are most important to you?	Comment
E1	12/18/2023	John	Andre		1. Silent	
			WS		railroad	
					crossings at	
					Poland Ave	
					2. Royal St.	
					Lessers St. and	
					Chartres	
					3. St in Bywater	



1. Blight removal in commerically zoned areas 2. Local businesses in commercially zoned areas 3. Ferry between Holy Cross and Bywater

> Since Katrina, St. Claude Ave has in a serious state of blight, even when people, like Sankofa? try to develop they get stopped by permit issues. Property owners along St. Claude leave old buildings to rot and don't take care of upkeep or development laws should be enforced to stop the blight. Also, along St. Maurice Ave, there are buildings such as a corner store, a deconsecrated church, and the old Martin Luther King School that are being hoarded by Blake? Jones - in a state of lifelessness, myself and others have tried to rent the old corner store, which he claims he will "build to suit" but then he asks for a year's rent in advance before he will put electric wiring, walls and plumbing. The last I heard, someone was taking it then he decided that construction materials had become too expensive. This has been going on for over a decade. Meanwhile, our neighborhood - one of the most traditional in New Orleans continues to lack life! No cafes, restaurants, food. The St. Maurice corridor could breathe life into Holy Cross. It is away from the construction, too. To further breathe life into Holy Cross, I suggest a ferry boat between Bywater or Marigny and Holy Cross. This could make it a destination and ease traffic issues during consutrction, instrad of focusing on the aspects of the lock that are detrimental to our neighborhood, these suggestions would put a focus on the future of Holy Cross.

Tamal E2 12/13/2023 Harris

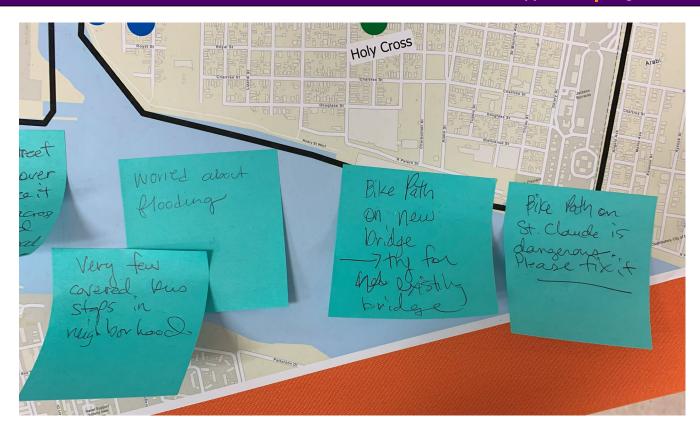


December 11, 2023

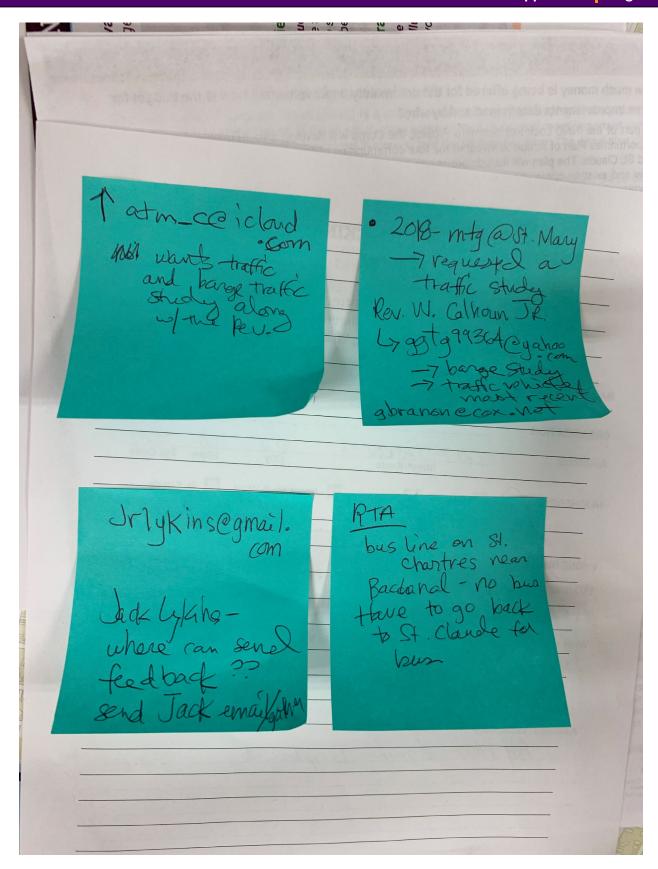
Transportation





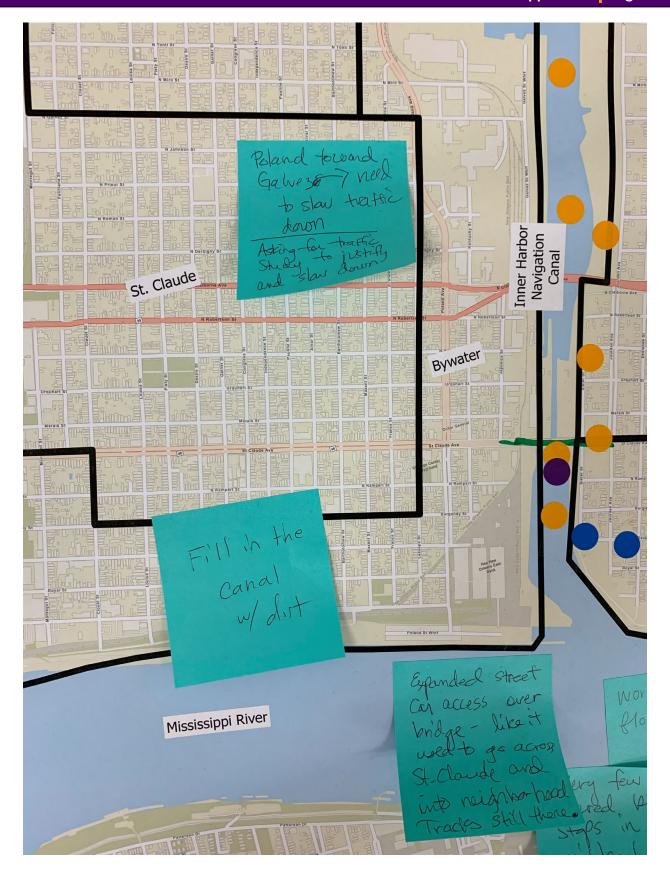










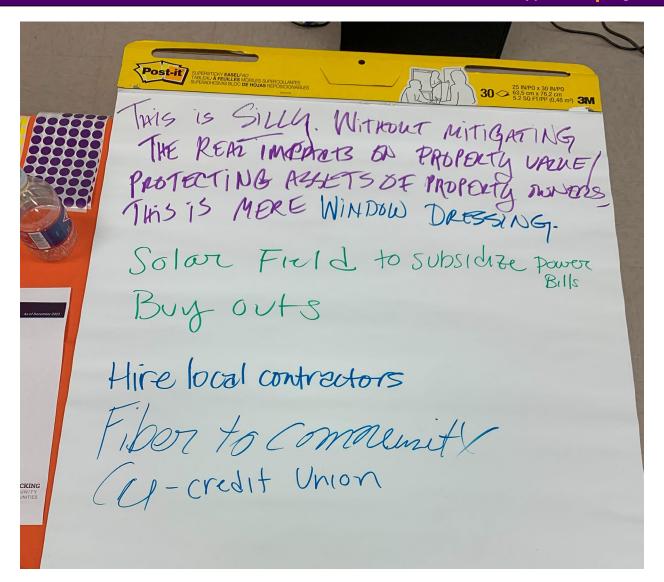




Quality of Life



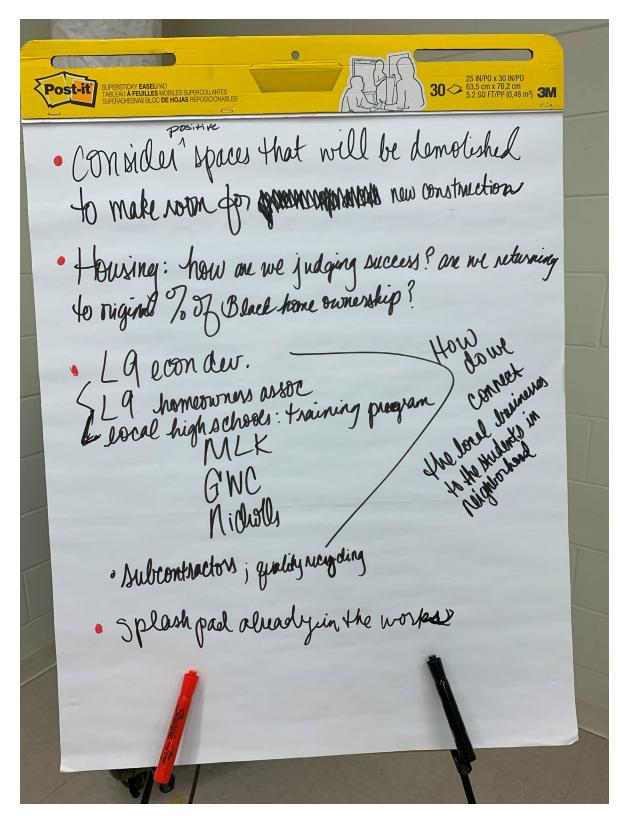






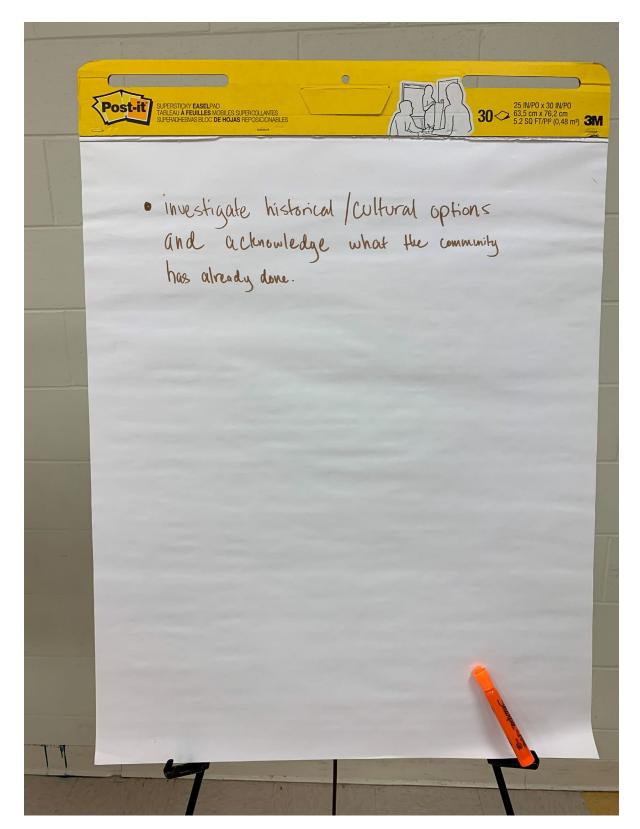
have - Community gardens - New park wysplash pad - plantings we have - Climate chands We already have or are working or all of these things. Close the the bridge & never open again !!! the reighborhood I Provide grants/ seed money for almody has commity gardens. It does not have commercial establishments so - restaurants we can have needs realthcare met within the Lufex neighborhood. - grocury stores " third spaces" within walking distance.

Economic Opportunity



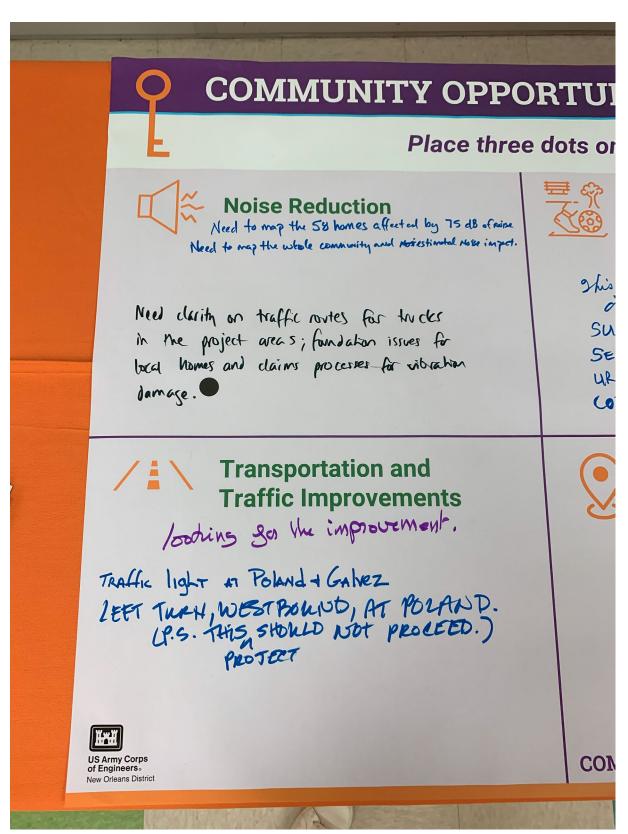


Cultural Resources



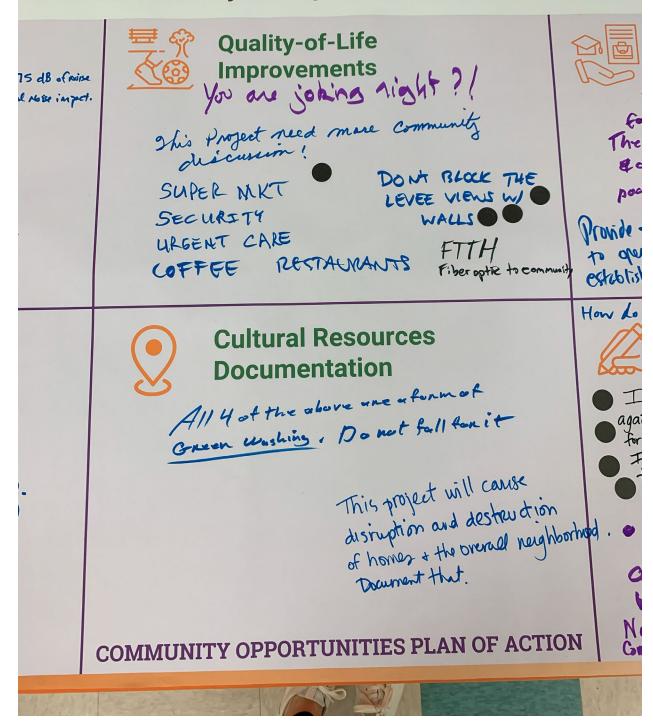


Priorities

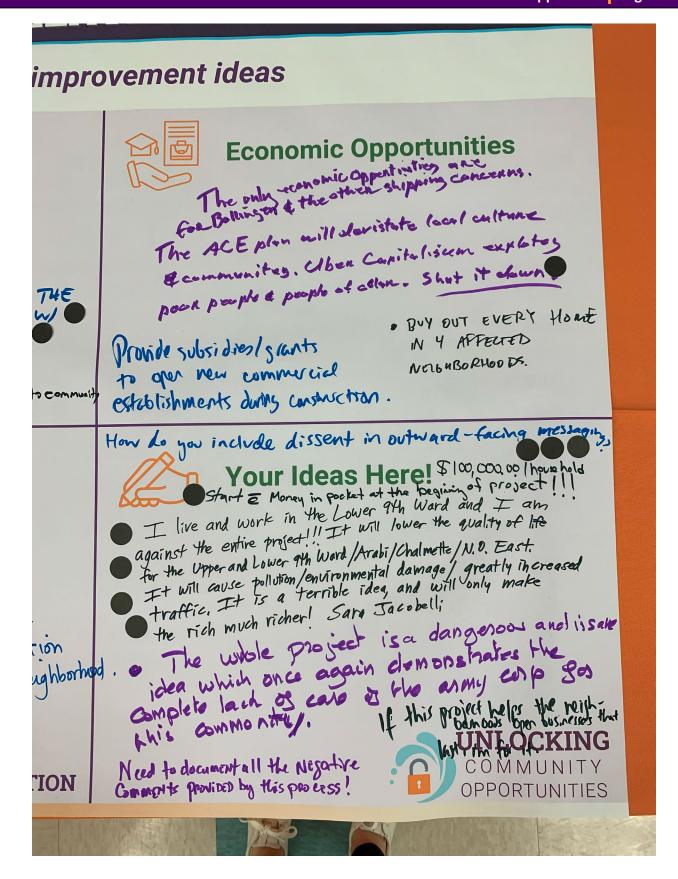


OPPORTUNITY PRIORITIZATION

ice three dots on your top community improvement



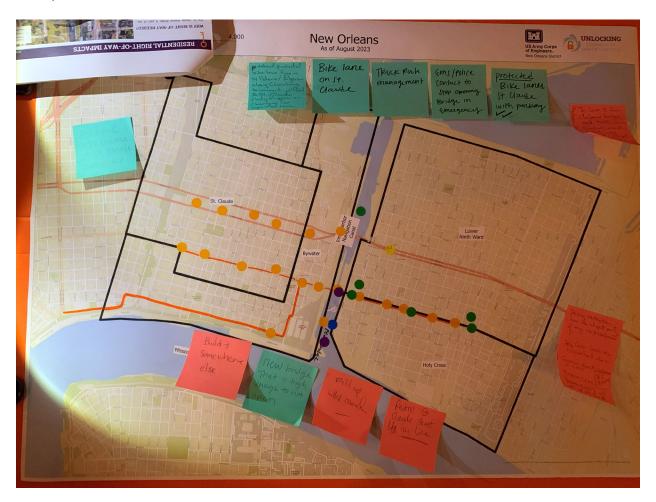






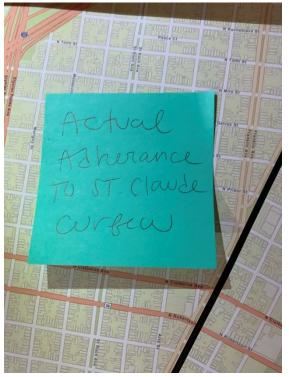
December 12, 2023

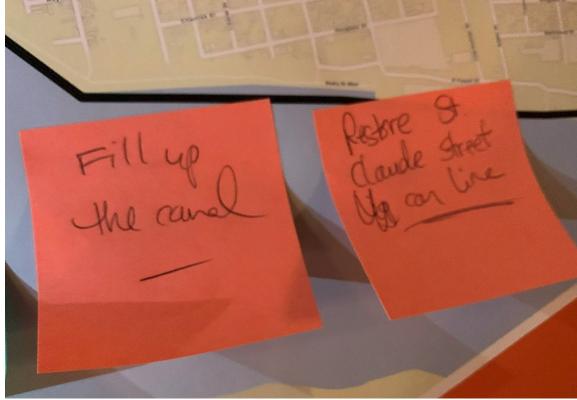
Transportation



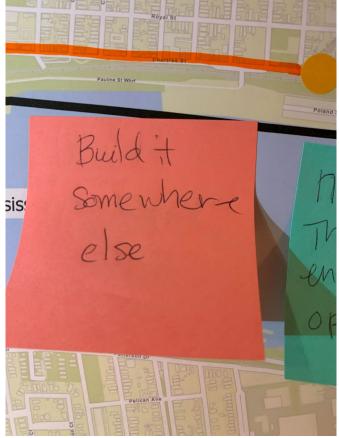




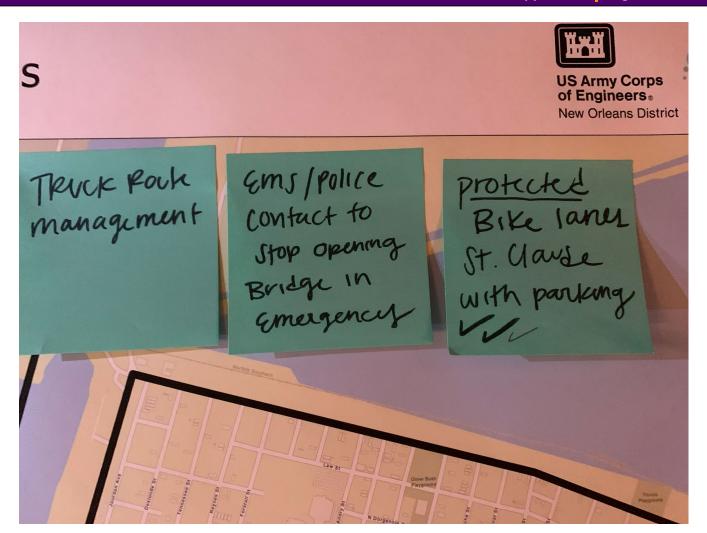


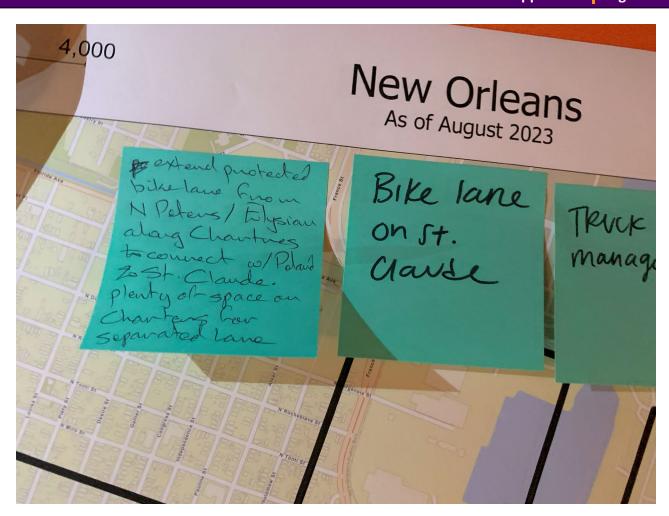












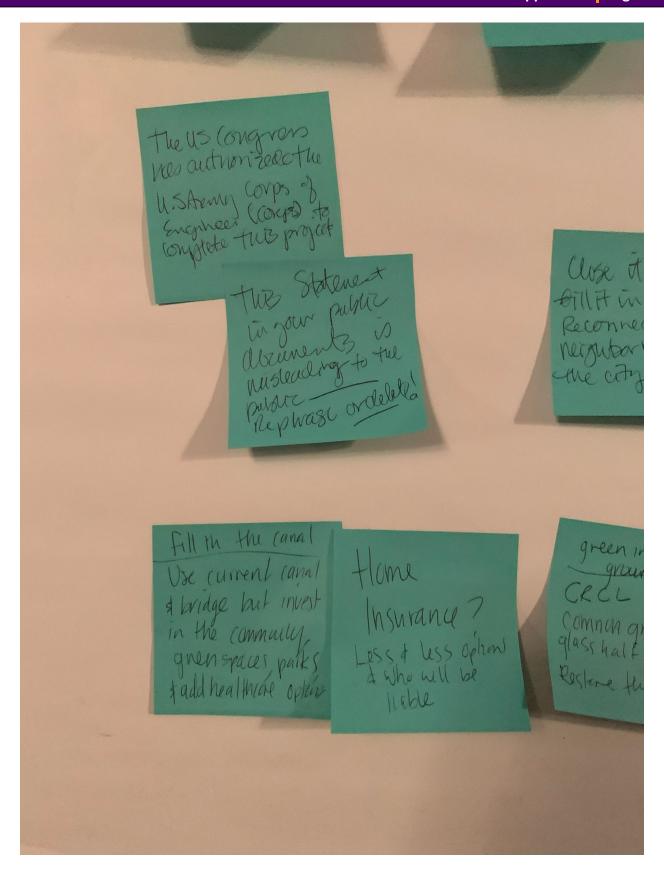




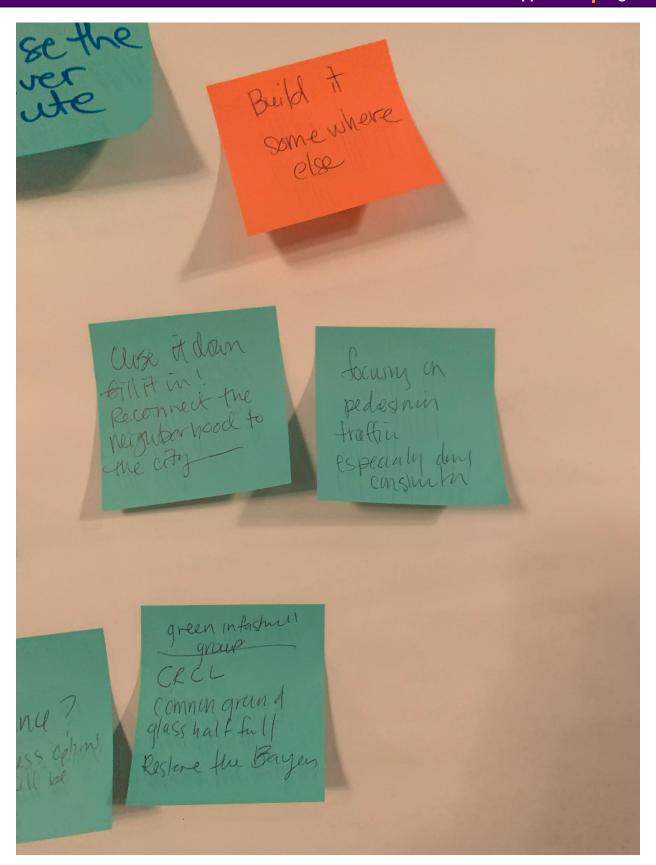
Quality of Life





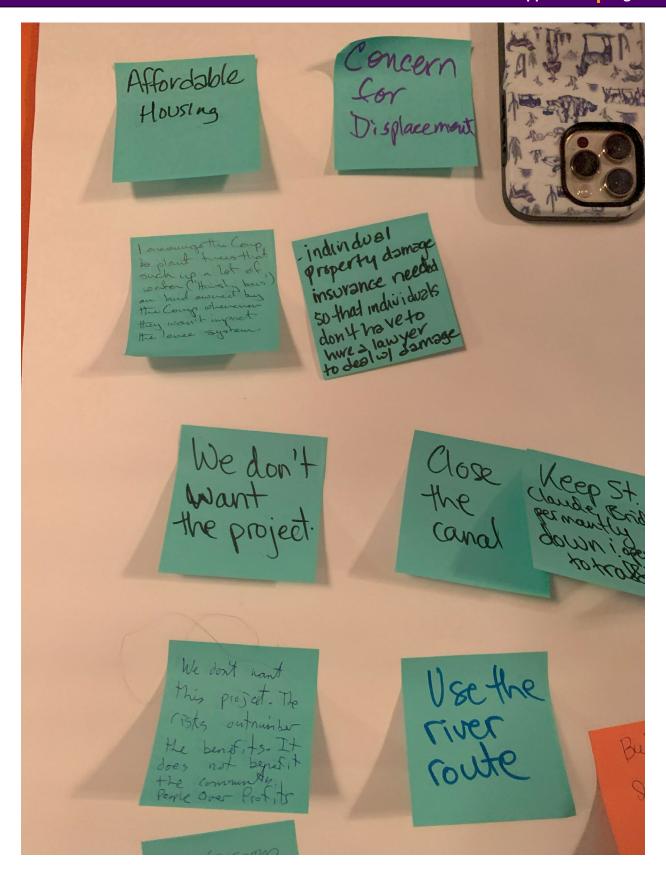




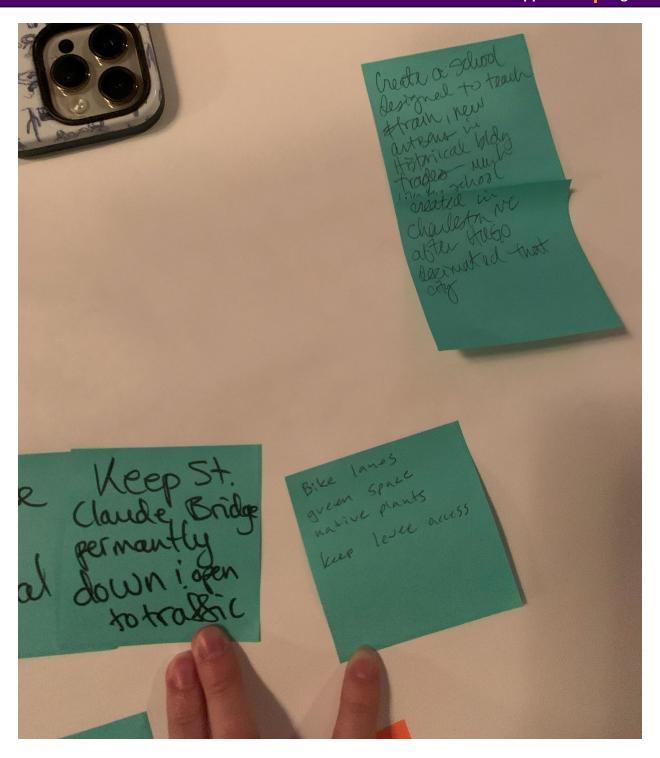






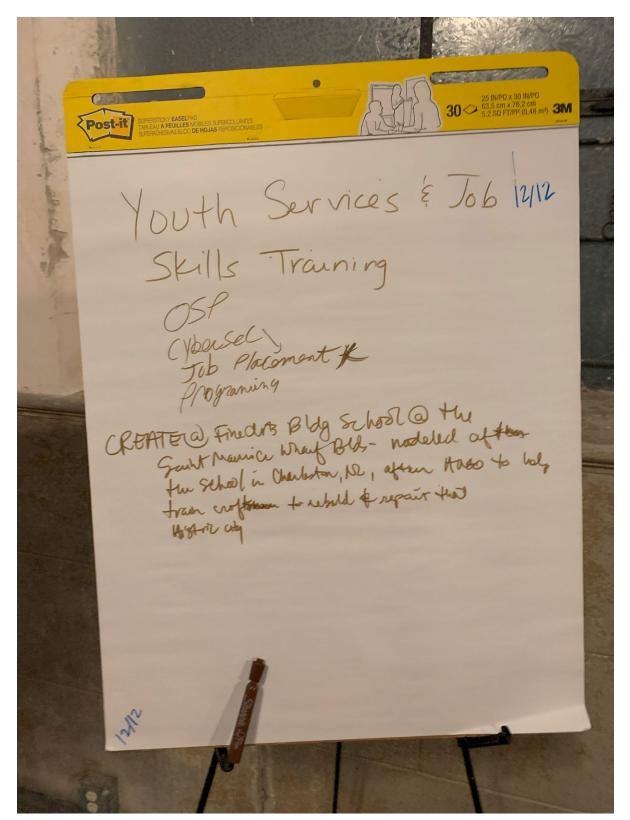






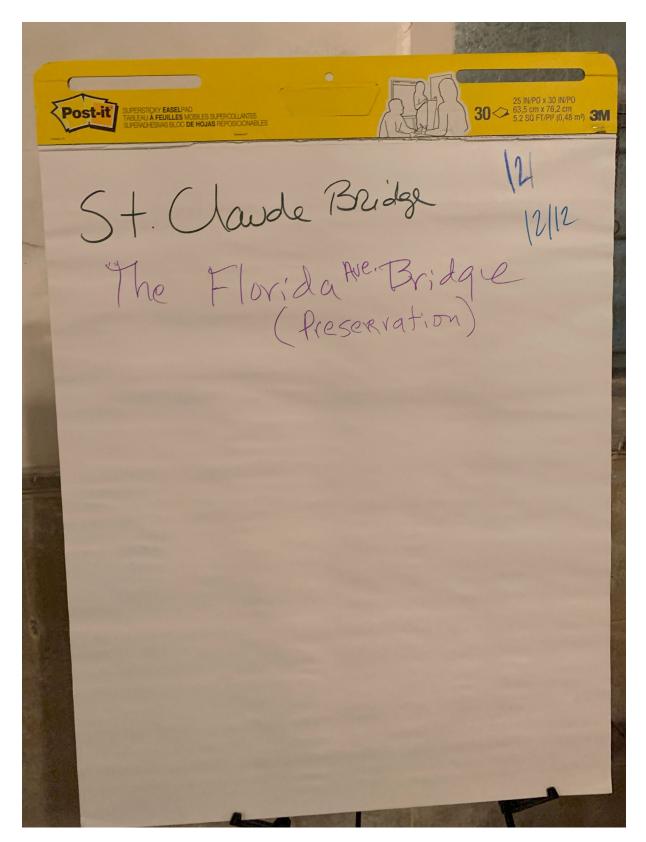


Economic Opportunity



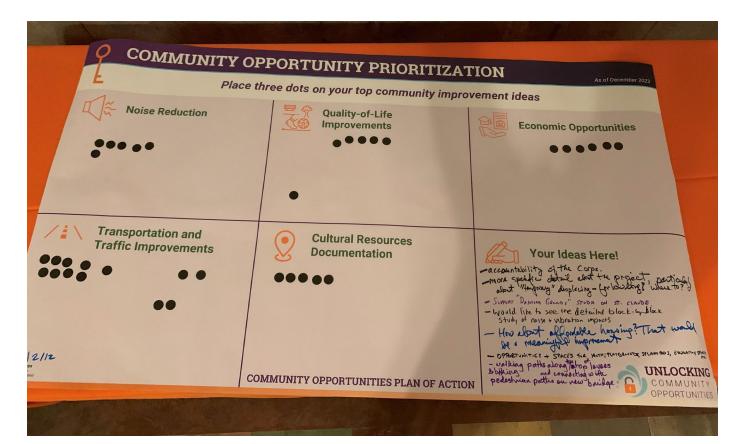


Cultural Resources

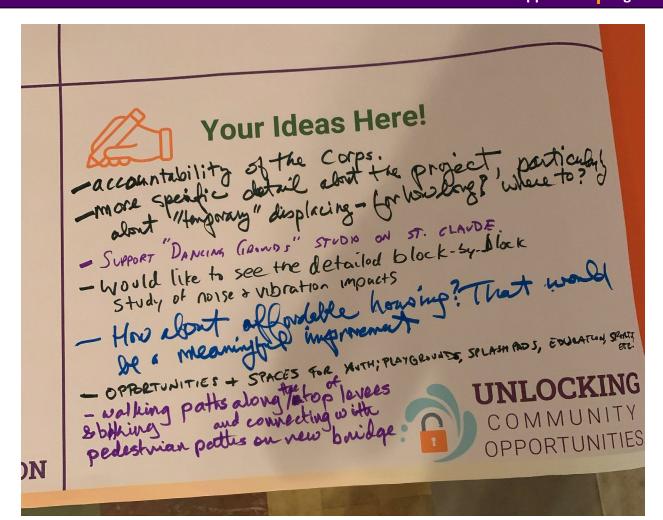




Priorities



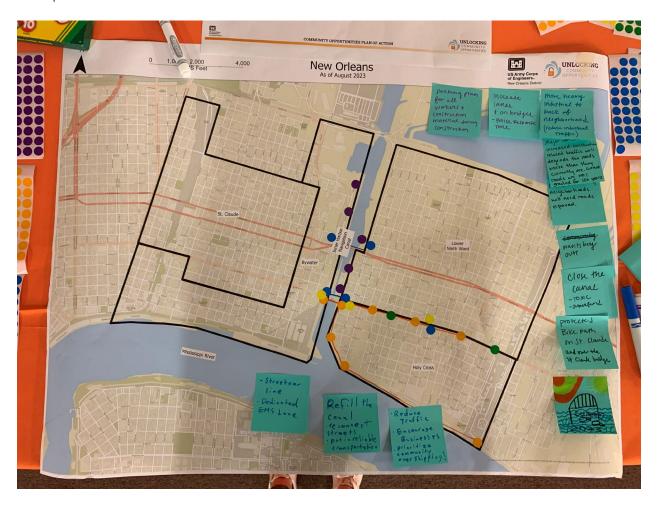




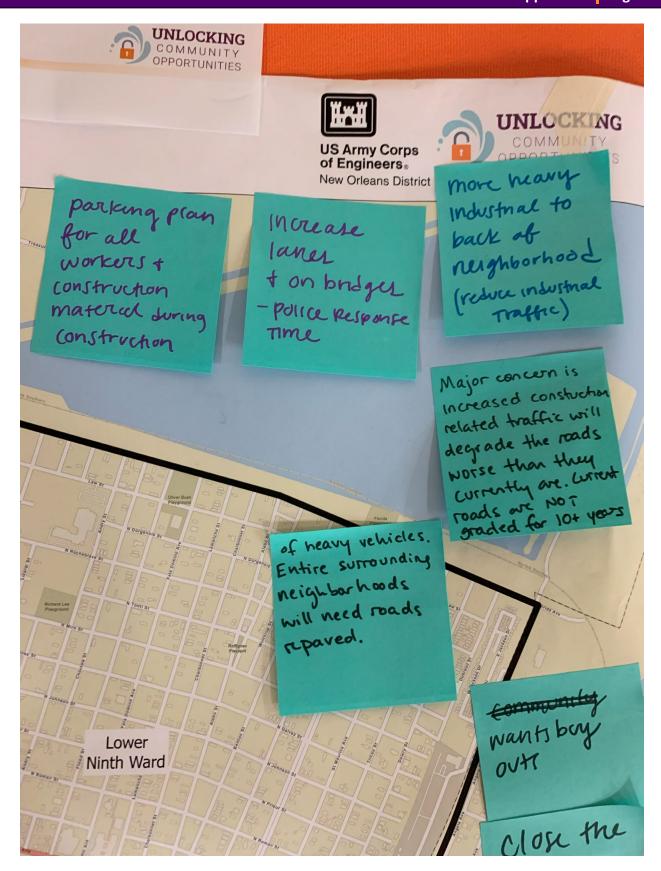


December 13, 2023

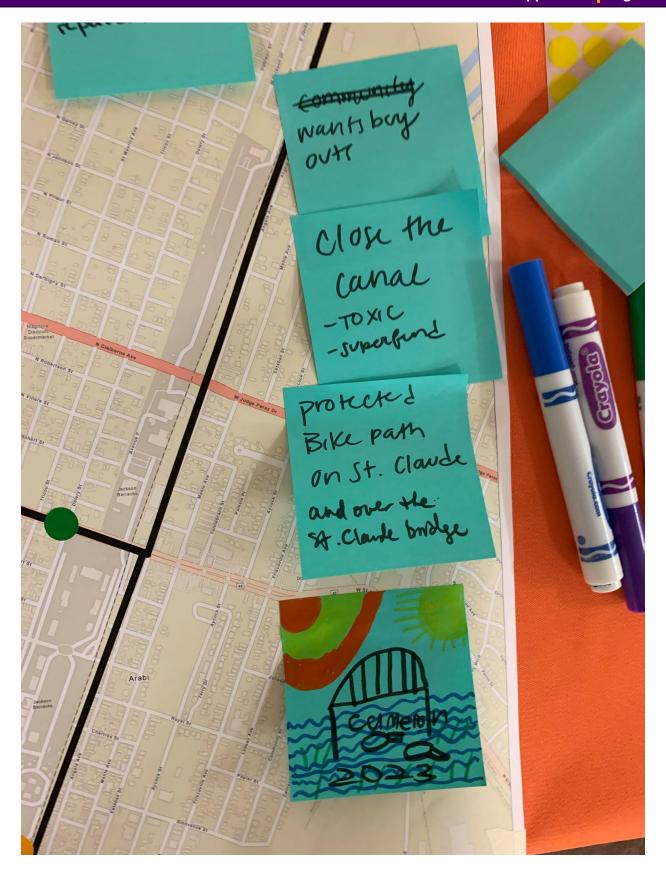
Transportation



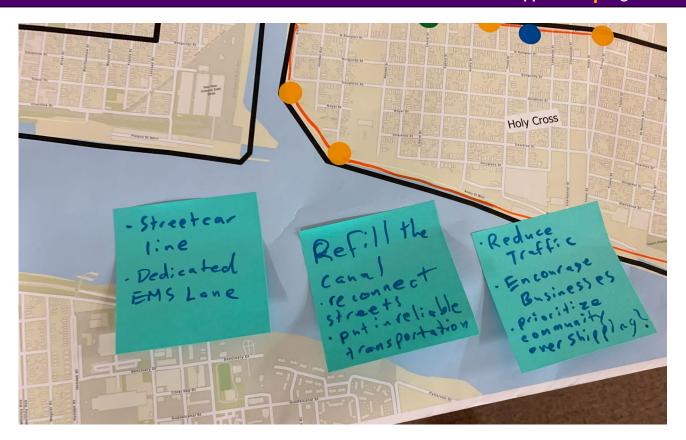










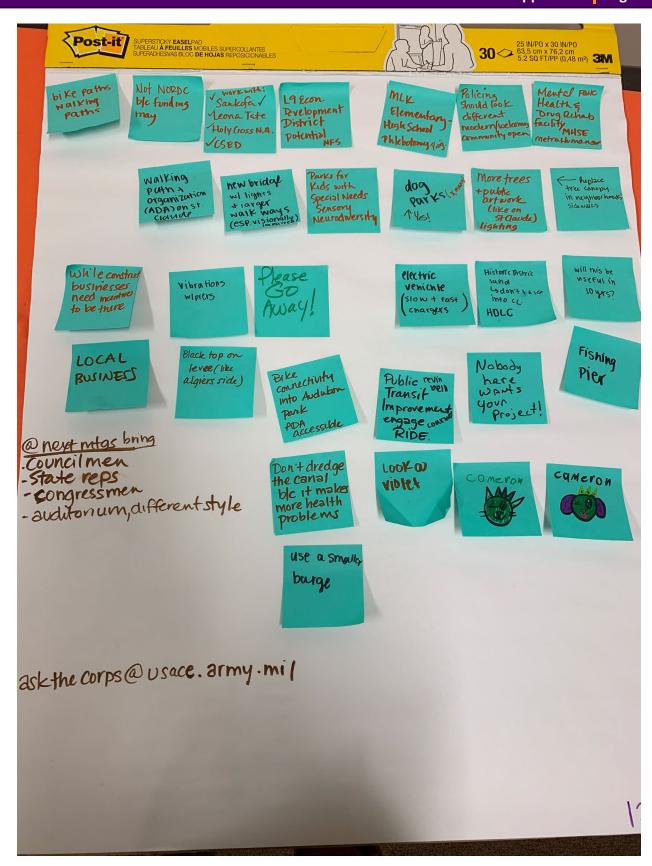




Quality of Life

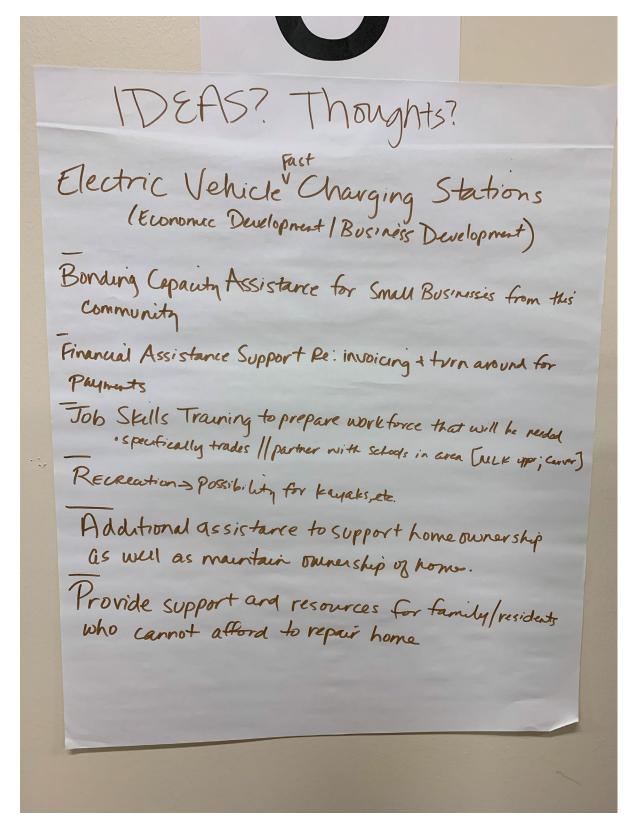




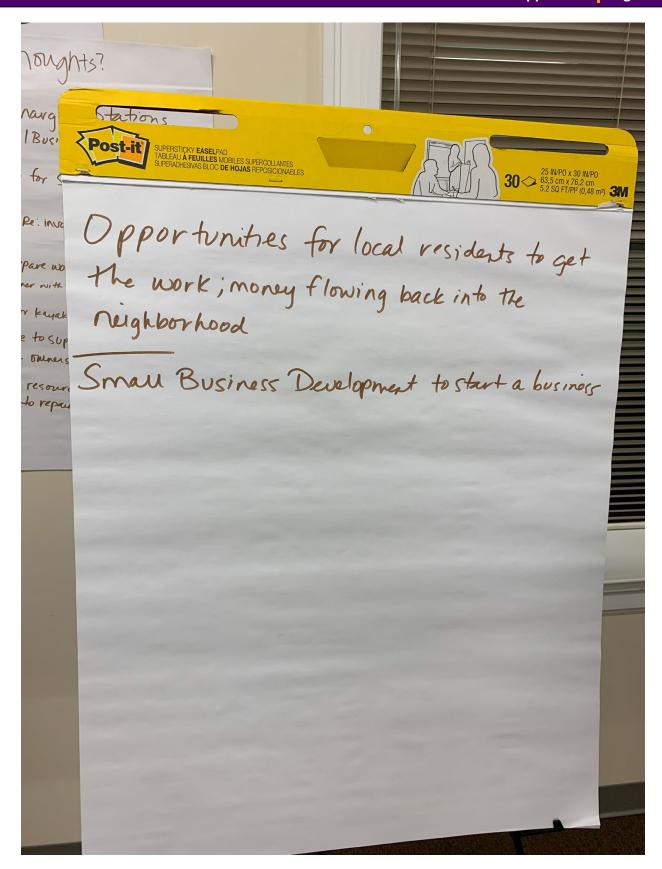




Economic Opportunity

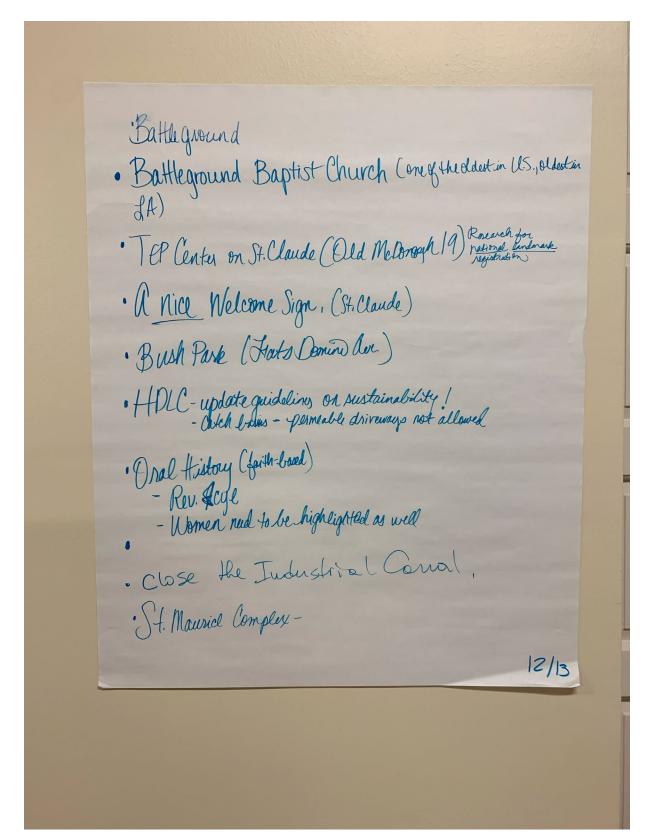




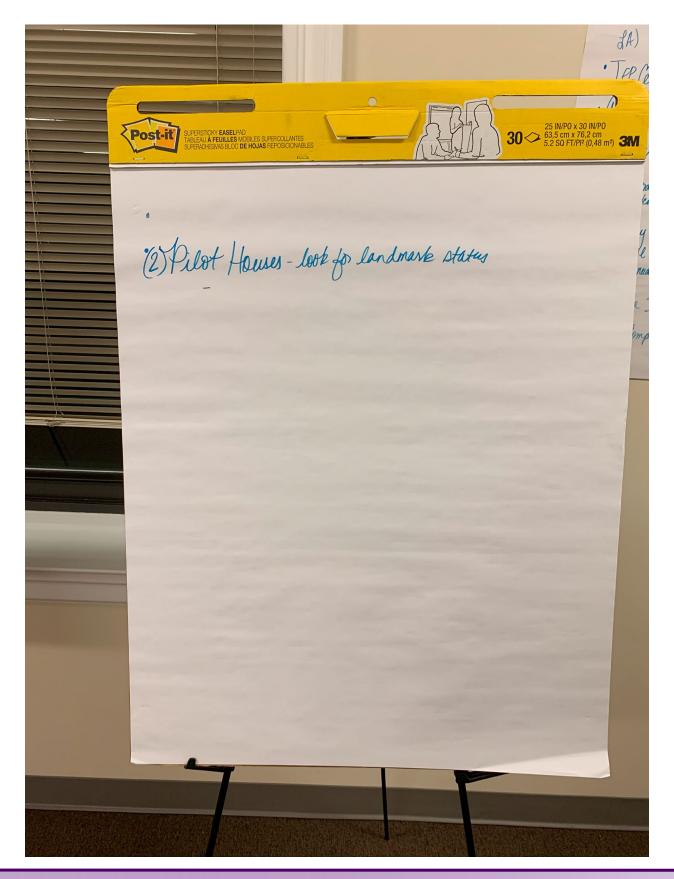




Cultural Resources



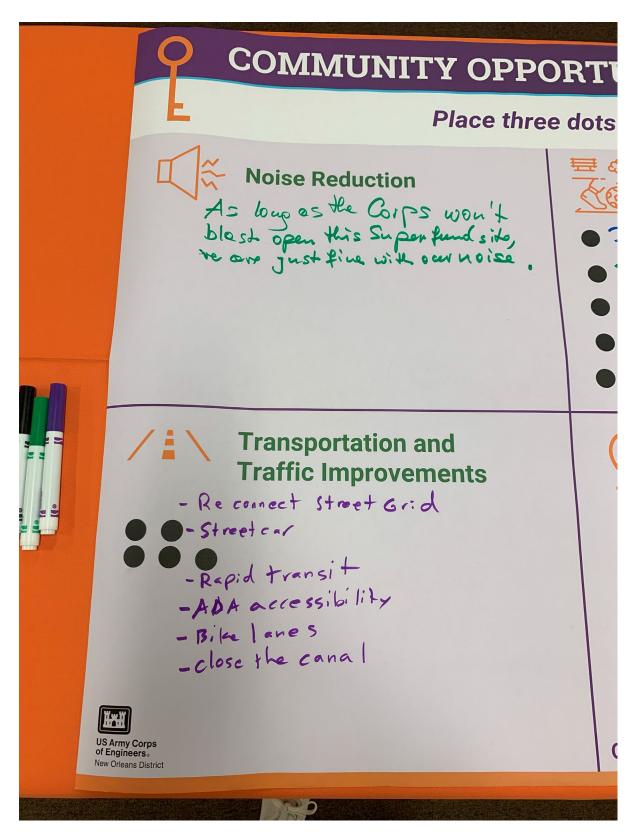








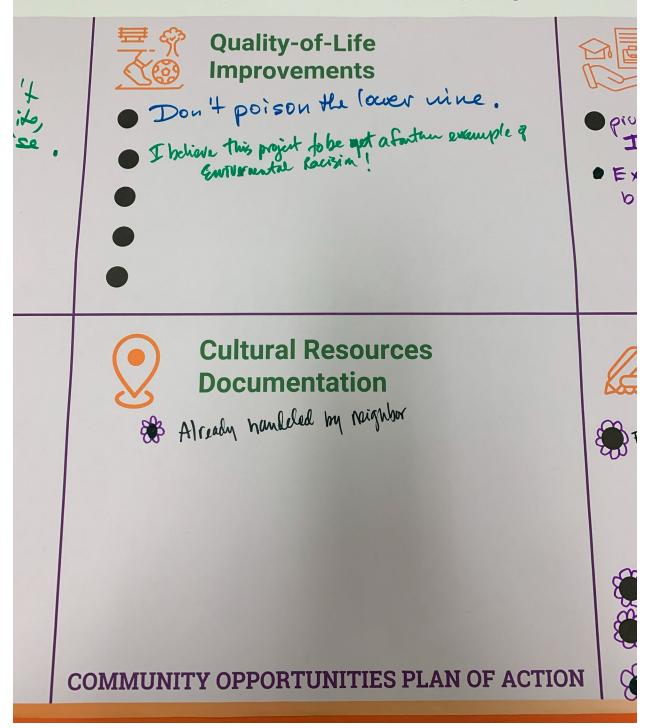
Priorities



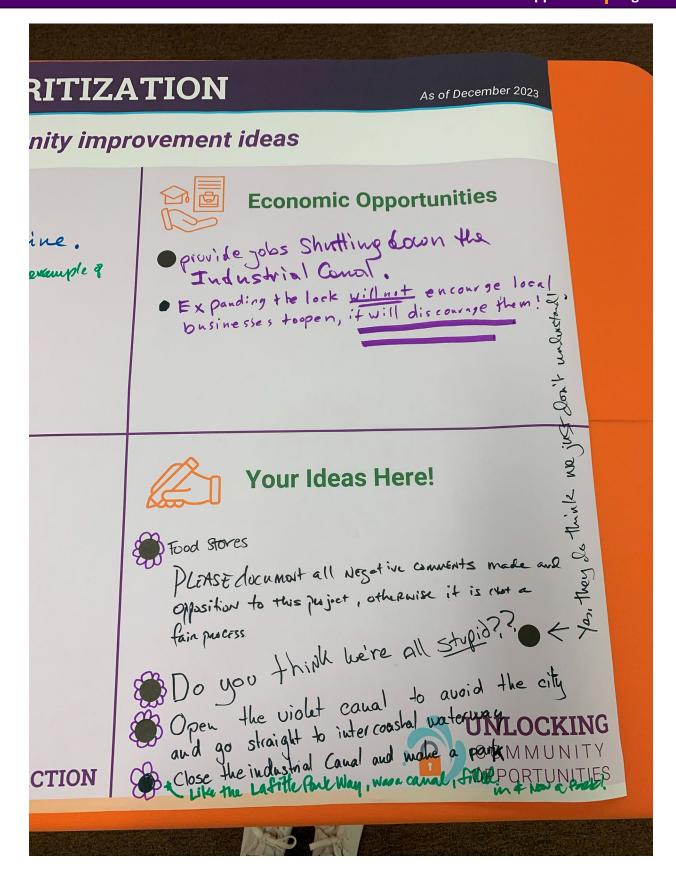


OPPORTUNITY PRIORITIZATION

ce three dots on your top community improvemen

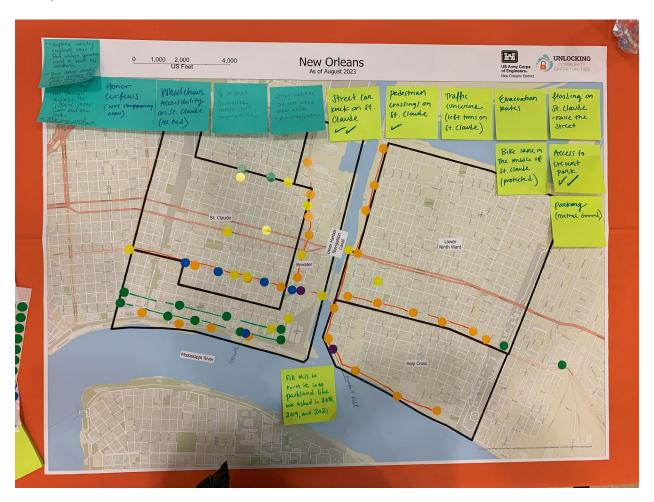




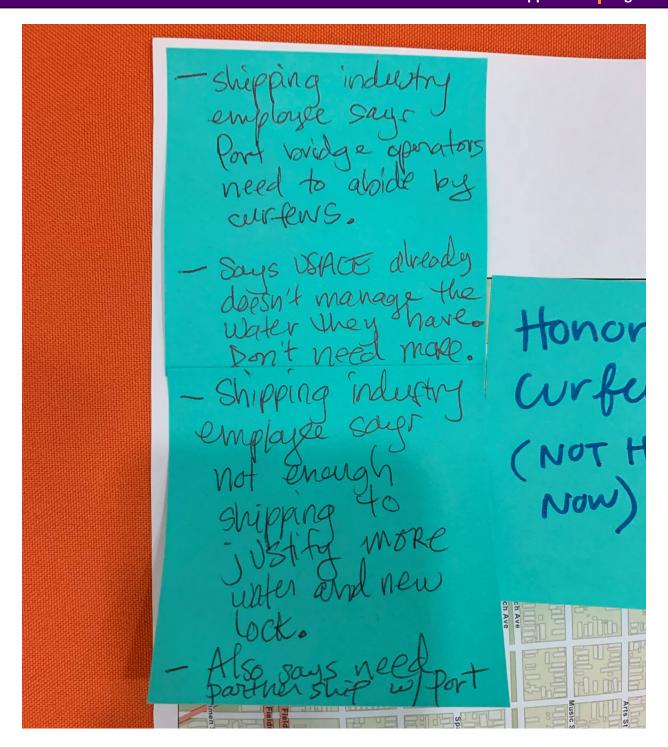


December 14, 2023

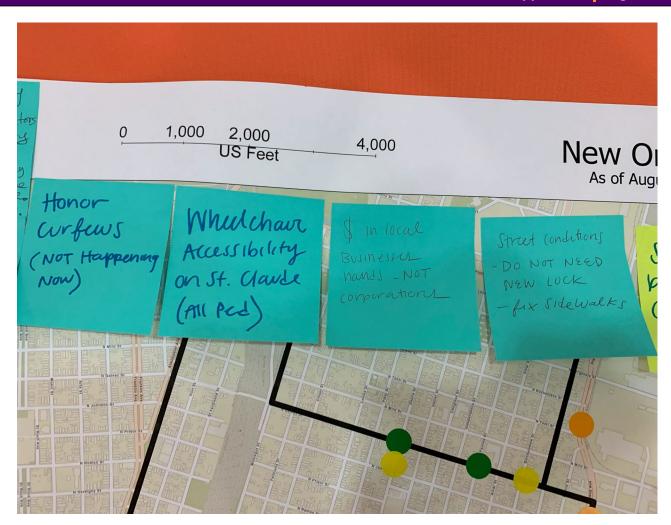
Transportation



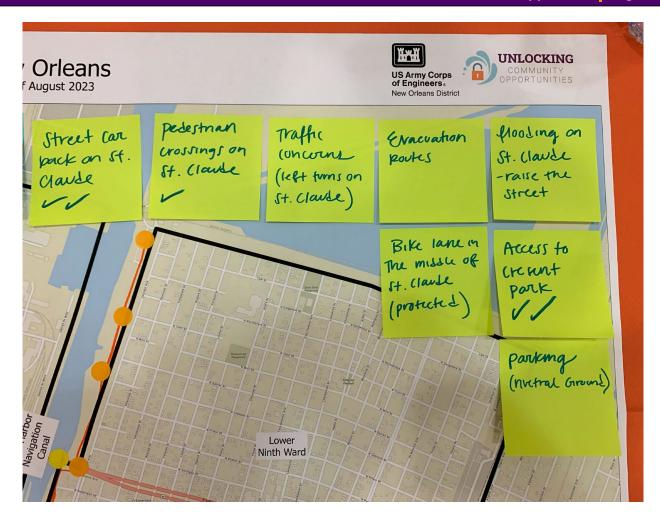






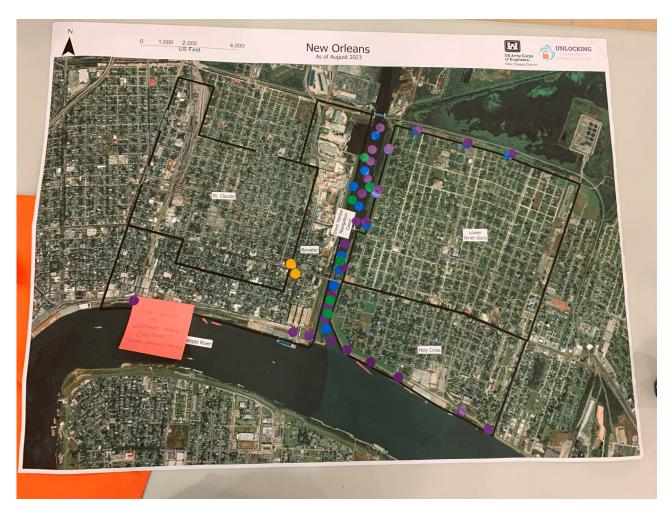




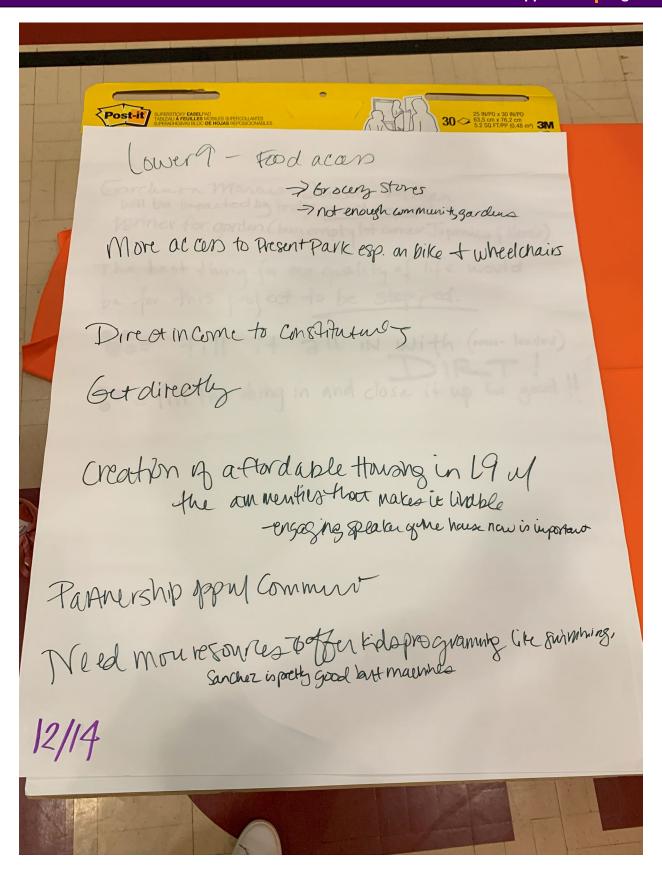




Quality of Life

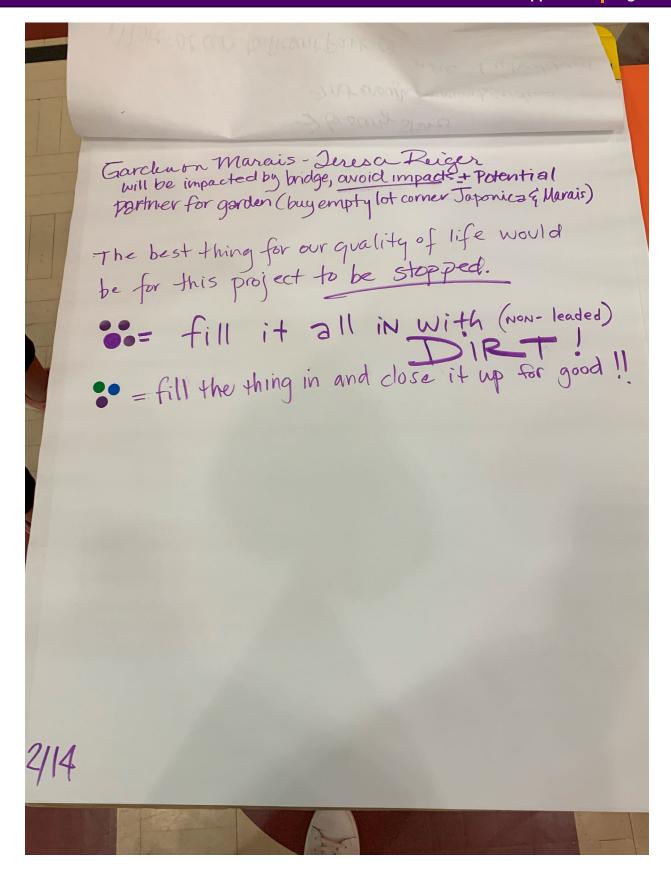




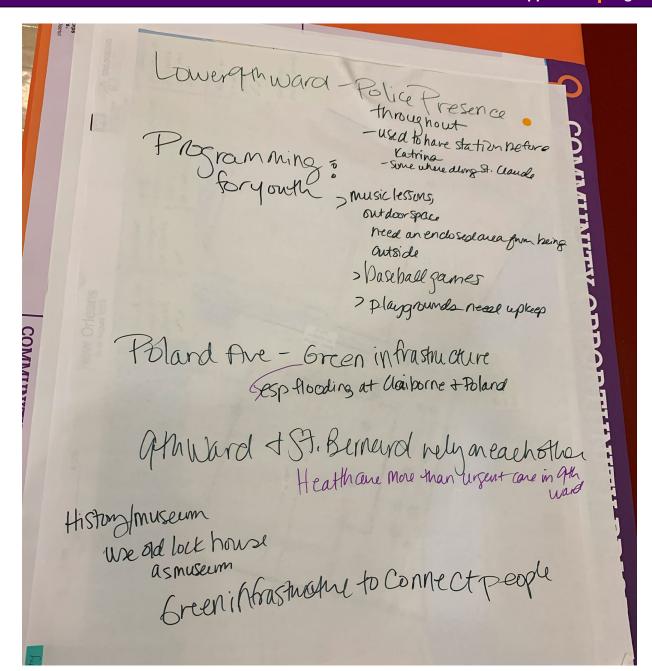






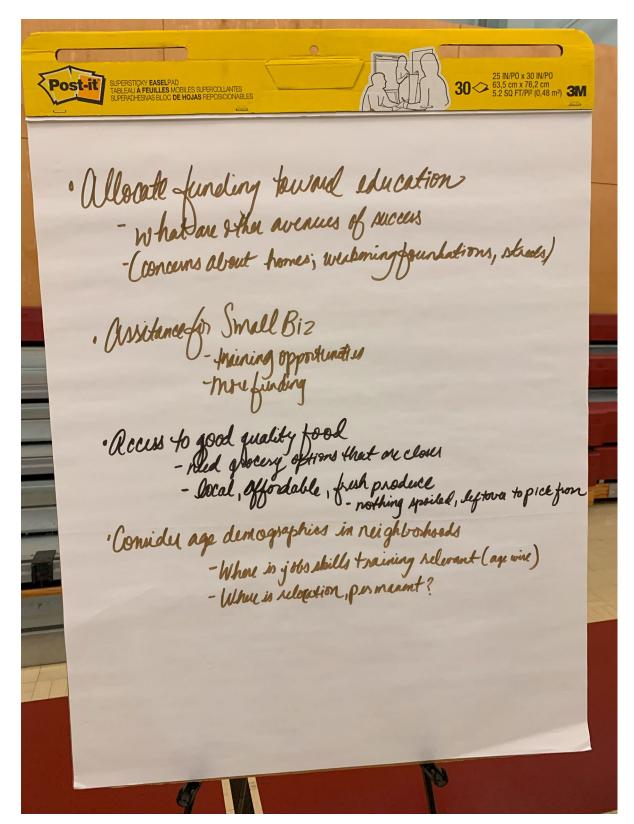






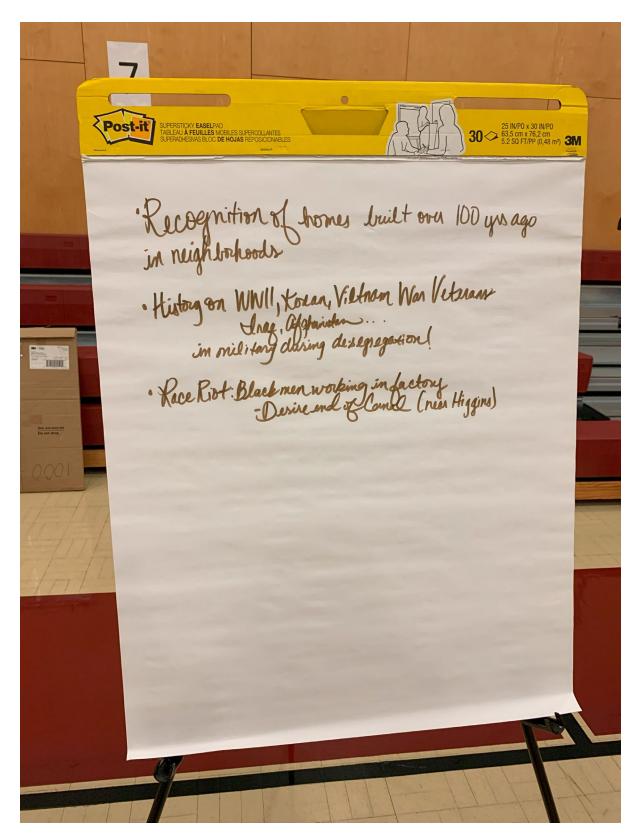


Economic Opportunity



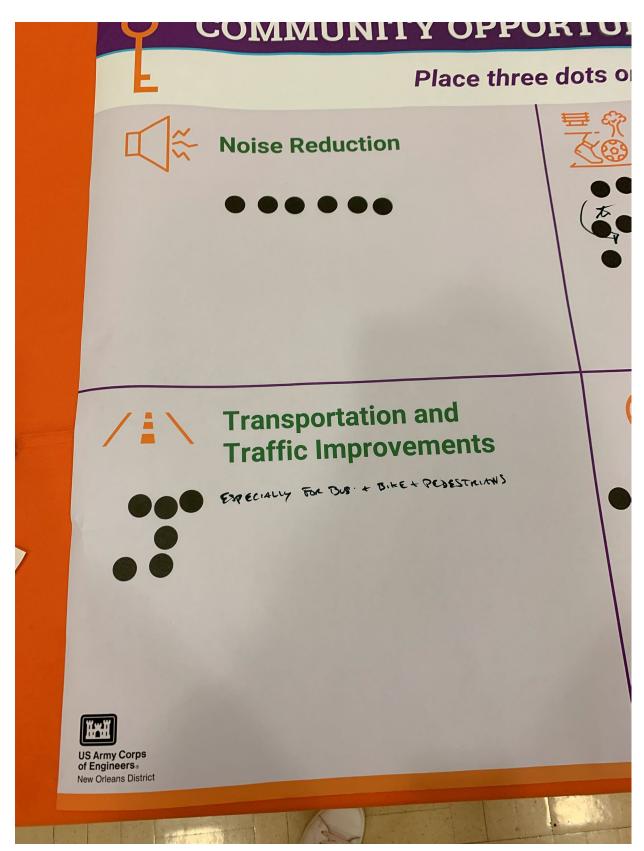


Cultural Resources





Priorities







Y OPPORTUNITY PRIORITIZATION

Place three dots on your top community improvement

