JOINT PUBLIC NOTICE

February 17, 2020

United States Army Corps of Engineers New Orleans District Regulatory Branch 7400 Leake Avenue New Orleans, Louisiana 70118

(504) 862-1288
Project Manager
Zachary Steinkoenig
zachary.j.steinkoenig@usace.army.mil
MVN 2015-01233-CF

State of Louisiana Department of Environmental Quality Water Permits Division Post Office Box 4313 Baton Rouge, Louisiana 70821-4313

(225) 219-3225
Project Manager
Elizabeth Hill
WQC Application Number
WQC #200207-01

Interested parties are hereby notified that a permit application has been received by the New Orleans District of the US Army Corps of Engineers pursuant to: [X] Section 404 of the Clean Water Act (86 Stat. 816; 33 USC 1344).

Application has also been made to the Louisiana Department of Environmental Quality for a Water Quality Certification (WQC) in accordance with statutory authority contained in LRS 30:2074 A(3) and provisions of Section 401 of the Clean Water Act.

PROPOSED EXPANSION OF AN EXISTING RAILYARD in IBERVILLE PARISH

NAME OF APPLICANT: TAMINCO US LLC., c/o CK Associates, 8591 United Plaza Boulevard, Suite 300, Baton Rouge, Louisiana 70809.

LOCATION OF WORK: At 3790 Highway 30, St. Gabriel, Louisiana, Latitude 30.248169° N, Longitude -91.091111° W in Iberville Parish, within the Lake Pontchartrain Basin in hydrologic unit (HUC 08070202), as shown on the attached drawings.

CHARACTER OF WORK: The applicant has requested a Department of the Army authorization to clear, grade, excavate and deposit fill and/or aggregate material in wetlands and other waters of the United States for the construction of additional rail tracks and culverts and drainage connections in the expansion of an existing railway. Approximately 5,836 and 5,697 cubic yards of ballast and sand material, respectively, would be hauled in and deposited to achieve required grade elevation requirements. Additionally 431 cubic yards of native fill would be deposited to achieve required grade elevation requirements.

A preliminary analysis has determined that the proposed project would permanently impact approximately 3.05 acres of emergent wetlands and 0.12 acre of other waters of the United States. It is anticipated that the proposed action would have minimal impact on adjacent wetlands.

The applicant is claiming the proposed project will minimize wetland impacts to the greatest extent practicable by siting the rail spur immediately adjacent to the existing railyard and maximizing non-wetlands areas as depicted on the existing jurisdictional determination. Construction laydown and material staging for the project are to be limited to uplands within the existing facility footprint.

As compensation for unavoidable wetland impacts the applicant proposes to purchase 3.05 acres of in-kind wetland credits from a Corps approved mitigation bank located in the watershed.

The comment period for the Department of Army Permit and the Louisiana Department of Environmental Quality will close in **20 days** from the date of this joint public notice. Written comments, including suggestions for modifications or objections to the proposed work, stating reasons thereof, are being solicited from anyone having interest in this permit and/or this WQC request and must be mailed so as to be received before or by the last day of the comment period. Letters concerning the Corps of Engineers permit application must reference the applicant's name and the Permit Application Number, and be mailed to the Corps of Engineers at the address above, **ATTENTION: REGULATORY BRANCH**. Similar letters concerning the Water Quality Certification must reference the applicant's name and the WQC application number and be mailed to the Louisiana Department of Environmental Quality at the address above. Individuals or parties may request an extension of time in which to comment on the proposed work by writing or e-mailing the Corps of Engineers Project Manager listed above. Any request must be specific and substantively supportive of the requested extension, and received by this office prior to the end of the initial comment period. The Section Chief will review the request and the requestor will be promptly notified of the decision to grant or deny the request. If granted, the time extension will be continuous to the initial comment period and, inclusive of the initial comment period, will not exceed a total of 30 calendar days.

The application for this proposed project is on file with the Louisiana Department of Environmental Quality and may be examined during weekdays between 8:00 a.m. and 4:30 p.m. Copies may be obtained upon payment of costs of reproduction

Corps of Engineers Permit Criteria

The decision whether to issue a permit will be based on an evaluation of the probable impacts, including cumulative impacts of the proposed activity on the public interest. That decision will reflect the national concern for both protection and utilization of important resources. The benefit which reasonably may be expected to accrue from the proposal must be balanced against its reasonably foreseeable detriments. All factors which may be relevant to the proposal will be considered including the cumulative effects thereof; among those are conservation, economics, aesthetics, general environmental concerns, wetlands, historic properties, fish and wildlife values, flood hazards, floodplain values, land use, navigation, shoreline erosion and accretion, recreation, water supply and conservation, water quality, energy needs, safety, food and fiber production, mineral needs, considerations of property ownership and, in general, the needs and welfare of the people.

The U.S. Army Corps of Engineers is soliciting comments from the public, federal, state, and local agencies and officials, Indian Tribes, and other interested parties in order to consider and evaluate the impacts of this proposed activity. Any comments received will be considered by the U.S. Army Corps of Engineers to determine whether to make, modify, condition, or deny a permit for this proposal. To make this decision, comments are used to assess impacts on endangered species, historic properties, water quality, general environmental effects, and other public interest factors listed above. Comments are used in the preparation of an Environmental Assessment and/or an Environmental Impact Statement pursuant to the National Environmental Policy Act. Comments are also used to determine the need for a public hearing and to determine the overall public interest of the proposed activity.

The New Orleans District is unaware of properties listed on the National Register of Historic Places near the proposed work. The possibility exists that the proposed work may damage or destroy presently unknown archeological, scientific, prehistorical, historical sites, or data. Copies of this notice are being sent to the State Archeologist and State Historic Preservation Officer.

Our initial finding is that the proposed work would not affect any species, nor affect any habitat designated as critical to the survival and recovery of such species, listed as endangered by the U.S. Department of Interior. Utilizing Standard Local Operating Procedure for Endangered Species in Louisiana (SLOPES), dated October 22, 2014, between the U.S. Army Corps of Engineers, New Orleans and U.S. Fish and Wildlife Service, Ecological Services Office, the Corps has determined that the proposed activity would have no effect on any listed species.

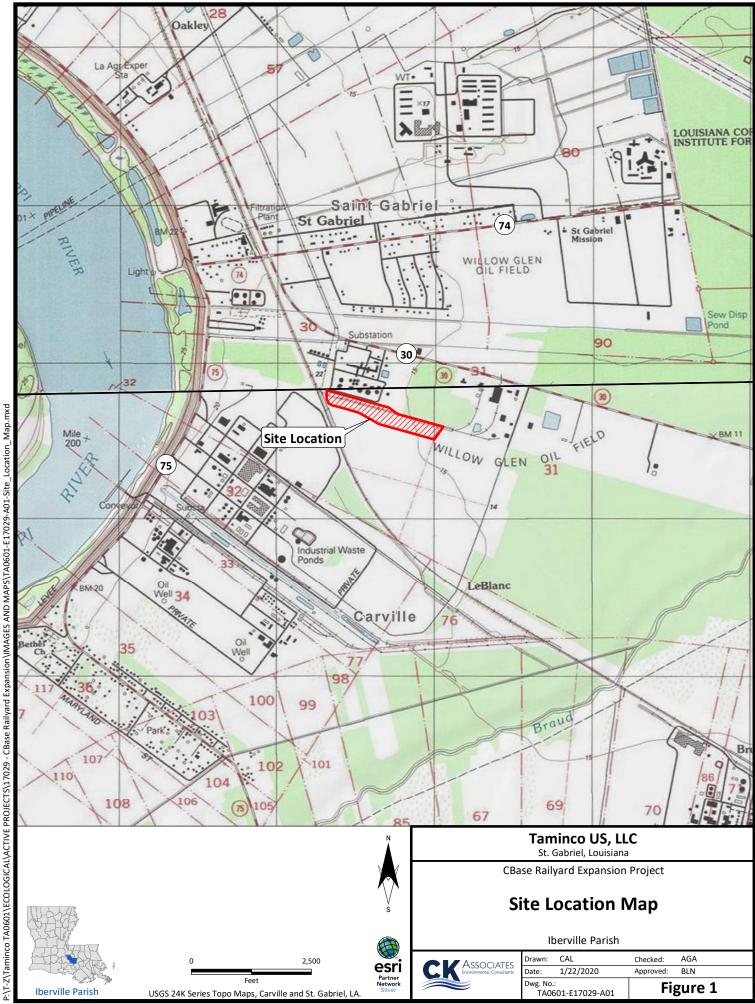
This notice initiates the Essential Fish Habitat (EFH) consultation requirements of the Magnuson-Stevens Fishery Conservation and Management Act. The applicant's proposal would result in the destruction or alteration of up to <u>n/a</u> acres of EFH utilized by various life stages of red drum and penaeid shrimp. Our initial determination is that the proposed action would not have a substantial adverse impact on EFH or federally managed fisheries in the Gulf of Mexico. Our final determination relative to project impacts and the need for mitigation measures is subject to review by and coordination with the National Marine Fisheries Service.

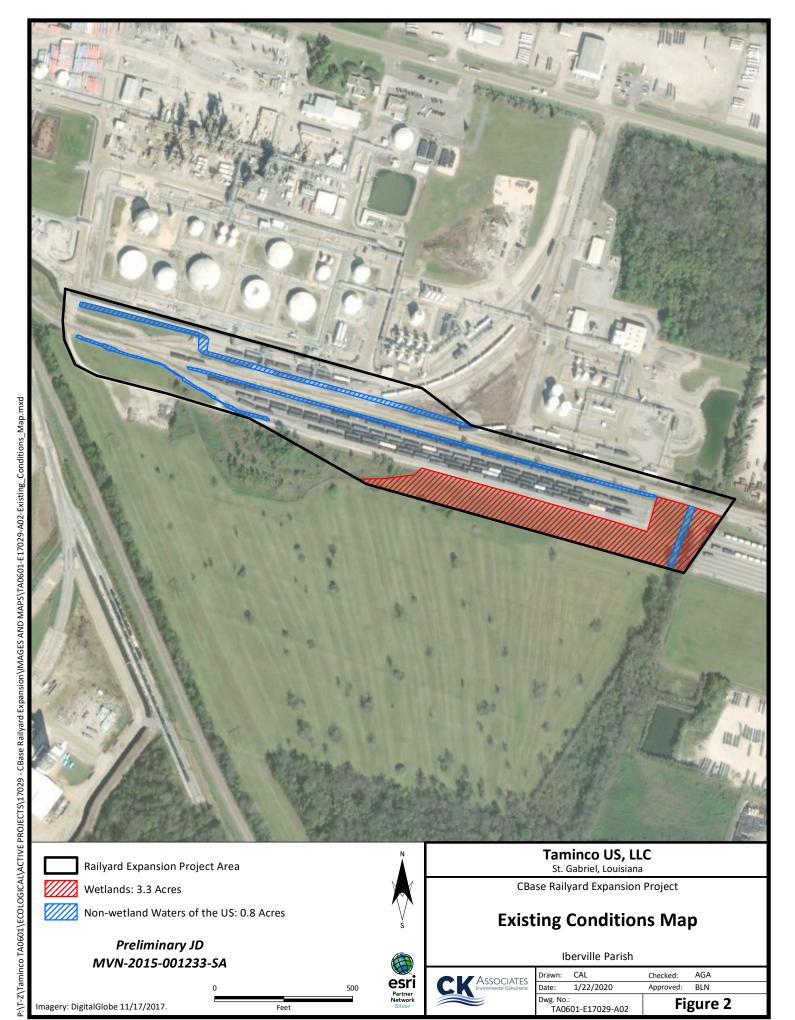
If the proposed work involves deposits of dredged or fill material into navigable waters, the evaluation of the probable impacts will include the application of guidelines established by the Administrator of the Environmental Protection Agency. Also, a certification that the proposed activity will not violate water quality standards will be required from the Department of Environmental Quality, Office of Environmental Services before a permit is issued.

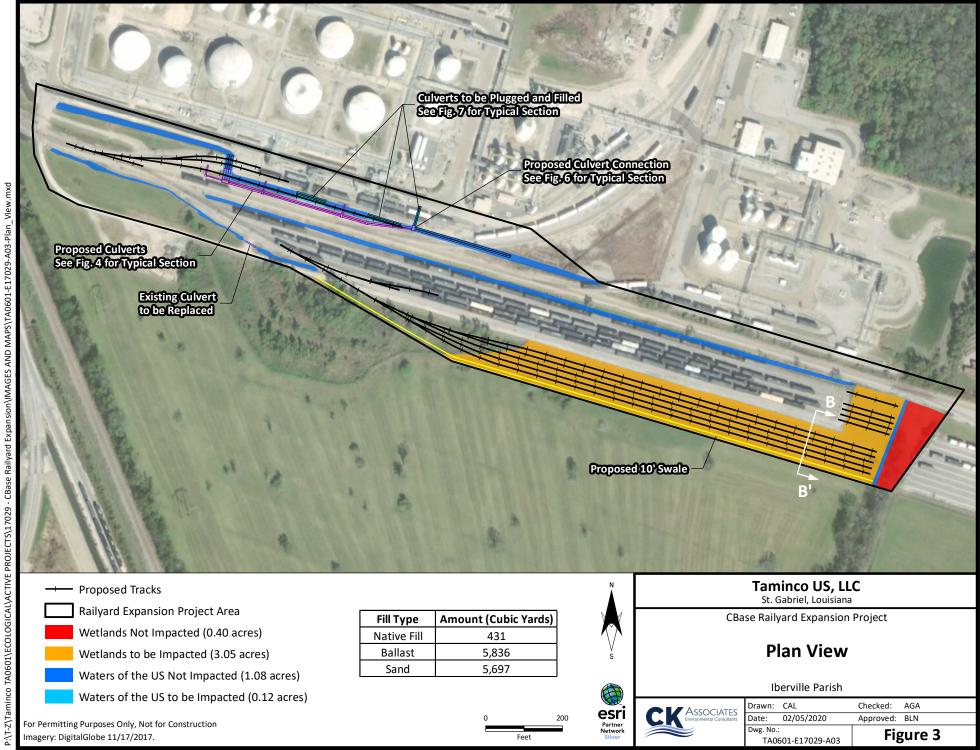
Any person may request, in writing, within the comment period specified in this notice, that a public hearing be held to consider this application. Requests for public hearings shall state, with particularity, the reasons for holding a public hearing. You are requested to communicate the information contained in this notice to any other parties whom you deem likely to have interest in the matter.

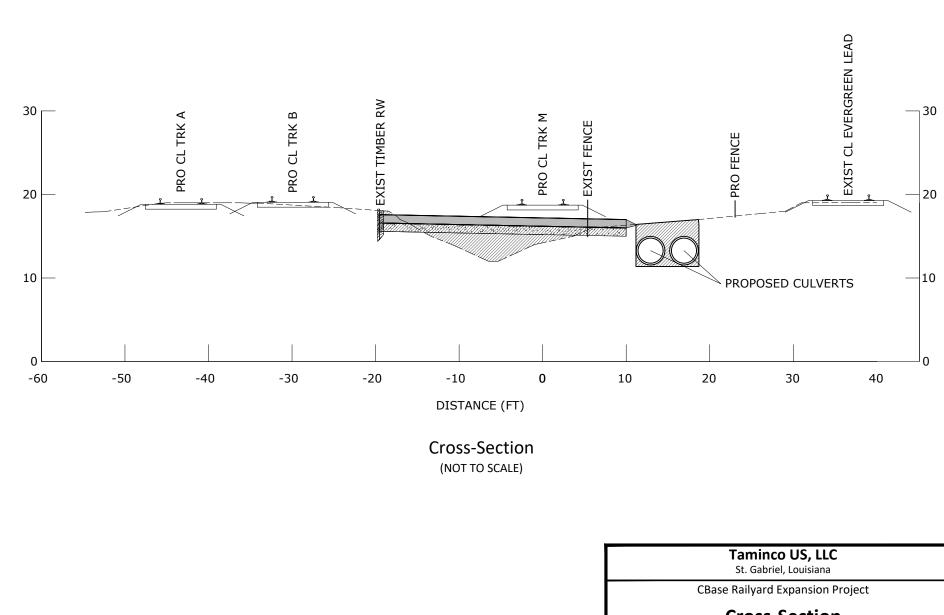
JOHN M. HERMAN Chief, Central Evaluation Section Regulatory Branch

Enclosures









For Permitting Purposes Only, Not for Construction. Drawing from Taminco US, LLC, File: 18035 Date: 09/27/19.

Cross-Section Typical Yard Section with Culverts

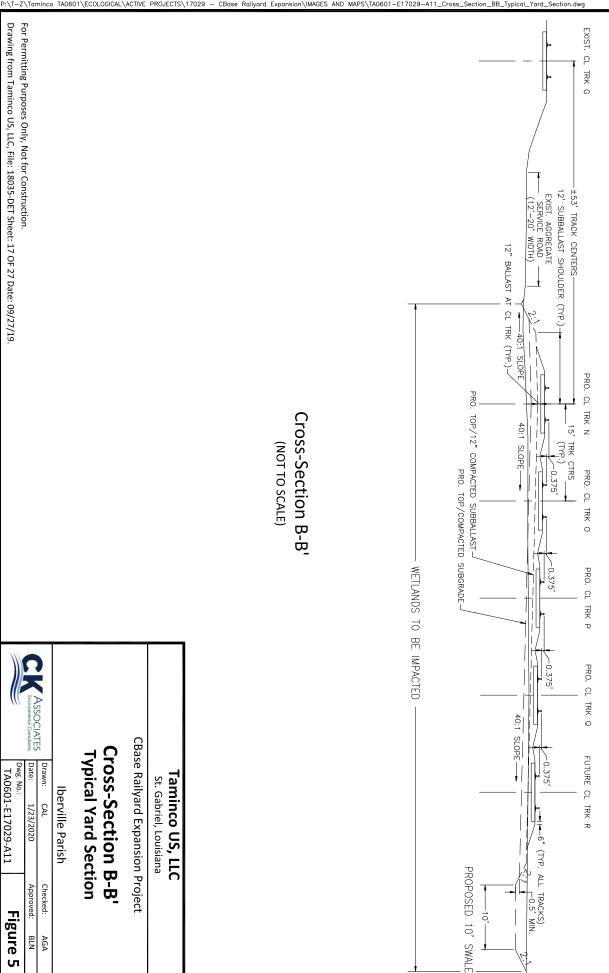
Iberville Parish



Dwg. No.:		Figure 4	
Date:	02/05/2020	Approved:	BLN
Drawn:	CAL	Checked:	AGA

TA0601-E17029-A10

Figure 4



Cross-Section (NOT TO SCALE)

Taminco US, LLC

St. Gabriel, Louisiana

CBase Railyard Expansion Project

Cross-Section Typical Culvert Section

Iberville Parish



Dwg. No.: TA0601-E17029-A12		Figure 6		
Date:	02/05/2020	Approved:	BLN	
Drawn:	CAL	Checked:	AGA	

For Permitting Purposes Only, Not for Construction.

Drawing from Taminco US, LLC, File: 18035-DET Sheet: 22 OF 27 Date: 09/27/19.

For Permitting Purposes Only, Not for Construction. Drawing from Taminco US, LLC, File: 18035 Date: 09/27/19. Taminco US, LLC

EXIST CL EVERGREEN LEAD

−30

20

-10

40

St. Gabriel, Louisiana

CBase Railyard Expansion Project

Cross-Section Typical Culvert to be Plugged and Filled

Iberville Parish



rawn:	CAL	Checked:	AGA
ate:	02/05/2020	Approved:	BLN
wg. No.: TA0601-E17029-A13		Figure 7	